Northern Tier Regional Planning and Development Commission





2019 – 2022 Transportation Improvement Program (TIP)





Bradford

5084

MPMS #:5084

Municipality: Terry (Twp)

Title:SR2010ovTbSugarRun

Route:2010

Section:016

A/Q Status:

Improvement Type: Bridge Rehabilitation

Exempt Code:

Est. Let Date: 09/01/2019

Actual Let Date:

Geographic Limits: SR 2010 (Wyalusing New Albany Road) over Tributary to Sugar Run, Terry Township,

Narrative: Bridge rehabilitation on State Route 2010 (Wyalusing New Albany Road) over Tributary to Sugar Run in Terry

Township, Bradford County.

			TIP Progra	am Years (\$000)						
Phase	Fund	2019	2020	2021	2022	2nd 4 Years	3rd 4 Years			
FD	185	\$ 80	\$ 0	\$0	\$0	\$0	\$ 0			
UTL	185	\$ 0	\$ 25	\$ 0	\$ 0	\$0	\$ 0			
ROW	185	\$ 20	\$0	\$ 0	\$ 0	\$0	\$ 0			
CON	STP	\$ 0	\$ 393	\$ 0	\$ 0	\$0	\$ 0			
CON	185	\$ 443	\$ 816	\$ 0	\$ 0	\$0	\$ 0			
		\$ 543	\$ 1,234	\$ 0	\$ 0	\$0	\$ 0			
	Total FY 2019-2022 Cost \$ 1,777									

5135

MPMS #:5135

Municipality: Canton (Boro)

Title:SR 3016 over Mill Creek

Route:3016

Section:008

A/Q Status:

Improvement Type: Bridge Replacement

Exempt Code:

Est. Let Date: 01/16/2020

Actual Let Date:

Geographic Limits: State Route 3016 (Lower Mountain Road) over Mill Creek, Canton Borough

Narrative: Bridge replacement on State Route 3016 (Lower Mountain Road) over Mill Creek in Canton Borough, Bradford County.

	TIP Program Years (\$000)										
Phase	Fund	2019	2020	2021	2022	2nd 4 Years	3rd 4 Years				
FD	185	\$ 40	\$0	\$ 0	\$0	\$ 0	\$ 0				
UTL	185	\$0	\$ 25	\$0	\$ 0	\$0	\$ 0				
ROW	185	\$ 20	\$0	\$0	\$ 0	\$0	\$ 0				
CON	185	\$0	\$ 200	\$ 300	\$ 0	\$0	\$ 0				
		\$ 60	\$ 225	\$ 300	\$ 0	\$0	\$ 0				
	Total FY 2019-2022 Cost \$ 585										

Bradford

5138

MPMS #:5138 Municipality:Ridgebury (Twp)

Title:SR 4027 over Buck Creek Route:4027 Section:007 A/Q Status:

Improvement Type:Bridge Replacement Exempt Code:
Est. Let Date:09/07/2023 Actual Let Date:

Geographic Limits: SR 4027 (Bucks Creek Road) over Buck Creek, Ridgebury Township, Bradford County

Narrative: Bridge Replacement on SR 4027 (Bucks Creek Road) over Buck Creek in Ridgebury Township, Bradford County

	TIP Program Years (\$000)									
Phase	Fund	2019	2020	2021	2022	2nd 4 Years	3rd 4 Years			
PE	185	\$ 0	\$ 0	\$ 80	\$0	\$0	\$ 0			
FD	185	\$ 0	\$ 0	\$ 0	\$ 0	\$ 20	\$ 0			
UTL	185	\$ 0	\$ 0	\$ 0	\$ 0	\$ 20	\$ 0			
ROW	185	\$ 0	\$ 0	\$0	\$ 0	\$ 20	\$ 0			
CON	185	\$ 0	\$ 0	\$0	\$ 0	\$ 900	\$ 0			
		\$ 0	\$ 0	\$ 80	\$ 0	\$ 960	\$ 0			
	Total FY 2019-2022 Cost \$ 80									

5241

MPMS #:5241 Municipality:Windham (Twp)

Title:SR 1049 over Cold Brook Route:1049 Section:022 A/Q Status:

Improvement Type: Bridge Replacement Exempt Code:
Est. Let Date: 09/01/2019 Actual Let Date:

Geographic Limits: State Route 1049 (Leraysville Road) over Cold Brook, Windham Township

Narrative: Bridge replacement on SR 1049 (Leraysville Road) over Cold Brook in Windham Township, Bradford County.

	TIP Program Years (\$000)										
Phase	Fund	2019	2020	2021	2022	2nd 4 Years	3rd 4 Years				
FD	185	\$ 40	\$ 0	\$ 0	\$ 0	\$ 0	\$ 0				
UTL	185	\$ 0	\$ 20	\$0	\$ 0	\$0	\$ 0				
ROW	185	\$ 20	\$0	\$0	\$ 0	\$0	\$ 0				
CON	185	\$ 75	\$ 75	\$0	\$ 0	\$0	\$ 0				
		\$ 135	\$ 95	\$ 0	\$ 0	\$0	\$ 0				
	Total FY 2019-2022 Cost \$ 230										

Bradford

5243

MPMS #:5243 Municipality: Asylum (Twp)

Title:SR 2018 ov Tb Susq River Route:2018 Section:013 A/Q Status:

Improvement Type:Bridge Replacement Exempt Code:
Est. Let Date:02/13/2020 Actual Let Date:

Geographic Limits: State Route 2018 (Boat Club Road) over Tributary to the Susquehanna River, Asylum Township

Narrative: Bridge replacement on SR 2018 (Boat Club Road) over Tributary to the Susquehanna River in Asylum Township,

Bradford County.

	TIP Program Years (\$000)										
Phase	Fund	2019	2020	2021	2022	2nd 4 Years	3rd 4 Years				
UTL	185	\$ 25	\$0	\$ 0	\$ 0	\$ 0	\$ 0				
CON	STP	\$ 823	\$ 370	\$ 0	\$ 0	\$ 0	\$ 0				
		\$ 848	\$ 370	\$ 0	\$ 0	\$ 0	\$ 0				
	Total FY 2019-2022 Cost \$ 1,218										

5319

MPMS #:5319 Municipality: Athens (Twp)

Title:SR199 to NY State Line Route:220 Section:071 A/Q Status:

NB

Improvement Type: Resurface Exempt Code:
Est. Let Date: 01/11/2024 Actual Let Date:

Geographic Limits: From State Route 199 to New York State Line, Athens Township, Athens and South Waverly Boroughs

Narrative: Resurface State Route 220 Northbound from State Route 199 to New York State Line in Athens Township Athens and

South Waverly Boroughs, Bradford County

	TIP Program Years (\$000)										
Phase	Fund	2019	2020	2021	2022	2nd 4 Years	3rd 4 Years				
FD	581	\$0	\$ 0	\$ 0	\$ 20	\$ 0	\$ 0				
CON	NHPP	\$0	\$0	\$0	\$ 0	\$ 3,500	\$ 0				
		\$0	\$ 0	\$0	\$ 20	\$ 3,500	\$ 0				
Total FY 2019-2022 Cost \$ 20											

A/Q Status:

Bradford

57557

MPMS #:57557

Municipality:Burlington (Twp)

Title:T-553 ov Wallace Run

Route:

Improvement Type: Bridge Replacement

Exempt Code:

Est. Let Date: 01/20/2022

Actual Let Date:

Geographic Limits: T-553 over Wallace Run, Burlington Township

Narrative: Bridge replacement on T-553 over Wallace Run in Burlington Township, Bradford County.

					-		•
			TIP Progra	am Years (\$000)			
Phase	Fund	2019	2020	2021	2022	2nd 4 Years	3rd 4 Years
FD	BOF	\$ 0	\$ 80	\$ 0	\$ 0	\$ 0	\$ 0
FD	183	\$ 0	\$ 15	\$ 0	\$ 0	\$ 0	\$ 0
FD	LOC	\$ 0	\$ 5	\$0	\$ 0	\$0	\$ 0
ROW	BOF	\$0	\$ 16	\$ 0	\$ 0	\$ 0	\$ 0
ROW	183	\$ 0	\$ 1	\$0	\$ 0	\$0	\$ 0
ROW	LOC	\$0	\$3	\$0	\$ 0	\$ 0	\$ 0
CON	BOF	\$ 0	\$0	\$0	\$ 320	\$0	\$ 0
CON	183	\$ 0	\$0	\$0	\$ 60	\$0	\$ 0
CON	LOC	\$ 0	\$0	\$0	\$ 20	\$0	\$ 0
		\$0	\$ 120	\$ 0	\$ 400	\$ 0	\$ 0
		Total FY 2019-	2022 Cost \$	520			

68004

MPMS #:68004

Municipality: Franklin (Twp)

Title:SR 3013 ov Tb Towanda

Route:3013

Section:001

Section:LBR

A/Q Status:

Improvement Type: Bridge Replacement

Ck

Est. Let Date: 01/16/2020

Exempt Code:

Actual Let Date:

Geographic Limits: SR 3013 (Grange Rd) over Tributary of Towanda Creek,, Franklin Twp., 08 3013 0020 0000, 0.5 mi N of Franklindale

Narrative: Bridge Replacement on SR 3013 (Grange Rd) over Tributary of Towarda Creek in Franklin Township, Bradford County.

TIP Program Years (\$000)										
Phase	Fund	2019	2020	2021	2022	2nd 4 Years	3rd 4 Years			
FD	185	\$ 20	\$0	\$0	\$ 0	\$0	\$ 0			
UTL	185	\$0	\$ 20	\$0	\$ 0	\$0	\$ 0			
ROW	185	\$ 20	\$0	\$0	\$ 0	\$0	\$ 0			
CON	185	\$0	\$ 50	\$ 100	\$ 0	\$ 0	\$ 0			
		\$ 40	\$ 70	\$ 100	\$ 0	\$0	\$ 0			
Total FY 2019-2022 Cost \$ 210										

Bradford

76157

MPMS #:76157

Municipality: Athens (Twp)

Title:SR4022 ov Chemung

Route:4022

Section:017

A/Q Status:

Improvement Type:Bridge Rehabilitation

River

Exempt Code:

Est. Let Date: 09/05/2024

Actual Let Date:

Geographic Limits: State Route 4022 (Wilawana Road) over Chemung River, Athens Township, 0.3 mi. west of SR 220

Narrative: Bridge rehabilitation on State Route 4022 (Wilawana Road) over Chemung River in Athens Township, Bradford County

U			` `			0	
			TIP Progra	am Years (\$000)			
Phase	Fund	2019	2020	2021	2022	2nd 4 Years	3rd 4 Years
PE	185	\$0	\$0	\$ 0	\$ 100	\$ 0	\$ 0
FD	185	\$0	\$0	\$0	\$ 0	\$ 50	\$ 0
UTL	185	\$0	\$0	\$0	\$ 0	\$ 20	\$ 0
ROW	185	\$0	\$0	\$0	\$ 0	\$ 20	\$ 0
CON	NHPP	\$0	\$ 0	\$ 0	\$ 0	\$ 934	\$ 1,000
CON	STP	\$0	\$ 0	\$ 0	\$ 0	\$ 1,635	\$ 0
CON	185	\$0	\$ 0	\$ 0	\$ 0	\$ 1,892	\$ 0
		\$0	\$ 0	\$ 0	\$ 100	\$ 4,551	\$ 1,000
		Total FY 2019-	2022 Cost \$	100			

78773

MPMS #:78773

Municipality:Rome (Twp)

Title:SR 1055 Over Parks

Route:1055

Section:014

A/Q Status:

Creek

Improvement Type:Bridge Deck

Rehabilitation

Exempt Code:

Est. Let Date: 01/04/2024

Actual Let Date:

Geographic Limits: SR 1055 (Battle Creek Road) over Parks Creek, Rome Township, Bradford County,

Narrative: Bridge rehabilitation on S.R. 1055 (Battle Creek Road) over Parks Creek in Rome Township, Bradford County

	TIP Program Years (\$000)									
Phase	Fund	2019	2020	2021	2022	2nd 4 Years	3rd 4 Years			
PE	185	\$0	\$0	\$0	\$ 10	\$ 0	\$ 0			
FD	185	\$0	\$0	\$0	\$ 0	\$ 5	\$ 0			
CON	185	\$0	\$0	\$0	\$ 0	\$ 60	\$ 0			
		\$0	\$0	\$0	\$ 10	\$ 65	\$ 0			
Total FY 2019-2022 Cost \$ 10										

Bradford

78794

MPMS #:78794

Municipality:Burlington (Twp)

Title:SR3009ovSugarCreek

Route:3009

Section:019

A/Q Status:

 ${\bf Improvement\ Type:} Bridge\ Rehabilitation$

Exempt Code:

Est. Let Date: 10/01/2022

Actual Let Date:

Geographic Limits: SR 3009 (Main St) over Sugar Creek, Burlington Township, Bradford County, BMS - 08 3009 0190 1378

Narrative: Bridge rehabilitation on S.R. 3009 (Main Street) over Sugar Creek in Burlington Township, Bradford County

	TIP Program Years (\$000)										
Phase	Fund	2019	2020	2021	2022	2nd 4 Years	3rd 4 Years				
PE	185	\$0	\$ 10	\$0	\$ 0	\$0	\$ 0				
FD	185	\$0	\$ 0	\$ 5	\$ 0	\$ 0	\$ 0				
CON	185	\$0	\$ 0	\$0	\$ 60	\$ 0	\$ 0				
		\$0	\$ 10	\$ 5	\$ 60	\$0	\$ 0				
Total FY 2019-2022 Cost \$ 75											

79243

MPMS #:79243

Municipality: Windham (Twp)

Title:SR187ovTribWappasening

Route: 187

Exempt Code:

Section:068

A/Q Status:

Cr

Improvement Type:Bridge Replacement

Est. Let Date: 09/01/2020 Actual Let Date:

Geographic Limits: PA 187 over Tributary to Wappasening Creek, Windham Twp, Bradford County

Narrative: Bridge replacement on PA 187 over Tributary to Wappasening Creek in Windham Twp, Bradford County.

	TIP Program Years (\$000)										
Phase	Fund	2019	2020	2021	2022	2nd 4 Years	3rd 4 Years				
CON	NHPP	\$0	\$ 0	\$ 817	\$ 0	\$ 0	\$ 0				
CON	STP	\$0	\$ 0	\$ 765	\$ 0	\$ 0	\$ 0				
		\$0	\$ 0	\$ 1,582	\$ 0	\$ 0	\$ 0				
	Total FY 2019-2022 Cost \$ 1,582										

A/Q Status:

A/Q Status:

Section: M36

Section:LBR

Bradford

87973

MPMS #:87973

Municipality:Troy(Twp)

Title:Sugar Creek to Gulf Rd Route:6

Improvement Type: Resurface **Exempt Code:**

Est. Let Date:03/28/2019 **Actual Let Date:**

Geographic Limits:SR 6, seg 0180/0083 to 0230/0425

Narrative: Resurfacing on SR 6 from Sugar Creek to Gulf Road in Troy Twp., Bradford County.

	U						
			TIP Progra	am Years (\$000)			
Phase	Fund	2019	2020	2021	2022	2nd 4 Years	3rd 4 Years
CON	NHPP	\$ 2,659	\$ 1,750	\$ 679	\$ 0	\$ 0	\$ 0
CON	STP	\$ 178	\$0	\$0	\$ 0	\$ 0	\$ 0
CON	581	\$ 713	\$0	\$0	\$ 0	\$ 0	\$ 0
		\$ 3,550	\$ 1,750	\$ 679	\$ 0	\$ 0	\$ 0
		Total FY 2019	-2022 Cost \$	5,979			

88852

MPMS #:88852

Municipality: Athens (Twp)

Title:T-105 over Cayuta Creek

Route:

Improvement Type: Bridge Replacement

Exempt Code:

Est. Let Date: 08/09/2019 **Actual Let Date:**

Geographic Limits: T-105 (Thomas Avenue) over Cayuta Creek,, Athens Township, BMS# 49 7204 0937 0000

Narrative: Bridge Replacement on Township Road #105 (Thomas Avenue) over Cayuta Creek in Athens Township, Bradford

County.

			TIP Progra	am Years (\$000)						
Phase	Fund	2019	2020	2021	2022	2nd 4 Years	3rd 4 Years			
CON	BOF	\$ 1,112	\$ 413	\$ 520	\$ 0	\$ 0	\$ 0			
CON	183	\$ 208	\$ 77	\$ 98	\$ 0	\$ 0	\$ 0			
CON	LOC	\$ 69	\$ 26	\$ 33	\$ 0	\$ 0	\$ 0			
		\$ 1,389	\$ 516	\$ 651	\$ 0	\$ 0	\$ 0			
	Total FY 2019-2022 Cost \$ 2,556									

Bradford

88915

MPMS #:88915

Municipality: Canton (Boro)

Title:SR 14 over Tannery Creek

Route:14

Section:077

A/Q Status:

Improvement Type:Bridge Improvement

Exempt Code:

Est. Let Date: 09/01/2020

Actual Let Date:

Geographic Limits: SR 14 (Sullivan St) over Tannery Creek,, Canton (Boro)

Narrative: Bridge improvement on SR 14 (Sullivan St) over Tannery Creek in Canton Boro., Bradford County.

			TIP Progra	am Years (\$000)			
Phase	Fund	2019	2020	2021	2022	2nd 4 Years	3rd 4 Years
FD	185	\$ 0	\$ 25	\$ 0	\$0	\$0	\$ 0
UTL	185	\$0	\$0	\$ 20	\$ 0	\$0	\$ 0
ROW	185	\$0	\$ 30	\$ 0	\$ 0	\$0	\$ 0
CON	STP	\$0	\$ 0	\$ 1,013	\$ 0	\$0	\$ 0
		\$0	\$ 55	\$ 1,033	\$ 0	\$0	\$ 0
		Total FY 2019	-2022 Cost \$	1,088			

89728

MPMS #:89728

Municipality:Troy(Twp)

Title:SR 514 ov Tb Sugar

Route:514

Section:004

A/Q Status:

Creek

Improvement Type:Bridge Improvement

Est. Let Date: 09/01/2021

Exempt Code: Actual Let Date:

Geographic Limits: SR 514 over a Tributary to Sugar Creek, Troy (Twp), , , BMS# 08 0514 0010 0301

Narrative: Bridge improvement on SR 514 over a Tributary to Sugar Creek in Troy Twp., Bradford County.

			TIP Progr	am Years (\$000)			
Phase	Fund	2019	2020	2021	2022	2nd 4 Years	3rd 4 Years
PE	185	\$ 30	\$0	\$ 0	\$0	\$ 0	\$ 0
FD	185	\$ 0	\$0	\$ 20	\$ 0	\$ 0	\$ 0
UTL	185	\$0	\$0	\$0	\$ 20	\$0	\$ 0
ROW	185	\$0	\$0	\$ 20	\$ 0	\$0	\$ 0
CON	STP	\$ 0	\$0	\$0	\$ 350	\$ 350	\$ 0
		\$ 30	\$0	\$ 40	\$ 370	\$ 350	\$ 0
		Total FY 2019	-2022 Cost \$	440			

Bradford

89750

MPMS #:89750

Municipality:Pike (Twp)

Title:SR 1011 ov Ross Creek

Route: 1011

Section:017

A/Q Status:

 ${\bf Improvement\ Type:} Bridge\ Improvement$

Exempt Code:

Est. Let Date: 09/01/2022

Actual Let Date:

Geographic Limits:SR 1011 (Ford St) over Ross Creek, Pike (Twp), BMS# 08 1011 0090 1774

Narrative: Bridge replacement on SR 1011 (Ford Street) over Ross Creek in Pike Township, Bradford County.

			TIP Progra	am Years (\$000)			
Phase	Fund	2019	2020	2021	2022	2nd 4 Years	3rd 4 Years
PE	185	\$ 0	\$ 25	\$ 25	\$0	\$ 0	\$ 0
FD	185	\$0	\$0	\$0	\$ 10	\$0	\$ 0
UTL	185	\$0	\$0	\$0	\$ 0	\$ 20	\$ 0
ROW	185	\$0	\$ 0	\$ 0	\$ 10	\$ 10	\$ 0
CON	185	\$0	\$ 0	\$ 0	\$ 0	\$ 150	\$ 0
		\$0	\$ 25	\$ 25	\$ 20	\$ 180	\$ 0
		Total FY 2019	-2022 Cost \$	70			

89905

MPMS #:89905

Municipality:Rome (Twp)

Title:SR1046 ov Tb Bullards

Route:1046

Section:001

A/Q Status:

Crk

Improvement Type: Bridge Replacement

Exempt Code:

Est. Let Date: 10/19/2017

Actual Let Date: 10/19/2017

Geographic Limits: SR 1046 (Bumpville Rd) over Tributary to Bullards Creek, Rome (Twp), BMS# 08 1046 0040 0730

Narrative: Bridge replacement on State Route 1046 (Bumpville Road) over a Tributary to Bullards Creek in Rome Township,

Bradford County.

	TIP Program Years (\$000)									
Phase	Fund	2019	2020	2021	2022	2nd 4 Years	3rd 4 Years			
CON	185	\$ 80	\$0	\$0	\$ 0	\$ 0	\$ 0			
		\$ 80	\$ 0	\$ 0	\$ 0	\$ 0	\$ 0			
	Total FY 2019-2022 Cost \$ 80									

Bradford

89906

MPMS #:89906

Municipality:Troy (Twp)

Title:SR 4015 ov Tb Sugar

Creek

Route:4015

Section:005

A/Q Status:

Improvement Type: Bridge Replacement

Exempt Code:

Est. Let Date: 09/01/2021

Actual Let Date:

Geographic Limits: SR 4015 (Wetona Rd) over Tributary to Sugar Creek, Troy (Twp), BMS# 08 4015 0040 0478

Narrative: Bridge replacement on State Route 4015 (Wetona Rd) over a Tributary to Sugar Creek in Troy Township, Bradford

County.

			TIP Progr	am Years (\$000)			
Phase	Fund	2019	2020	2021	2022	2nd 4 Years	3rd 4 Years
PE	185	\$ 40	\$ 0	\$ 0	\$ 0	\$0	\$0
FD	185	\$0	\$0	\$ 10	\$ 0	\$0	\$0
UTL	185	\$0	\$0	\$0	\$ 20	\$0	\$0
ROW	185	\$0	\$0	\$ 20	\$ 0	\$0	\$0
CON	185	\$0	\$0	\$0	\$ 75	\$ 75	\$0
		\$ 40	\$0	\$ 30	\$ 95	\$ 75	\$0
		Total FY 2019	-2022 Cost \$	165			

89907

MPMS #:89907

Municipality: Athens (Twp)

Title:SR 4020 ov Tb Tutelow

Route:4020

Section:009

A/Q Status:

Crk

Improvement Type: Bridge Replacement

Est. Let Date: 09/01/2021

Exempt Code:

Actual Let Date:

Geographic Limits: SR 4020 (Mile Lane Rd) over Tributary to Tutelow Creek,, Athens (Twp),, , BMS# 08 4020 0100 2694

Narrative: Bridge replacement on State Route 4020 (Mile Lane Rd) over a Tributary to Tutelow Creek in Athens Township,

Bradford County.

			TIP Progra	am Years (\$000)			
Phase	Fund	2019	2020	2021	2022	2nd 4 Years	3rd 4 Years
PE	185	\$ 20	\$0	\$ 0	\$ 0	\$ 0	\$ 0
FD	185	\$ 0	\$0	\$ 10	\$ 0	\$0	\$ 0
UTL	185	\$0	\$0	\$ 20	\$ 0	\$0	\$ 0
ROW	185	\$0	\$ 0	\$ 20	\$ 0	\$0	\$ 0
CON	185	\$ 0	\$ 0	\$ 0	\$ 75	\$ 150	\$ 0
		\$ 20	\$ 0	\$ 50	\$ 75	\$ 150	\$ 0
		Total FY 2019	-2022 Cost \$	145			

Bradford

91435

MPMS #:91435

Municipality:Columbia (Twp)

Title:SR 14 over Tb South

Route:14

Section:102

A/Q Status:

Creek #1

Improvement Type:Bridge Improvement

Exempt Code:

Est. Let Date: 09/01/2020

Actual Let Date:

Geographic Limits: SR 14 over Tributary to South Creek,, Columbia (Twp), , BMS# 08-0014-0440-0000

Narrative: Bridge improvement on SR 14 over a Tributary to South Creek in Columbia Township, Bradford County.

TIP Program Years (\$000)									
Phase	Fund	2019	2020	2021	2022	2nd 4 Years	3rd 4 Years		
FD	185	\$ O	\$ 20	\$0	\$ 0	\$0	\$ 0		
UTL	185	\$ 0	\$ 0	\$ 20	\$ 0	\$0	\$ 0		
ROW	185	\$ 0	\$ 30	\$0	\$ 0	\$0	\$ 0		
CON	STP	\$ 0	\$ 0	\$ 450	\$ 450	\$0	\$ 0		
		\$ 0	\$ 50	\$ 470	\$ 450	\$0	\$ 0		
	Total FY 2019-2022 Cost \$ 970								

94631

MPMS #:94631

Municipality: South Creek (Twp)

Title:SR 14 over Tb South

Route:14

Section:093

A/Q Status:

Creek #2

Improvement Type:Bridge Improvement

Est. Let Date: 09/01/2021

Exempt Code:

Actual Let Date: Geographic Limits: SR 14 over Tributary to South Creek,, South Creek (Twp), , BMS# 08 0014 0660 0699

Narrative: Bridge improvement on State Route 14 over Tributary to South Creek in South Creek Township, Bradford County.

	_						
			TIP Progr	ram Years (\$000)		
Phas	e Fund	2019	2020	2021	2022	2nd 4 Years	3rd 4 Years
FD	185	\$ 0	\$ 20	\$0	\$0	\$ 0	\$ 0
UTI	185	\$ 0	\$0	\$0	\$ 20	\$ 0	\$ 0
ROV	V 185	\$ 0	\$ 30	\$0	\$0	\$0	\$ 0
CON	N STP	\$ 0	\$ 0	\$0	\$ 450	\$ 450	\$ 0
		\$0	\$ 50	\$ 0	\$ 470	\$ 450	\$ 0
		Total FY 2019	0-2022 Cost \$	520			

Bradford

96677

MPMS #:96677 Municipality:Ulster (Twp)

Title:SR 220 over Cash Creek Route:220 Section:161 A/Q Status:

Improvement Type: Bridge Replacement Exempt Code:

Est. Let Date: 12/07/2017 **Actual Let Date:** 12/07/2017

Geographic Limits: SR 220 over Cash Creek, UlsterTownship, BMS# 08-0220-0560-1158

Narrative: Bridge Replacement on SR 220 over Cash Creek in Ulster Township, Bradford County.

			TIP Progr	am Years (\$000)		_	_
Phase	Fund	2019	2020	2021	2022	2nd 4 Years	3rd 4 Years
CON	NHPP	\$ 339	\$0	\$0	\$ 0	\$ 0	\$ 0
		\$ 339	\$0	\$ 0	\$ 0	\$ 0	\$ 0
		Total FY 2019	-2022 Cost \$	339			
			CON NHPP \$ 339 \$ 339	Phase Fund 2019 2020 CON NHPP \$ 339 \$ 0 \$ 339 \$ 0	CON NHPP \$ 339 \$ 0 \$ 0	Phase Fund 2019 2020 2021 2022 CON NHPP \$ 339 \$ 0 \$ 0 \$ 0 \$ 339 \$ 0 \$ 0 \$ 0 \$ 0	Phase Fund 2019 2020 2021 2022 2nd 4 Years CON NHPP \$ 339 \$ 0 \$ 0 \$ 0 \$ 0 \$ 339 \$ 0 \$ 0 \$ 0 \$ 0 \$ 0

97579

MPMS #:97579 Municipality:Wysox (Twp)

Title:Brdfrd Preserv Route:6 Section:057 A/Q Status:

Improvement Type:Bridge Preservation **Exempt Code:**

Activities

Est. Let Date: 10/19/2017 Actual Let Date: 10/19/2017 Geographic Limits: SR 6 over Susquehanna River, Towanda & Wysox Twp

Narrative: Bridge preservation on SR 6 over the North Branch Susquehanna River and the Norfolk Southern Railroad in Towanda and Wysox Townships, Bradford County.

	TIP Program Years (\$000)										
Phase	Fund	2019	2020	2021	2022	2nd 4 Years	3rd 4 Years				
CON	STP	\$ 543	\$0	\$ 0	\$ 0	\$ 0	\$ 0				
		\$ 543	\$0	\$0	\$ 0	\$ 0	\$ 0				
	Total FY 2019-2022 Cost \$ 543										

Bradford

97585

MPMS #:97585

Municipality: West Burlington (Twp)

Title:SR 6 ov Mill Creek

Route:6

Section:123

A/Q Status:

 ${\bf Improvement\ Type:} Bridge\ Rehabilitation$

Exempt Code:

Est. Let Date:11/01/2019

Actual Let Date:

Geographic Limits: SR 6 east of County Home over Mill Creek , West Burlington Township, 08000603600000

Narrative: Bridge rehabilitation on SR 6 east of County Home over Mill Creek in West Burlington Township, Bradford County.

	TIP Program Years (\$000)										
Phase	Fund	2019	2020	2021	2022	2nd 4 Years	3rd 4 Years				
FD	185	\$ 10	\$0	\$0	\$ 0	\$0	\$ 0				
ROW	185	\$ 10	\$0	\$0	\$ 0	\$0	\$ 0				
CON	NHPP	\$0	\$ 200	\$ 500	\$ 0	\$0	\$ 0				
		\$ 20	\$ 200	\$ 500	\$ 0	\$ 0	\$ 0				
Total FY 2019-2022 Cost \$ 720											

97621

MPMS #:97621

Municipality:Rome (Boro)

Title:SR 187 ov Tr Wysox Cr

Route: 187

Section:076

A/Q Status:

Improvement Type:Bridge Improvement

Exempt Code:

Est. Let Date: 01/16/2025

Actual Let Date:

Geographic Limits: SR 187 over Tributary to Wysox Creek, Rome Borough

Narrative: Bridge rehabilitation on S.R. 187 over Tributary to Wysox Creek in Rome Borough, Bradford County

TIP Program Years (\$000)											
Phase	Fund	2019	2020	2021	2022	2nd 4 Years	3rd 4 Years				
PE	185	\$0	\$ 60	\$ 0	\$0	\$ 0	\$ 0				
FD	185	\$0	\$0	\$0	\$ 20	\$0	\$ 0				
UTL	185	\$0	\$0	\$0	\$ 20	\$0	\$ 0				
ROW	185	\$ 0	\$ 0	\$ 0	\$ 20	\$0	\$ 0				
CON	STP	\$0	\$0	\$0	\$ 0	\$ 400	\$ 0				
		\$ 0	\$ 60	\$0	\$ 60	\$ 400	\$ 0				
	Total FY 2019-2022 Cost \$ 120										

Bradford

97628

MPMS #:97628

Municipality:Rome (Twp)

Title:SR 187 over Parks Creek

Route: 187

Section:075

A/Q Status:

Improvement Type:Bridge Improvement

Exempt Code:

Est. Let Date: 01/16/2025

Actual Let Date:

Geographic Limits: SR 187 over Parks Creek, Rome Township, 08018706700030

Narrative: Bridge Replacement on S.R. 187 over Parks Creek in Rome Township, Bradford County

	TIP Program Years (\$000)										
Phase	Fund	2019	2020	2021	2022	2nd 4 Years	3rd 4 Years				
PE	185	\$ 0	\$ 80	\$0	\$0	\$0	\$ 0				
FD	185	\$ 0	\$0	\$ 0	\$ 25	\$0	\$ 0				
UTL	185	\$ 0	\$ 0	\$0	\$ 20	\$0	\$ 0				
ROW	185	\$ 0	\$ 0	\$0	\$ 20	\$0	\$ 0				
CON	STP	\$0	\$0	\$0	\$ 0	\$ 1,500	\$ 0				
		\$ 0	\$ 80	\$0	\$ 65	\$ 1,500	\$ 0				
		Total FY 2019	-2022 Cost \$	145							

97644

MPMS #:97644

Municipality: Ridgebury (Twp)

Title:SR4027 ov Bucks Cr

Route:4027

Section:008

A/Q Status:

Improvement Type:Bridge Replacement

Exempt Code:

Est. Let Date: 09/01/2023

Actual Let Date:

Geographic Limits: State Route 4027 (Bucks Creek Road) over Bucks Creek, Ridgebury Township,

Narrative: Bridge replacement on S.R. 4027 (Bucks Creek Road) over Bucks Creek in Ridgebury Township, Bradford County

			TIP Progra	am Years (\$000)						
Phase	Fund	2019	2020	2021	2022	2nd 4 Years	3rd 4 Years			
PE	185	\$ 0	\$0	\$ 80	\$0	\$0	\$ 0			
FD	185	\$ 0	\$ 0	\$ 0	\$ 0	\$ 20	\$ 0			
UTL	185	\$ 0	\$ 0	\$ 0	\$ 0	\$ 20	\$ 0			
ROW	185	\$ 0	\$ 0	\$ 0	\$ 0	\$ 20	\$ 0			
CON	185	\$ 0	\$ 0	\$ 0	\$ 0	\$ 1,100	\$ 0			
		\$ 0	\$ 0	\$ 80	\$ 0	\$ 1,160	\$ 0			
	Total FY 2019-2022 Cost \$ 80									

Bradford

97681

MPMS #:97681

Municipality: Wyalusing (Twp)

Title:Lime Hill Rd to

Wyalusing

Route:6 So

Section:058

A/Q Status:

Improvement Type: Resurface

Exempt Code:

Est. Let Date: 04/12/2018

Actual Let Date:

Geographic Limits: SR 6 from Lime Hill Road to Wyalusing, Wyalusing Township, Seg 0860/0200 to 0950/0434

Narrative: Resurfacing SR 6 from Lime Hill Road to Wyalusing Borough in Wyalusing Township, Bradford County.

TIP Program Years (\$000)										
se	Fund	2019	2020	2021	2022	2nd 4 Years	3rd 4 Years			
N	NHPP	\$ 545	\$0	\$ 0	\$ 0	\$ 0	\$ 0			
		\$ 545	\$0	\$ 0	\$ 0	\$ 0	\$ 0			
Total FY 2019-2022 Cost \$ 545										
			N NHPP \$ 545 \$ 545	se Fund 2019 2020 N NHPP \$ 545 \$ 0 \$ 545 \$ 0	se Fund 2019 2020 2021 N NHPP \$ 545 \$ 0 \$ 0 \$ 545 \$ 0 \$ 0	se Fund 2019 2020 2021 2022 N NHPP \$ 545 \$ 0 \$ 0 \$ 0 \$ 545 \$ 0 \$ 0 \$ 0 \$ 0	se Fund 2019 2020 2021 2022 2nd 4 Years N NHPP \$ 545 \$ 0 \$ 0 \$ 0 \$ 0 \$ 545 \$ 0 \$ 0 \$ 0 \$ 0 \$ 0			

97693

MPMS #:97693

Municipality: Monroe (Twp)

Title:PA 414 to Old Plank Rd

Route:3009

Section:015

A/Q Status:

Improvement Type: Resurface

Exempt Code:

Est. Let Date: 05/07/2018

Actual Let Date:

Geographic Limits: State Route 3009 (Burlington Turnpike Road) from PA 414 to Old Plank Road, Monroe, Towanda and Burlington

Townships, , SEG 0010/0774 TO 0110/2102

Narrative: Resurfacing SR 3009 (Burlington Turnpike Road) from PA 414 to Old Plank Road in Monroe, Towanda, and Burlington

Townships, Bradford County.

TIP Program Years (\$000)											
Phase	Fund	2019	2020	2021	2022	2nd 4 Years	3rd 4 Years				
CON	581	\$ 150	\$0	\$ 0	\$ 0	\$ 0	\$ 0				
		\$ 150	\$0	\$ 0	\$ 0	\$ 0	\$ 0				
	Total FY 2019-2022 Cost \$ 150										

Bradford

97725

MPMS #:97725

Municipality: Wyalusing (Twp)

Title:SR 2025 to US 6

Route:2038

Section:010

A/Q Status:

 ${\bf Improvement\,Type:} Resurface$

Exempt Code:

Est. Let Date: 01/09/2020

Actual Let Date:

Geographic Limits: State Route 2038 from State Route 2025 (Homets Ferry Rd) to SR 6 in Wyalusing Township, , 0010/0000 to 0020/3589

Narrative: Resurfacing on SR 2038 (To the Ferry Rd) from SR 2025 (Homets Ferry Rd) to SR 6 in Wyalusing Township, Bradford

County.

TIP Program Years (\$000)											
Phase	Fund	2019	2020	2021	2022	2nd 4 Years	3rd 4 Years				
CON	581	\$ 0	\$ 350	\$ 100	\$ 0	\$ 0	\$ 0				
		\$ 0	\$ 350	\$ 100	\$ 0	\$ 0	\$ 0				
	Total FY 2019-2022 Cost \$ 450										
	20m2 2 2029 2022 0 300 ¥ 100										

97726

MPMS #:97726

Municipality: Canton (Twp)

Title:Lycoming Co to Grover

Route:3003

Section:023

A/Q Status:

Rd

Improvement Type: Resurface

Est. Let Date: 05/14/2018

Exempt Code: Actual Let Date:

Geographic Limits: State Route 3003 from the Lycoming County Line to State Route 3012 (Grover Road) in Canton Township

Narrative: Resurfacing S.R. 3003 from the Lycoming County Line to S.R. 3012 (Grover Road) in Canton Township, Bradford

County

TIP Program Years (\$000)											
Phase	Fund	2019	2020	2021	2022	2nd 4 Years	3rd 4 Years				
CON	581	\$ 50	\$0	\$ 0	\$ 0	\$ 0	\$ 0				
		\$ 50	\$ 0	\$ 0	\$ 0	\$ 0	\$ 0				
		Total FY 2019	-2022 Cost \$	50							

Bradford

98916

MPMS #:98916

Municipality: Wilmot (Twp)

Title:PA187ovTbSugarCrk

Route: 187

Section:069

A/Q Status:

 ${\bf Improvement\ Type:} Bridge\ Improvement$

Exempt Code:

Est. Let Date: 09/01/2020

Actual Let Date:

Geographic Limits: PA 187 over Tributary to Sugar Creek, Wilmot Township, BMS 08018700300000,

Narrative: Bridge improvement on S.R. 187 over Tributary to Sugar Creek in Wilmot Township, Bradford County.

TIP Program Years (\$000)										
Phase	Fund	2019	2020	2021	2022	2nd 4 Years	3rd 4 Years			
FD	185	\$ 0	\$ 25	\$ 0	\$0	\$0	\$ 0			
UTL	185	\$0	\$ 0	\$ 20	\$0	\$0	\$ 0			
ROW	185	\$0	\$ 20	\$0	\$0	\$0	\$ 0			
CON	185	\$0	\$0	\$ 350	\$ 350	\$0	\$ 0			
		\$0	\$ 45	\$ 370	\$ 350	\$0	\$ 0			
	Total FY 2019-2022 Cost \$ 765									

98975

MPMS #:98975

Municipality: Rome (Twp)

Title:SR 467 to Taylor Hill Rd

Route: 187

Section:071

A/Q Status:

Improvement Type: Resurface

Exempt Code:

Est. Let Date: 01/01/2023

Actual Let Date:

Geographic Limits: SR 187 from SR 467 to Taylor Hill Road,, Rome Twp & Boro

Narrative: Resurface Roadway on SR 187 from SR 467 to Taylor Hill Road, Rome Twp & Boro

	TIP Program Years (\$000)											
Phase	Fund	2019	2020	2021	2022	2nd 4 Years	3rd 4 Years					
FD	581	\$0	\$0	\$0	\$ 10	\$ 0	\$ 0					
		\$0	\$0	\$ 0	\$ 10	\$ 0	\$ 0					
	Total FY 2019-2022 Cost \$ 10											

Bradford

98979

MPMS #:98979 Municipality: Athens (Twp)

Title:NFSR to Chemung Rv. Route:199 Section:011 A/Q Status:

Improvement Type: Resurface Exempt Code:
Est. Let Date: 01/21/2021 Actual Let Date:

Geographic Limits: SR 199 from Norfolk Southern RR to Chemung River,, Athens Twp.

Narrative: Resurface Roadway on SR 199 from Norfolk Southern RR to Chemung River, Athens Twp.

	TIP Program Years (\$000)										
Phase	Fund	2019	2020	2021	2022	2nd 4 Years	3rd 4 Years				
FD	581	\$ 0	\$ 10	\$0	\$ 0	\$ 0	\$ 0				
		\$ 0	\$ 10	\$ 0	\$ 0	\$ 0	\$ 0				
	Total FY 2019-2022 Cost \$ 10										

98980

MPMS #:98980 Municipality:Canton (Twp)

Title:Little St to McFadden Rd Route:414 Section:065 A/Q Status:

Improvement Type: Resurface Exempt Code:
Est. Let Date: 01/21/2021 Actual Let Date:

Geographic Limits: SR 414 from Little Street to McFadden Road,, Canton Twp

Narrative: Resurface Roadway on S.R. 414 from Little Street to McFadden Road, Canton Twp, Bradford County

	TIP Program Years (\$000)										
Phase	Fund	2019	2020	2021	2022	2nd 4 Years	3rd 4 Years				
FD	581	\$0	\$ 10	\$ 0	\$ 0	\$ 0	\$ 0				
		\$ 0	\$ 10	\$ 0	\$ 0	\$ 0	\$ 0				
Total FY 2019-2022 Cost \$ 10											

Bradford

99011

MPMS #:99011 Municipality: Sheshequin (Twp)

Title:James St to Hornbrook Rd Route: 1043 Section: 016 A/Q Status:

Improvement Type: Resurface Exempt Code:
Est. Let Date: 01/07/2021 Actual Let Date:

Geographic Limits: SR 1043 (Sheshequin Road) from SR 1041 to SR 1045,, Sheshequin Twp.

Narrative: Resurface Roadway on S.R. 1043 (Sheshequin Road) from S.R. 1041 (James Street) to S.R. 1045 (Hornbrook Road),

Sheshequin Twp., Bradford County.

Phase Fu							
rnase ru	nd	2019	2020	2021	2022	2nd 4 Years	3rd 4 Years
CON 58	81	\$0	\$ 0	\$ 670	\$ 400	\$ 0	\$ 0
		\$0	\$0	\$ 670	\$ 400	\$ 0	\$ 0
	To	otal FY 2019	-2022 Cost \$	1,070			

99076

MPMS #:99076 Municipality: Athens (Twp)

Title:SR4022 ov US220 Route:4022 Section:016 A/Q Status:

Improvement Type:Safety Improvement Exempt Code:
Est. Let Date:01/16/2025 Actual Let Date:

Geographic Limits: State Route 4022 (Wilawana Road) over US 220, Athens Township, 08402201202668

Narrative: Bridge rehabilitation on State Route 4022 (Wilawana Road) over US 220 in Athens Township, Bradford County

			TIP Progr	am Years (\$000)			
Phase	Fund	2019	2020	2021	2022	2nd 4 Years	3rd 4 Years
PE	185	\$0	\$0	\$ 80	\$ 0	\$ 0	\$ 0
FD	185	\$ 0	\$0	\$0	\$ 0	\$ 20	\$ 0
UTL	185	\$ 0	\$0	\$0	\$ 0	\$ 20	\$ 0
CON	HSIP	\$0	\$0	\$ 0	\$ 0	\$0	\$ 1,000
CON	NHPP	\$ 0	\$0	\$0	\$ 0	\$0	\$ 1,365
		\$0	\$0	\$ 80	\$ 0	\$ 40	\$ 2,365
		Total FY 2019-	2022 Cost \$	80			

Bradford

99084

MPMS #:99084

Municipality:Canton (Twp)

Title:SR 14 to SR 154

Route:3012

Section:012

A/Q Status:

Improvement Type: Resurface

Exempt Code:

Est. Let Date: 08/13/2018

Actual Let Date:

Geographic Limits: SR 3012 (Grover Road) from SR 14 to SR 154,, Canton Twp.

Narrative: Resurface Roadway on S.R. 3012 (Grover Road) from S.R. 14 to S.R. 154 in Canton Township, Bradford County.

	TIP Program Years (\$000)										
Phase	Fund	2019	2020	2021	2022	2nd 4 Years	3rd 4 Years				
CON	581	\$ 125	\$0	\$ 0	\$ 0	\$ 0	\$ 0				
		\$ 125	\$0	\$0	\$ 0	\$ 0	\$ 0				
	Total FY 2019-2022 Cost \$ 125										

99148

MPMS #:99148

Municipality:Troy (Boro)

Title:From Main St to Sugar

Route:6

Section:132

A/Q Status:

Crk

Improvement Type: Resurface

Exempt Code:

Est. Let Date: 01/16/2020

Actual Let Date:

Geographic Limits: Resurface SR 6 from Main Street to Sugar Creek, Troy Borough and Troy Township

Narrative: Resurface SR 6 from Main Street to Sugar Creek in Troy Borough and Troy Township, Bradford County

	TIP Program Years (\$000)										
Phase	Fund	2019	2020	2021	2022	2nd 4 Years	3rd 4 Years				
FD	581	\$ 10	\$0	\$0	\$ 0	\$ 0	\$ 0				
		\$ 10	\$0	\$0	\$ 0	\$ 0	\$ 0				
	Total FY 2019-2022 Cost \$ 10										

Bradford

99156

MPMS #:99156 Municipality: Alba (Boro)

Trul W. 16 11 D.1. The

Title:Windfall Rd to Tennessee Route:14 Section:110 A/Q Status:

Gas Rd

Improvement Type: Restoration Exempt Code:
Est. Let Date: 09/01/2021 Actual Let Date:

Geographic Limits: SR 14 from SR 3028 (Windfall Road) to 0.5 miles South of Tennessee Gas Road, Alba Borough and Troy Township

Narrative: Highway restoration on SR 14 from SR 3028 (Windfall Road) to 0.5 miles South of Tennessee Gas Road in Alba

Borough and Troy Township, Bradford County.

			TIP Progra	am Years (\$000)						
Phase	Fund	2019	2020	2021	2022	2nd 4 Years	3rd 4 Years			
FD	581	\$ 0	\$ 100	\$0	\$ 0	\$ 0	\$ 0			
ROW	581	\$ 0	\$ 50	\$0	\$0	\$ 0	\$ 0			
CON	STP	\$ 0	\$0	\$ 1,196	\$ 1,804	\$0	\$ 0			
CON	581	\$ 0	\$0	\$ 500	\$ 0	\$0	\$ 0			
		\$ 0	\$ 150	\$ 1,696	\$ 1,804	\$0	\$ 0			
	Total FY 2019-2022 Cost \$ 3,650									

99157

MPMS #:99157 Municipality: Athens (Boro)

Title:Satterlee Street to NY Route:199 Section:010 A/Q Status:

State Line

Improvement Type: Reconstruct Exempt Code:

Est. Let Date: 09/26/2019 Actual Let Date:

Geographic Limits: State Route 199 from Satterlee Street to New York State Line, Athens and Sayre Boroughs

Narrative: Reconstruct State Route 199 from Satterlee Street to New York State Linein Athens and Sayre Boroughs, Bradford

County.

			TIP Progra	am Years (\$000)			
Phase	Fund	2019	2020	2021	2022	2nd 4 Years	3rd 4 Years
UTL	581	\$ 1,700	\$ 300	\$ 0	\$0	\$0	\$ 0
ROW	581	\$ 887	\$ 975	\$0	\$ 0	\$0	\$ 0
CON	STP	\$ 1,939	\$ 2,229	\$ 0	\$ 0	\$0	\$ 0
CON	581	\$ 812	\$ 4,500	\$ 4,521	\$ 0	\$0	\$ 0
		\$ 5,338	\$ 8,004	\$ 4,521	\$ 0	\$0	\$ 0
		Total FY 2019	-2022 Cost \$	17,863			

Bradford

99278

MPMS #:99278 Municipality:Rome (Twp)

Title:SR187 over Wysox Creek Route:187 Section:074 A/Q Status:

Improvement Type: Bridge Improvement Exempt Code:
Est. Let Date: 01/16/2025 Actual Let Date:
Geographic Limits: SR187 over Wysox Creek, Rome Township

Narrative: Bridge improvement on State Route 187 over Wysox Creek in Rome Towship, Bradford County

			TIP Progra	am Years (\$000)			
Phase	Fund	2019	2020	2021	2022	2nd 4 Years	3rd 4 Years
PE	185	\$ 80	\$0	\$0	\$ 0	\$ 0	\$ 0
FD	185	\$ 0	\$0	\$ 25	\$ 0	\$0	\$ 0
UTL	185	\$ 0	\$0	\$ 20	\$ 0	\$0	\$ 0
ROW	185	\$ 0	\$ 0	\$ 20	\$ 0	\$ 0	\$ 0
CON	STP	\$ 0	\$ 0	\$0	\$ 0	\$ 1,500	\$ 0
		\$ 80	\$ 0	\$ 65	\$ 0	\$ 1,500	\$ 0
		Total FY 2019-	2022 Cost \$	145			

99309

MPMS #:99309 Municipality: Wells (Twp)

Title:SR4031ovTbBeckwithCrk Route:4031 Section:009 A/Q Status:

Improvement Type:Bridge Replacement Exempt Code:
Est. Let Date:09/01/2023 Actual Let Date:

Geographic Limits: State Route 4031 (Coryland Rd) over Tributary to Beckwith Creek, Wells Township

Narrative: Bridge Replacement on SR 4031 (Coryland Rd) over Tributary to Beckwith Creek in Wells Township, Bradford County.

			TIP Progra	am Years (\$000)					
Phase	Fund	2019	2020	2021	2022	2nd 4 Years	3rd 4 Years		
PE	185	\$ 0	\$ 45	\$ 0	\$0	\$ 0	\$ 0		
FD	185	\$ 0	\$0	\$ 0	\$ 0	\$ 10	\$ 0		
UTL	185	\$ 0	\$0	\$0	\$ 0	\$ 20	\$ 0		
ROW	185	\$ 0	\$0	\$0	\$ 0	\$ 20	\$ 0		
CON	185	\$ 0	\$0	\$0	\$ 0	\$ 150	\$ 0		
		\$ 0	\$ 45	\$0	\$ 0	\$ 200	\$ 0		
	Total FY 2019-2022 Cost \$ 45								

Bradford

99311

MPMS #:99311

Municipality: Standing Stone (Twp)

Title:River Rd to Tracy Rd

Route:6

Section:138

A/Q Status:

Improvement Type: Resurface

Exempt Code:

Est. Let Date: 01/16/2020

Actual Let Date:

 $\textbf{Geographic Limits:} \underline{SR} \ 6 \ from \ River \ Road \ to \ Tracy \ Road, \ Standing \ Stone \ Township, \ Seg \ 0720/2414 \ to \ 0750/1750 \ decrees the standing \ Stone \ Township, \ Seg \ 0720/2414 \ to \ 0750/1750 \ decrees the standing \ Stone \ Township, \ Seg \ 0720/2414 \ to \ 0750/1750 \ decrees the standing \ Stone \ Township, \ Seg \ 0720/2414 \ to \ 0750/1750 \ decrees the standing \ Stone \ Township, \ Seg \ 0720/2414 \ to \ 0750/1750 \ decrees the standing \ Stone \ Township, \ Seg \ 0720/2414 \ to \ 0750/1750 \ decrees the standing \ Stone \ Township, \ Seg \ 0720/2414 \ to \ 0750/1750 \ decrees the standing \ Stone \ Township, \ Seg \ 0720/2414 \ to \ 0750/1750 \ decrees the standing \ Stone \ Township, \ Seg \ 0720/2414 \ to \ 0750/1750 \ decrees the standing \ Seg \ 0720/2414 \ to \ 0750/1750 \ decrees the standing \ Seg \ Se$

Narrative: Resurface SR 6 from River Road to Tracy Road in Standing Stone Township, Bradford County

	TIP Program Years (\$000)									
Phase	Fund	2019	2020	2021	2022	2nd 4 Years	3rd 4 Years			
FD	581	\$ 10	\$0	\$0	\$ 0	\$ 0	\$ 0			
		\$ 10	\$0	\$ 0	\$ 0	\$ 0	\$ 0			
	Total FY 2019-2022 Cost \$ 10									

99349

MPMS #:99349

Municipality: Franklin (Twp)

Title:Towanda Creek to SR 220

Route:414

Section:068

A/Q Status:

Improvement Type: Resurface

Exempt Code:

Est. Let Date:01/01/2023

Actual Let Date:

Geographic Limits: Towarda Creek to SR 220, Franklin & Monroe Twps, Monroe Boro, Seg 0300/0136 to 0480/2860

Narrative: Resurface SR 414 from Towanda Creek to SR 220 in Franklin and Monroe Townships and Monroe Borough, Bradford

County

	TIP Program Years (\$000)										
Phase	Fund	2019	2020	2021	2022	2nd 4 Years	3rd 4 Years				
FD	581	\$ 0	\$0	\$ 0	\$ 20	\$ 0	\$ 0				
		\$ 0	\$0	\$0	\$ 20	\$ 0	\$ 0				
	•	Total FY 2019	-2022 Cost \$	20							

Bradford

99358

MPMS #:99358 Municipality:Warren (Twp)

Title:SR1040ovPrinceHollowRu Route:1040 Section:014 A/Q Status:

Improvement Type:Bridge Rehabilitation Exempt Code:
Est. Let Date: 10/01/2021 Actual Let Date:

Geographic Limits: State Route 1040 (Cadis Road) over Prince Hollow Run, Warren Township

Narrative: Bridge rehabilitation on S.R. 1040 (Cadis Road) over Prince Hollow Run in Warren Township, Bradford County

			TIP Progra	am Years (\$000)					
Phase	Fund	2019	2020	2021	2022	2nd 4 Years	3rd 4 Years		
PE	185	\$ 25	\$0	\$0	\$ 0	\$0	\$ 0		
FD	185	\$0	\$ 10	\$ 0	\$ 0	\$ 0	\$ 0		
UTL	185	\$0	\$ 20	\$0	\$ 0	\$0	\$ 0		
ROW	185	\$0	\$ 20	\$0	\$ 0	\$0	\$ 0		
		\$ 25	\$ 50	\$0	\$ 0	\$0	\$ 0		
	Total FY 2019-2022 Cost \$ 75								

99418

MPMS #:99418 Municipality:North Towarda (Twp)

Title:Township Rd to Old Route:6 Section:125 A/Q Status:

Mills Rd

Improvement Type: Safety Improvement

Est. Let Date: 02/01/2021 Actual Let Date:

Geographic Limits: SR 6 from Township Road to Old Mills Road, North Towarda Township

Narrative: Resurface SR 6 from Township Road to Old Mills Road in North Towarda Township, Bradford County.

Exempt Code:

	TIP Program Years (\$000)										
Phase	Fund	2019	2020	2021	2022	2nd 4 Years	3rd 4 Years				
FD	581	\$0	\$ 25	\$ 0	\$0	\$ 0	\$ 0				
CON	HSIP	\$0	\$ 0	\$ 500	\$ 500	\$ 500	\$ 0				
CON	NHPP	\$0	\$ 0	\$ 865	\$ 0	\$ 0	\$ 0				
CON	STP	\$0	\$ 0	\$ 1,032	\$ 103	\$ 0	\$ 0				
		\$0	\$ 25	\$ 2,397	\$ 603	\$ 500	\$ 0				
	Total FY 2019-2022 Cost \$ 3,025										

Bradford

99421

MPMS #:99421

Municipality: Monroe (Boro)

Title: Monroeton to Dunn Road

Route:220

Section:196

A/Q Status:

Improvement Type: Resurface

Exempt Code:

Est. Let Date: 01/01/2022

Actual Let Date:

Geographic Limits: US 220 from Monroeton to Dunn Road, Monroe and Towarda Townships,

Narrative: Resurface S.R. 220 from Monroeton to Dunn Road in Monroe and Towarda Townships, Bradford County

	TIP Program Years (\$000)									
Phase	Fund	2019	2020	2021	2022	2nd 4 Years	3rd 4 Years			
FD	581	\$ 20	\$0	\$0	\$ 0	\$ 0	\$ 0			
		\$ 20	\$ 0	\$ 0	\$ 0	\$ 0	\$ 0			
	Total FY 2019-2022 Cost \$ 20									

101100

MPMS #:101100

Municipality: Wysox (Twp)

Title:SR6 & SR 187

Route:6

Section:131

A/Q Status:

Intersection

Improvement Type: Intersection Improvement

Exempt Code:

Est. Let Date: 01/06/2022

Actual Let Date:

Geographic Limits: SR 6 and SR 187 Intersection, Wysox Township

Narrative: Intersection Improvement at SR 6 and SR 187 in Wysox Township, Bradford County

			TIP Progra	am Years (\$000)			
Phase	Fund	2019	2020	2021	2022	2nd 4 Years	3rd 4 Years
PE	581	\$ 125	\$ 0	\$0	\$ 0	\$0	\$ 0
FD	581	\$ 0	\$ 100	\$ 0	\$ 0	\$0	\$ 0
UTL	581	\$ 0	\$ 0	\$ 200	\$ 0	\$0	\$ 0
ROW	581	\$ 0	\$ 95	\$ 105	\$ 0	\$0	\$ 0
CON	581	\$ 0	\$ 0	\$ 0	\$ 1,305	\$ 3,215	\$ 0
		\$ 125	\$ 195	\$ 305	\$ 1,305	\$ 3,215	\$ 0
		Total FY 2019	-2022 Cost \$	1,930			

Bradford

101109

MPMS #:101109

Municipality: Athens (Twp)

Title:SR199 to NY State Line

Route:220

Section:199

A/Q Status:

SB

Improvement Type: Resurface

Exempt Code:

Est. Let Date: 01/11/2024

Actual Let Date:

Geographic Limits: US 220 SB from New York State line to State Route 199, Athens and South Waverly Boroughs and Athens Township,

Narrative: Resurface State Route 220 Southbound from New York State line to State Route 199 in Athens and South Waverly

Boroughs and Athens Township, Bradford County

			TIP Progra	am Years (\$000)		<u> </u>			
Phase	Fund	2019	2020	2021	2022	2nd 4 Years	3rd 4 Years		
FD	581	\$ 0	\$0	\$0	\$ 20	\$ 0	\$ 0		
CON	NHPP	\$0	\$ 0	\$0	\$ 0	\$ 1,159	\$ 0		
CON	581	\$ 0	\$0	\$0	\$ 0	\$ 3,899	\$ 0		
		\$ 0	\$0	\$0	\$ 20	\$ 5,058	\$ 0		
	Total FY 2019-2022 Cost \$ 20								

102032

MPMS #:102032

Municipality: Warren (Twp)

Title:SR1049 ov Pendleton Crk

Route:1049

Section:021

A/Q Status:

 $\textbf{Improvement Type:} Bridge \ Replacement$

Exempt Code:

Est. Let Date: 09/13/2018

Actual Let Date:

Geographic Limits: SR 1049 (Leraysville Road) over Pendleton Creek, Warren Township

Narrative: Bridge replacement S.R. 1049 (Leraysville Rd) over Pendleton Creek in Warren Township, Bradford County.

	TIP Program Years (\$000)									
Phase	Fund	2019	2020	2021	2022	2nd 4 Years	3rd 4 Years			
FD	185	\$ 30	\$0	\$0	\$ 0	\$ 0	\$0			
UTL	185	\$ 25	\$0	\$0	\$ 0	\$0	\$0			
CON	185	\$ 53	\$0	\$0	\$ 0	\$0	\$0			
		\$ 108	\$0	\$0	\$ 0	\$0	\$0			
	Total FY 2019-2022 Cost \$ 108									

Bradford

102862

MPMS #:102862

#38

Municipality: Wells (Twp)

Title:T-762 ov Seeley Creek

Route:

Section:LBR

A/Q Status:

Improvement Type:Bridge Rehabilitation

Exempt Code:

Est. Let Date: 01/16/2020

Actual Let Date:

Geographic Limits: T-762 over Seeley Creek, Wells Township

Narrative: Bridge rehabilitation on T-762 over Seeley Creek in Wells Township, Bradford County.

			TIP Progra	am Years (\$000)			
Phase	Fund	2019	2020	2021	2022	2nd 4 Years	3rd 4 Years
PE	BOF	\$ 47	\$ 0	\$ 0	\$0	\$0	\$ 0
PE	183	\$ 9	\$0	\$ 0	\$ 0	\$0	\$ 0
PE	LOC	\$ 3	\$ 0	\$ 0	\$ 0	\$0	\$ 0
FD	BOF	\$ 80	\$ 0	\$ 0	\$ 0	\$ 0	\$ 0
FD	183	\$ 15	\$0	\$0	\$ 0	\$ 0	\$ 0
FD	LOC	\$ 5	\$0	\$0	\$ 0	\$ 0	\$ 0
UTL	BOF	\$ 4	\$0	\$0	\$ 0	\$ 0	\$ 0
UTL	183	\$ 1	\$ 0	\$ 0	\$ 0	\$ 0	\$ 0
UTL	LOC	\$ 0	\$ 0	\$ 0	\$ 0	\$ 0	\$ 0
ROW	BOF	\$8	\$ 0	\$ 0	\$ 0	\$0	\$ 0
ROW	183	\$ 2	\$ 0	\$ 0	\$ 0	\$0	\$ 0
ROW	LOC	\$ 1	\$0	\$0	\$ 0	\$ 0	\$ 0
CON	BOF	\$ 0	\$ 890	\$ 550	\$ 0	\$ 0	\$ 0
CON	183	\$0	\$ 167	\$ 103	\$ 0	\$0	\$ 0
CON	LOC	\$ 0	\$ 56	\$ 34	\$ 0	\$ 0	\$ 0
		\$ 175	\$ 1,113	\$ 687	\$ 0	\$0	\$ 0
İ		Total FY 2019	-2022 Cost \$	1,975			

102991

MPMS #:102991

Municipality: Canton (Boro)

Title:South Ave to SR 414

Route: 154

Section:070

A/Q Status:

Improvement Type: Resurface

Exempt Code:

Est. Let Date: 01/16/2020

Actual Let Date:

Geographic Limits: SR 154 from South Ave to SR 414, Canton Boro, , 0140/1613 to 0150/1257

Narrative: Mill and resurface on SR 154 from South Ave to SR 414 in Canton Boro, Bradford County

	TIP Program Years (\$000)									
Phase	Fund	2019	2020	2021	2022	2nd 4 Years	3rd 4 Years			
FD	581	\$ 10	\$0	\$0	\$ 0	\$ 0	\$ 0			
		\$ 10	\$0	\$ 0	\$ 0	\$ 0	\$ 0			
	Total FY 2019-2022 Cost \$ 10									

Draft

Current Date: 3/29/18

Bradford

Bradford

106166

MPMS #:106166

Municipality:Troy (Twp)

Title:SR 6 to Springfield Rd

Route:4017

Section:025

A/Q Status:

Improvement Type: Resurface

Exempt Code:

Est. Let Date:01/06/2022

Actual Let Date:

Geographic Limits: SR 4017 (Leona Rd) from US 6 to SR 4014 (Springfield Rd), Troy & Springfield Twps,

Narrative: Resurfacing on SR 4017 (Leona Rd) from US 6 to SR 4014 (Springfield Rd) in Troy and Springfield Townships,

Bradford County.

	TIP Program Years (\$000)									
Phase	Fund	2019	2020	2021	2022	2nd 4 Years	3rd 4 Years			
CON	581	\$ 0	\$ 0	\$ 0	\$ 1,000	\$ 317	\$ 0			
		\$ 0	\$0	\$ 0	\$ 1,000	\$ 317	\$ 0			
	Total FY 2019-2022 Cost \$ 1,000									

106238

MPMS #:106238

Municipality:Smithfield(Twp)

Title:SR4011 ov Tomjack

Route:4011

Section:004

A/Q Status:

Creek

Improvement Type: Bridge Replacement

Est. Let Date: 09/08/2022

Exempt Code: Actual Let Date:

Geographic Limits: SR4011 (Rolling Hills Rd) over Tomjack Creek, Smithfield Township

Narrative: Bridge replacement on SR4011 (Rolling Hills Rd) over Tomjack Creek in Smithfield Township

			TIP Progr	am Years (\$000)			
Phase	Fund	2019	2020	2021	2022	2nd 4 Years	3rd 4 Years
PE	185	\$ 45	\$ 0	\$ 0	\$ 0	\$ 0	\$ 0
FD	185	\$0	\$0	\$ 20	\$ 0	\$ 0	\$ 0
UTL	185	\$0	\$ 0	\$ 20	\$ 0	\$0	\$ 0
ROW	185	\$0	\$ 0	\$ 20	\$ 0	\$0	\$ 0
CON	185	\$0	\$0	\$ 0	\$ 75	\$ 75	\$ 0
		\$ 45	\$0	\$ 60	\$ 75	\$ 75	\$ 0
		Total FY 2019	-2022 Cost \$	180			

Bradford

106246

MPMS #:106246 Municipality:Terry (Twp)

Title:Bradford Bridge Painting Route: 2010 Section: 017 A/Q Status:

Improvement Type: Bridge Painting Exempt Code:
Est. Let Date: 11/01/2018 Actual Let Date:

Geographic Limits: Various bridges in various townships,

Narrative: Bridge painting on SR 467 over Jerome Creek in Orwell Township, SR 1023 (Irish Ridge Road) over South Creek in Wysox Township, SR 2014 (French Asylum Road) over Durell Creek in Asylum Township, SR 2010 (Wyalusing New Albany Road) over Sugar Run in Terry Township, and SR 2010 (Wyalusing New Albany Road) over Susquehanna River

in Terry and Wyalusing Township, Bradford County

			TIP Progra	am Years (\$000)			
Phase	Fund	2019	2020	2021	2022	2nd 4 Years	3rd 4 Years
CON	BOF	\$ 0	\$ 64	\$0	\$ 0	\$ 0	\$ 0
CON	STP	\$ 0	\$ 628	\$ 0	\$ 0	\$ 0	\$ 0
CON	183	\$ 0	\$ 12	\$ 0	\$ 0	\$ 0	\$ 0
CON	185	\$ 325	\$ 200	\$0	\$0	\$ 0	\$ 0
CON	LOC	\$0	\$4	\$ 0	\$ 0	\$0	\$ 0
		\$ 325	\$ 908	\$ 0	\$ 0	\$0	\$ 0
		Total FY 2019	-2022 Cost \$	1,233			

106247

MPMS #:106247 Municipality: Athens (Twp)

Title:Group Non-composite Route: Section: A/Q Status:

Deck

Improvement Type:Bridge Deck Replacement Exempt Code:
Est. Let Date:01/21/2021 Actual Let Date:

Geographic Limits: Various bridges in various townships

Narrative: Bridge preservation on:

T-317 over Murray Creek in Athens Township, Bradford County

T-821 over Murray Creek in Athens Township, Bradford County

T-537 over Sugar Creek in Columbia Township, Bradford County

T-348 over Millstone Creek in Monroe Township, Bradford County

T-414 #3 over Tributary of South Branch of Towanda Creek in Monroe Township, Bradford County

T-342 #3 over Sugar Run in Overton Township, Bradford County

T-348 #3 over Millstone Creek in Overton Township, Bradford County

T-372 #4 over South Branch of Millstone Creek in Overton Township, Bradford County

T-799 #3 over Gaylord Creek in Pike Township, Bradford County

T-720 #4 over Laning Creek in Sheshequin Township, Bradford County

Mill Street over Sugar Creek in Sylvania Borough, Bradford County

Prospect Street over Fall Brook over Troy Borough, Bradford County

Bradford

106247

			TIP Progr	am Years (\$000)			
Phase	Fund	2019	2020	2021	2022	2nd 4 Years	3rd 4 Years
PE	BOF	\$ 192	\$8	\$ 0	\$ 0	\$ 0	\$ 0
FD	BOF	\$ 0	\$ 92	\$8	\$ 0	\$0	\$ 0
CON	BOF	\$ 0	\$ 0	\$ 373	\$ 1,083	\$ 44	\$ 0
		\$ 192	\$ 100	\$ 381	\$ 1,083	\$ 44	\$ 0
		Total FY 2019	-2022 Cost \$	1,756			

Bradford

106267

MPMS #:106267

Municipality:

Title:NTIER Cable Guide Rail

Route:

A/Q Status:

Upgrade

Improvement Type: Guiderail Improvement

Exempt Code:

Est. Let Date: 01/18/2024

Actual Let Date:

Geographic Limits: Bradford, Sullivan, and Tioga County,

Narrative: Guiderail Upgrades Bradford, Sullivan, and Tioga County

TIP Program Years (\$000)									
Phase	Fund	2019	2020	2021	2022	2nd 4 Years	3rd 4 Years		
PE	HSIP	\$ 0	\$ 0	\$0	\$ 30	\$ 0	\$ 0		
FD	HSIP	\$ 0	\$0	\$0	\$ 0	\$ 30	\$ 0		
UTL	HSIP	\$ 0	\$ 0	\$ 0	\$ 0	\$ 35	\$ 0		
ROW	HSIP	\$ 0	\$ 0	\$ 0	\$ 0	\$ 35	\$ 0		
CON	HSIP	\$ 0	\$ 0	\$ 0	\$ 0	\$ 900	\$ 0		
		\$ 0	\$ 0	\$ 0	\$ 30	\$ 1,000	\$ 0		
		Total FY 2019- 2	2022 Cost \$	30					

106270

MPMS #:106270

Municipality:

Title:18-19RPM Contract

Route:

Section:

Section:

A/Q Status:

NTIER

Improvement Type: Reflective Pavement

Markers

Exempt Code:

Est. Let Date: 06/20/2019

Actual Let Date:

Geographic Limits: Various routes in the NTIER region, Bradford, Sullivan, and Tioga Counties

Narrative: Region wide RPM contract on various routes in the NTIER region, Bradford, Sullivan, and Tioga Counties

	TIP Program Years (\$000)									
Phase	Fund	2019	2020	2021	2022	2nd 4 Years	3rd 4 Years			
CON	581	\$ 30	\$ 0	\$ 0	\$ 0	\$ 0	\$ 0			
		\$ 30	\$ 0	\$ 0	\$ 0	\$ 0	\$ 0			
		Total FY 2019	-2022 Cost \$	30						
		104411 2017	2022 Cost φ							

Bradford

106271

MPMS #:106271

Municipality:

Title:19-20RPM Contract

Route:

Section:

A/Q Status:

NTIER

Improvement Type: Reflective Pavement

Markers

Exempt Code:

Est. Let Date: 06/19/2020

Actual Let Date:

Geographic Limits: Various routes in the NITER Region, Bradford, Sullivan, and Tioga Counties

Narrative: Region Wide RPM Contract on Various routes in the NITER Region in Bradford, Sullivan, and Tioga Counties.

	- 6					- 6		, , , , , ,		
	TIP Program Years (\$000)									
	Phase	Fund	2019	2020	2021	2022	2nd 4 Years	3rd 4 Years		
	CON	581	\$ 0	\$ 30	\$0	\$0	\$ 0	\$ 0		
			\$0	\$ 30	\$ 0	\$ 0	\$ 0	\$ 0		
			Total FY 2019	-2022 Cost \$	30					

106885

MPMS #:106885

Municipality: Towanda (Boro)

Title:Districtwide Long Term

Route:

Section: UBE

A/Q Status:

UBE

Improvement Type:Guiderail Improvement

Exempt Code:

Est. Let Date: 10/04/2018

Actual Let Date:

Geographic Limits: Columbia, Lycoming, and Snyder County

Narrative: Long term Unprotected Bridge Ends (UBE) upgrades in Columbia, Lycoming, and Snyder Counties.

TIP Program Years (\$000)									
Phase	Fund	2019	2020	2021	2022	2nd 4 Years	3rd 4 Years		
CON	HSIP	\$ 200	\$0	\$0	\$ 0	\$ 0	\$ 0		
		\$ 200	\$0	\$0	\$ 0	\$ 0	\$ 0		
Total FY 2019-2022 Cost \$ 200									

A/Q Status:

Bradford

110157

MPMS #:110157

Municipality: New Albany (Boro)

Title:SR 220 over Beaver Run

Route:220

Improvement Type:Bridge Improvement

Exempt Code:

Est. Let Date: 01/09/2020

Actual Let Date:

Geographic Limits: SR 220 over Beaver Run, New Albany Borough

Narrative: Bridge improvement on SR 220 over Beaver Run in New Albany Borough, Bradford County

TIP Program Years (\$000)									
Phase	Fund	2019	2020	2021	2022	2nd 4 Years	3rd 4 Years		
PE	185	\$ 20	\$ 0	\$ 0	\$0	\$0	\$ 0		
FD	185	\$0	\$ 10	\$0	\$ 0	\$0	\$ 0		
UTL	185	\$0	\$ 20	\$0	\$ 0	\$0	\$ 0		
ROW	185	\$0	\$ 10	\$0	\$ 0	\$0	\$ 0		
CON	NHPP	\$0	\$ 50	\$ 150	\$ 0	\$0	\$ 0		
		\$ 20	\$ 90	\$ 150	\$ 0	\$0	\$ 0		
Total FY 2019-2022 Cost \$ 260									

110185

MPMS #:110185

Municipality: South Creek (Twp)

Title:SR 4034 over Trib to

Route:4034

Section:004

Section:212

A/Q Status:

Roaring Run

Improvement Type:Bridge Replacement

Est. Let Date: 01/07/2021

Exempt Code:

Actual Let Date:

Geographic Limits: SR 4034 (Roaring Run Road) over Trib to Roaring Run, South Creek Township

Narrative: Bridge replacement on SR 4034 (Roaring Run Road) over Tributary to Roaring Run in South Creek Township, Bradford

County

TIP Program Years (\$000)									
Phase	Fund	2019	2020	2021	2022	2nd 4 Years	3rd 4 Years		
PE	185	\$ 45	\$ 0	\$ 0	\$0	\$0	\$ 0		
FD	185	\$0	\$ 10	\$ 0	\$ 0	\$0	\$ 0		
UTL	185	\$0	\$ 20	\$ 0	\$ 0	\$0	\$ 0		
ROW	185	\$0	\$ 20	\$0	\$ 0	\$0	\$ 0		
CON	185	\$0	\$0	\$ 75	\$ 75	\$0	\$ 0		
		\$ 45	\$ 50	\$ 75	\$ 75	\$0	\$ 0		
	Total FY 2019-2022 Cost \$ 245								

Bradford

110238

MPMS#:110238

Municipality: Herrick (Twp)
Route: 1012

Title:SR 1012 over Trib to

Cold Creek

Section:009

A/Q Status:

Improvement Type: Bridge Replacement

Exempt Code:

Est. Let Date: 09/07/2023

Actual Let Date:

Geographic Limits: SR 1012 (Leisure Lake Road) over Tributary to Cold Creek, Herrick Township, Bradford County

Narrative: Bridge replacement on S.R. 1012 (Leisure Lake Road) over Tributary to Cold Creek in Herrick Township, Bradford

County

TIP Program Years (\$000)								
Phase	Fund	2019	2020	2021	2022	2nd 4 Years	3rd 4 Years	
PE	185	\$ 0	\$0	\$ 50	\$0	\$0	\$ 0	
FD	185	\$ 0	\$ 0	\$ 0	\$ 0	\$ 10	\$ 0	
UTL	185	\$ 0	\$ 0	\$ 0	\$ 0	\$ 20	\$ 0	
ROW	185	\$0	\$ 0	\$ 0	\$ 0	\$ 20	\$ 0	
CON	185	\$ 0	\$ 0	\$ 0	\$ 0	\$ 150	\$ 0	
		\$0	\$ 0	\$ 50	\$ 0	\$ 200	\$ 0	
Total FY 2019-2022 Cost \$ 50								

110241

MPMS #:110241

Municipality:Litchfield (Twp)

Title:SR 1029 over Bullards

Route:1029

Section:009

A/Q Status:

Creek

Improvement Type: Bridge Replacement

Est. Let Date: 09/05/2024

Exempt Code: Actual Let Date:

Geographic Limits: SR 1029 (Macfee Road) over Bullards Creek, Litchfield Township

Narrative: Bridge replacement on S.R. 1029 (Macfee Road) over Bullards Creek in Litchfield Township, Bradford County

TIP Program Years (\$000)									
Phase	Fund	2019	2020	2021	2022	2nd 4 Years	3rd 4 Years		
PE	185	\$ 0	\$ 0	\$ 0	\$ 50	\$ 0	\$ 0		
FD	185	\$ 0	\$ 0	\$ 0	\$ 0	\$ 10	\$ 0		
UTL	185	\$ 0	\$ 0	\$ 0	\$ 0	\$ 20	\$ 0		
ROW	185	\$ 0	\$ 0	\$ 0	\$ 0	\$ 20	\$ 0		
CON	185	\$ 0	\$ 0	\$ 0	\$ 0	\$ 150	\$ 0		
		\$ 0	\$ 0	\$ 0	\$ 50	\$ 200	\$ 0		
	Total FY 2019-2022 Cost \$ 50								

Bradford

110242

MPMS #:110242

Municipality: Wilmot (Twp)

Title:SR 2009 over Trib to Foster Branch

Route:2009

Section:015

A/Q Status:

Improvement Type: Bridge Replacement

Exempt Code:

Est. Let Date: 09/05/2024

Actual Let Date:

Geographic Limits: SR 2009 (Ambrosius Road) over Trib to Foster Branch, Wilmot Twp

Narrative: Bridge replacement on S.R. 2009 (Ambrosius Road) over Trib to Foster Branch in Wilmot Township, Bradford County

TIP Program Years (\$000)											
Phase Fund 2019 2020 2021 2022 2nd 4 Years 3rd 4 Years											
PE	185	\$ 0	\$0	\$ 0	\$ 50	\$ 0	\$ 0				
FD	185	\$ 0	\$ 0	\$0	\$ 0	\$ 10	\$ 0				
UTL	185	\$ 0	\$ 0	\$0	\$ 0	\$ 20	\$ 0				
ROW	185	\$0	\$ 0	\$0	\$ 0	\$ 20	\$ 0				
CON	185	\$ 0	\$ 0	\$0	\$ 0	\$ 150	\$ 0				
		\$ 0	\$ 0	\$0	\$ 50	\$ 200	\$ 0				
Total FY 2019-2022 Cost \$ 50											

110324

MPMS #:110324

Municipality:

Title:20-21 RPM Contract

Route:

Section:

A/Q Status:

NTIER

Improvement Type:Reflective Pavement

Markers

Exempt Code:

Est. Let Date:01/07/2021

Actual Let Date:

Geographic Limits: Various Routes in the NTIER Region, Bradford, Sullivan, and Tioga Counties

Narrative: Region wide RPM Contract on Various Routes in the NTIER Region in Bradford, Sullivan, and Tioga Counties

TIP Program Years (\$000)											
Phase	Fund	2019	2020	2021	2022	2nd 4 Years	3rd 4 Years				
CON	581	\$ 0	\$ 0	\$ 30	\$ 0	\$ 0	\$ 0				
		\$ 0	\$0	\$ 30	\$ 0	\$ 0	\$ 0				
	Total FY 2019-2022 Cost \$ 30										

Bradford

110325

MPMS #:110325

Municipality:

Exempt Code:

Title:21-22RPM Contract

Route:

Section:

A/Q Status:

NTIER

Improvement Type: Reflective Pavement

Markers

Est. Let Date: 01/06/2022

Actual Let Date:

Geographic Limits: Various Routes in the NTIER Region, Bradford, Sullivan, and Tioga Counties

Narrative: Region wide RPM Contract on Various Routes in the NTIER Region in Bradford, Sullivan, and Tioga Counties

	TIP Program Years (\$000)											
Phase	Fund	2019	2020	2021	2022	2nd 4 Years	3rd 4 Years					
CON	581	\$0	\$0	\$ 0	\$ 30	\$ 0	\$ 0					
		\$ 0	\$ 0	\$ 0	\$ 30	\$ 0	\$ 0					
	Total FY 2019-2022 Cost \$ 30											

Sullivan

6930

MPMS #:6930

Municipality:Fox (Twp)

Title:SR 154 ovr Hoagland

Route: 154

Section:065

A/Q Status:

Brnch

Improvement Type: Bridge Replacement

Est. Let Date: 06/07/2018

Exempt Code: Actual Let Date:

Geographic Limits: PA 154 over Hoagland Branch, Fox Township

Narrative: Bridge replacement on PA 154 over Hoagland Branch in Fox Township, Sullivan County.

TIP Program Years (\$000)											
Phase	Fund	2019	2020	2021	2022	2nd 4 Years	3rd 4 Years				
CON	185	\$ 700	\$0	\$0	\$ 0	\$ 0	\$ 0				
		\$ 700	\$0	\$ 0	\$ 0	\$ 0	\$ 0				
	Total FY 2019-2022 Cost \$ 700										

Sullivan

6963

MPMS #:6963

Municipality: Elkland (Twp)

Title:SR154 ov Kings Creek

Route: 154

Section:066

A/Q Status:

Improvement Type: Bridge Replacement

Exempt Code:

Est. Let Date: 12/13/2018

Actual Let Date:

Geographic Limits: PA 154 over Kings Creek, Elkland Township

Narrative: Bridge replacement on PA 154 over Kings Creek in Elkland Township, Sullivan County.

`					1.							
	TIP Program Years (\$000)											
Phas	e Fund	2019	2020	2021	2022	2nd 4 Years	3rd 4 Years					
UTI	185	\$ 35	\$0	\$0	\$ 0	\$0	\$ 0					
CON	N 185	\$ 50	\$ 100	\$0	\$ 0	\$0	\$ 0					
		\$ 85	\$ 100	\$0	\$ 0	\$0	\$ 0					
	Total FY 2019-2022 Cost \$ 185											

7006

MPMS #:7006

Municipality: Hillsgrove (Twp)

Title:SR 87 over Dry Run

Route:87

Section:128

A/Q Status:

Improvement Type: Bridge Improvement

Est. Let Date: 01/12/2023 Actual Let Date:

Geographic Limits: SR 87 over Dry Run, Hillsgrove Township, Sullivan County

Narrative: Bridge rehabilitation on SR 87 over Dry Run in Hillsgrove Township, Sullivan County

Exempt Code:

TIP Program Years (\$000)											
Phase	Fund	2019	2020	2021	2022	2nd 4 Years	3rd 4 Years				
PE	185	\$ 0	\$ 25	\$ 15	\$ 0	\$0	\$ 0				
FD	185	\$ 0	\$0	\$0	\$ 10	\$0	\$ 0				
CON	NHPP	\$0	\$0	\$0	\$ 0	\$ 400	\$ 0				
		\$0	\$ 25	\$ 15	\$ 10	\$ 400	\$ 0				
	Total FY 2019-2022 Cost \$ 50										

A/Q Status:

Sullivan

7007

MPMS #:7007

Municipality: Hillsgrove (Twp)

Title:SR 87 over Slab Run

Route:87

Improvement Type:Bridge Improvement

Exempt Code:

Est. Let Date: 01/12/2023

Actual Let Date:

Geographic Limits: SR 87 over Slab Run in Hillsgrove Township, Sullivan County

Narrative: Bridge rehabilitation on S.R. 87 over Slab Run in Hillsgrove Township, Sullivan County

	TIP Program Years (\$000)											
Phase	Fund	2019	2020	2021	2022	2nd 4 Years	3rd 4 Years					
PE	185	\$0	\$ 25	\$ 15	\$ 0	\$0	\$ 0					
FD	185	\$0	\$0	\$0	\$ 10	\$0	\$ 0					
CON	NHPP	\$0	\$0	\$0	\$ 0	\$ 400	\$ 0					
		\$0	\$ 25	\$ 15	\$ 10	\$ 400	\$ 0					
Total FY 2019-2022 Cost \$ 50												

7030

MPMS #:7030

Municipality: Davidson (Twp)

Title:Lycoming Co to Sonestown

Route:220

Section:197

Section:127

A/Q Status:

Improvement Type: Reconstruct

Est. Let Date: 01/01/2023

Exempt Code: Actual Let Date:

Geographic Limits: US 220 from Lycoming County Line to Sonestown, Davidson Township,

Narrative: Resurface S.R. 220 from Lycoming County Line to Sonestown in Davidson Township, Sullivan County

	TIP Program Years (\$000)										
Phase	Fund	2019	2020	2021	2022	2nd 4 Years	3rd 4 Years				
FD	581	\$ 0	\$0	\$0	\$ 25	\$0	\$0				
CON	581	\$ 0	\$0	\$0	\$ 0	\$ 2,645	\$0				
		\$ 0	\$0	\$0	\$ 25	\$ 2,645	\$0				
	Total FY 2019-2022 Cost \$ 25										

Sullivan

67747

MPMS #:67747 Municipality:Elkland (Twp)

Title:T-424 over Elk Creek Route: Section:RBR A/Q Status:

Improvement Type:Bridge Replacement Exempt Code:
Est. Let Date:01/07/2021 Actual Let Date:

Geographic Limits: McCarty Ridge Road (T-424) over Tributary to Elk Creek, Elkland Township, Sullivan County

Narrative: Bridge replacement on McCarty Ridge Road (T-424) over Tributary to Elk Creek in Elkland Township, Sullivan County

	TIP Program Years (\$000)										
Phase	Fund	2019	2020	2021	2022	2nd 4 Years	3rd 4 Years				
CON	183	\$ 0	\$0	\$ 200	\$ 200	\$ 0	\$ 0				
CON	LOC	\$ 0	\$ 0	\$ 50	\$ 50	\$ 0	\$ 0				
		\$ 0	\$ 0	\$ 250	\$ 250	\$ 0	\$ 0				
	Total FY 2019-2022 Cost \$ 500										

78938

MPMS #:78938 Municipality:Hillsgrove (Twp)

Title:SR87 ov Kettle Creek Route:87 Section:130 A/Q Status:

Improvement Type:Bridge Rehabilitation Exempt Code:
Est. Let Date:01/16/2025 Actual Let Date:

Geographic Limits: SR 87 over Kettle Creek, Hillsgrove Township, Sullivan County, BMS - 56 0087 0050 1446

Narrative: Bridge rehabilitation on S.R. 87 over Kettle Creek in Hillsgrove Township, Sullivan County

	TIP Program Years (\$000)										
Phase	Fund	2019	2020	2021	2022	2nd 4 Years	3rd 4 Years				
PE	185	\$0	\$ 15	\$ 5	\$ 0	\$ 0	\$ 0				
FD	185	\$0	\$0	\$0	\$ 10	\$0	\$ 0				
CON	NHPP	\$0	\$0	\$0	\$ 0	\$ 200	\$ 0				
		\$0	\$ 15	\$ 5	\$ 10	\$ 200	\$ 0				
Total FY 2019-2022 Cost \$ 30											

Sullivan

90005

MPMS #:90005 Municipality:Cherry (Twp)

Title:SR 487 over Birch Creek Route:487 Section:063 A/Q Status:

Improvement Type:Bridge Replacement Exempt Code:
Est. Let Date: 11/09/2021 Actual Let Date:

Geographic Limits: SR 487 over Birch Creek,, Cherry (Twp),, , BMS# 56 0487 0310 1010

Narrative: Bridge replacement on S.R. 487 over Birch Creek in Cherry Township, Sullivan County.

TIP Program Years (\$000)											
Phase Fund 2019 2020 2021 2022 2nd 4 Years 3rd 4 Year											
PE	185	\$ 20	\$0	\$ 0	\$0	\$ 0	\$ 0				
FD	185	\$ 0	\$0	\$ 20	\$ 0	\$ 0	\$ 0				
UTL	185	\$ 0	\$ 0	\$ 0	\$ 20	\$0	\$ 0				
ROW	185	\$ 0	\$ 0	\$ 20	\$ 0	\$0	\$ 0				
CON	STP	\$ 0	\$ 0	\$ 0	\$ 977	\$ 253	\$ 0				
CON	185	\$ 0	\$ 0	\$ 0	\$ 0	\$ 647	\$ 0				
		\$ 20	\$ 0	\$ 40	\$ 997	\$ 900	\$ 0				
Total FY 2019-2022 Cost \$ 1,057											

93017

MPMS #:93017 Municipality: Cherry (Twp)

Title:US 220 Climbing Lane Route:220 Section:121 A/Q Status:

Improvement Type: Reconstruct Exempt Code:
Est. Let Date: 01/12/2023 Actual Let Date:

Geographic Limits: US 220 from Dushore Boro. to Bradford County, Cherry (Twp), Dushore Borough, , SEG/OFF 0560/0000 to 0570/2419

Narrative: Widen the roadway on S.R. 220 from Dushore Borough line to Bradford County in Cherry Township and Dushore

Borough, Sullivan County.

	TIP Program Years (\$000)											
Phase	Fund	2019	2020	2021	2022	2nd 4 Years	3rd 4 Years					
PE	581	\$ 300	\$ 400	\$0	\$0	\$ 0	\$ 0					
FD	581	\$0	\$ 0	\$ 175	\$ 475	\$0	\$ 0					
UTL	581	\$0	\$ 0	\$0	\$ 0	\$ 1,000	\$ 0					
ROW	581	\$0	\$ 0	\$ 175	\$ 475	\$0	\$ 0					
CON	NHPP	\$0	\$ 0	\$ 0	\$ 0	\$ 900	\$ 0					
CON	581	\$0	\$ 0	\$ 0	\$ 0	\$ 13,100	\$ 0					
		\$ 300	\$ 400	\$ 350	\$ 950	\$ 15,000	\$ 0					
		Total FY 2019	-2022 Cost \$	2,000								

Sullivan

96679

MPMS #:96679 Municipality:Forks (Twp)

Title:SR 154 Soil Slide Repair Route:154 Section:63S A/Q Status:

Improvement Type: Slides Correction Exempt Code:
Est. Let Date: 08/22/2019 Actual Let Date:

Geographic Limits: SR 154 north of SR 3009 (World's End Road), Forks Township, Segment 0160/0000 to 0160/1000

Narrative: Soil Slide Repair on PA 154 North of SR 3009 (World's End Road) at World's End State Park in Forks Township,

Sullivan County.

	TIP Program Years (\$000)										
Phase	Fund	2019	2020	2021	2022	2nd 4 Years	3rd 4 Years				
CON	581	\$ 450	\$ 1,050	\$0	\$ 0	\$ 0	\$ 0				
		\$ 450	\$ 1,050	\$ 0	\$ 0	\$ 0	\$ 0				
		Total FY 2019	-2022 Cost \$	1,500							

97568

MPMS #:97568 Municipality: Davidson (Twp)

Title:SR2002 ov Long Brook Route:2002 Section:021 A/Q Status:

Improvement Type: Bridge Replacement Exempt Code:
Est. Let Date: 09/01/2020 Actual Let Date:

Geographic Limits: State Route 2002 (Nordmont Road) over Long Brook, Davidson Township, Sullivan County

Narrative: Bridge replacement on State Route 2002 (Nordmont Road) over Long Brook in Davidson Township, Sullivan County

TIP Program Years (\$000)										
Phase	Fund	2019	2020	2021	2022	2nd 4 Years	3rd 4 Years			
UTL	185	\$ 25	\$0	\$0	\$ 0	\$0	\$ 0			
CON	185	\$ 50	\$ 100	\$0	\$ 0	\$0	\$ 0			
		\$ 75	\$ 100	\$0	\$ 0	\$0	\$ 0			
Total FY 2019-2022 Cost \$ 175										

Sullivan

99103

MPMS #:99103 Municipality:Forks (Twp)

Title:Scar Run to Loyalsock Route:87 Section:113 A/Q Status:

Crk

Improvement Type: Resurface Exempt Code:
Est. Let Date: 01/13/2022 Actual Let Date:

Geographic Limits: SR 87 from Scar Run to Loyalsock Creek,, Forks Twp. & Forksville Boro.

Narrative: Resurface Roadway on S.R. 87 from Scar Run to Loyalsock Creek, Forks Township and Forksville Borough, Sullivan

County

	TIP Program Years (\$000)										
Phase	Fund	2019	2020	2021	2022	2nd 4 Years	3rd 4 Years				
FD	581	\$0	\$0	\$ 10	\$0	\$ 0	\$ 0				
		\$0	\$0	\$ 10	\$ 0	\$ 0	\$ 0				
	Total FY 2019-2022 Cost \$ 10										

99105

MPMS #:99105 Municipality: Cherry (Twp)

Title:US220 over Payne Run Route:220 Section:177 A/Q Status:

Improvement Type:Bridge Replacement Exempt Code:
Est. Let Date: 11/29/2018 Actual Let Date:

Geographic Limits: US 220 over Payne Run, Cherry Township, BMS 56022005101047

Narrative: Bridge replacement on US 220 over Payne Run in Cherry Township, Sullivan County.

	TIP Program Years (\$000)										
Phase	Fund	2019	2020	2021	2022	2nd 4 Years	3rd 4 Years				
CON	STP	\$ 644	\$ 838	\$0	\$ 0	\$ 0	\$ 0				
		\$ 644	\$ 838	\$ 0	\$ 0	\$ 0	\$ 0				
	Total FY 2019-2022 Cost \$ 1,482										

Sullivan

99108

MPMS #:99108

Municipality: Hillsgrove (Twp)

Title:Splash Dam Rd to Scar

Route:87

Section:124

A/Q Status:

Run

Improvement Type: Resurface

Exempt Code:

Est. Let Date: 01/07/2021

Actual Let Date:

Geographic Limits: SR 87 from Splash Dam Rd to Scar Run,, Hillsgrove & Forks Twps.

Narrative: Resurface Roadway on S.R. 87 from Splash Dam Rd to Scar Run, Hillsgrove & Forks Townships, Sullivan County.

TIP Program Years (\$000)											
Phase	Fund	2019	2020	2021	2022	2nd 4 Years	3rd 4 Years				
CON	581	\$ 0	\$0	\$ 200	\$ 0	\$ 0	\$ 0				
		\$ 0	\$0	\$ 200	\$ 0	\$ 0	\$ 0				
Total FY 2019-2022 Cost \$ 200											

99110

MPMS #:99110

Municipality: Hillsgrove (Twp)

Title:Lylsck Crk to Splsh Dm

Route:87

Section:125

A/Q Status:

Rd

Improvement Type: Resurface

Exempt Code:

Est. Let Date: 01/07/2021

Actual Let Date:

Geographic Limits: SR 87 from Loyalsock Creek to Splash Dam Road,, Hillsgrove Twp

Narrative: Resurface Roadway on S.R. 87 from Loyalsock Creek to Splash Dam Road in Hillsgrove Township, Sullivan County.

			TIP Progr	am Years (\$000)			
Phase	Fund	2019	2020	2021	2022	2nd 4 Years	3rd 4 Years
CON	581	\$0	\$0	\$ 200	\$ 0	\$ 0	\$ 0
		\$0	\$0	\$ 200	\$ 0	\$ 0	\$ 0
		Total FY 2019	-2022 Cost \$	200			

Sullivan

99117

MPMS #:99117

Municipality: Cherry (Twp)

Title: Maple Leaf to Bradford

Route:220

Section:207

A/Q Status:

Co

Improvement Type: Resurface

Exempt Code:

Est. Let Date: 01/01/2023

Actual Let Date:

Geographic Limits: SR 220 from Maple Leaf to Bradford Co. Line,, Cherry Twp.

Narrative: Resurface Roadway on S.R. 220 from Maple Leaf to Bradford County Line in Cherry Township, Sullivan County

	TIP Program Years (\$000)										
Phase	Fund	2019	2020	2021	2022	2nd 4 Years	3rd 4 Years				
FD	581	\$ 0	\$0	\$0	\$ 10	\$ 0	\$ 0				
		\$ 0	\$0	\$ 0	\$ 10	\$ 0	\$ 0				
	Total FY 2019-2022 Cost \$ 10										

99220

MPMS #:99220

Municipality:Laporte (Boro)

Title:Spring St to US 220

Route:42

Section:096

A/Q Status:

Improvement Type: Resurface

Exempt Code:

Est. Let Date:01/16/2020

Actual Let Date:

Geographic Limits: SR 42 from Spring St to US 220,, Laporte Boro

Narrative: Resurface Roadway on S.R. 42 from Spring Street to S.R. 220 in Laporte Borough

TIP Program Years (\$000)											
Phase	Fund	2019	2020	2021	2022	2nd 4 Years	3rd 4 Years				
FD	581	\$ 10	\$0	\$ 0	\$ 0	\$ 0	\$ 0				
		\$ 10	\$0	\$0	\$ 0	\$ 0	\$ 0				
	Total FY 2019-2022 Cost \$ 10										

Sullivan

99275

MPMS #:99275

Municipality: Dushore (Boro)

Title:SR220 over Marsh Creek

Route:220

Section:214

A/Q Status:

Improvement Type: Bridge Improvement Est. Let Date: 01/16/2025

Exempt Code: Actual Let Date:

Geographic Limits: PA 220 over Marsh Creek, Dushore Borough

Narrative: Bridge replacement on S.R. 220 over Marsh Creek in Dushore Borough, Sullivan County

	TIP Program Years (\$000)										
Phase	Fund	2019	2020	2021	2022	2nd 4 Years	3rd 4 Years				
PE	185	\$ 0	\$ 50	\$ 100	\$0	\$0	\$ 0				
FD	185	\$ 0	\$0	\$0	\$ 100	\$0	\$ 0				
UTL	185	\$ 0	\$0	\$0	\$ 20	\$0	\$ 0				
ROW	185	\$ 0	\$ 0	\$ 0	\$ 20	\$0	\$ 0				
		\$ 0	\$ 50	\$ 100	\$ 140	\$0	\$ 0				
	Total FY 2019-2022 Cost \$ 290										

99363

MPMS #:99363

Municipality:Fox (Twp)

Title:SR4006ovPorterCreek

Route:4006

Section:013

A/Q Status:

Improvement Type:Bridge Replacement **Est. Let Date:**09/01/2020

Exempt Code: Actual Let Date:

Geographic Limits: State Route 4006 (Ellis Road) over Porter Creek, Fox Township

Narrative: Bridge replacement on State Route 4006 (Ellis Road) over Porter Creek in Fox Township, Sullivan County.

	TIP Program Years (\$000)										
Phase	Fund	2019	2020	2021	2022	2nd 4 Years	3rd 4 Years				
FD	185	\$0	\$ 10	\$0	\$ 0	\$ 0	\$ 0				
UTL	185	\$0	\$0	\$ 20	\$ 0	\$ 0	\$ 0				
ROW	185	\$0	\$ 20	\$0	\$ 0	\$ 0	\$ 0				
CON	185	\$0	\$0	\$ 150	\$ 0	\$0	\$ 0				
		\$0	\$ 30	\$ 170	\$ 0	\$ 0	\$ 0				
	Total FY 2019-2022 Cost \$ 200										

Sullivan

99382

MPMS #:99382

Municipality:Laporte (Twp)

Title:Shanerburg Rd to SR

Route: 154

Section:077

A/Q Status:

3009

Improvement Type: Resurface

Exempt Code:

Est. Let Date: 01/16/2020

Actual Let Date:

Geographic Limits: Shanerburg Road to SR 3009 (Double Run Road), Shrewsburg & Forks Townships,

Narrative: Resurface S.R. 154 from Shanerburg Road to S.R. 3009 (Double Run Road) in Shrewsbury and Forks Townships,

Sullivan County.

	TIP Program Years (\$000)										
Phase	Fund	2019	2020	2021	2022	2nd 4 Years	3rd 4 Years				
CON	581	\$0	\$0	\$ 0	\$ 400	\$ 505	\$ 0				
		\$0	\$0	\$0	\$ 400	\$ 505	\$ 0				
	Total FY 2019-2022 Cost \$ 400										

99423

MPMS #:99423

Municipality:Laporte (Twp)

Title:OldRt220 to SR42

Route:220

Section:198

A/Q Status:

Improvement Type: Resurface

Est. Let Date: 01/07/2021 Actual Let Date:

Geographic Limits: US 220 from Old Route 220 to 0.25 miles South of PA 42, Laporte Township and Laporte Borough,

Exempt Code:

Narrative: Resurface S.R. 220 from Old Route 220 to 0.25 miles South of S.R 42 in Laporte Township and Laporte Borough,

Sullivan County

	TIP Program Years (\$000)										
Phase	Fund	2019	2020	2021	2022	2nd 4 Years	3rd 4 Years				
FD	581	\$ 20	\$0	\$0	\$ 0	\$ 0	\$0				
CON	581	\$0	\$0	\$ 300	\$ 2,000	\$0	\$0				
		\$ 20	\$0	\$ 300	\$ 2,000	\$0	\$0				
	Total FY 2019-2022 Cost \$ 2,320										

Sullivan

99447

MPMS #:99447

Municipality: Eagles Mere (Boro)

Title:Lakewood Ave to Spring

Route:42

Section:094

A/Q Status:

St

Improvement Type: Resurface

Exempt Code:

Est. Let Date: 01/06/2022

Actual Let Date:

Geographic Limits:PA 42 from Lakewood Avenue to Spring Street , Eagles Mere and Laporte Boroughs and Shrewsbury and Laporte

Townships,

Narrative: Resurface PA 42 from Lakewood Avenue to Spring Street in Eagles Mere & Laporte Boroughs and Shrewsbury &

Laporte Townships, Sullivan County.

	TIP Program Years (\$000)											
Phase	Fund	2019	2020	2021	2022	2nd 4 Years	3rd 4 Years					
PE	581	\$0	\$ 75	\$0	\$ 0	\$ 0	\$0					
FD	581	\$0	\$0	\$ 75	\$ 0	\$0	\$0					
CON	581	\$0	\$0	\$ 0	\$ 1,104	\$ 3,266	\$0					
		\$0	\$ 75	\$ 75	\$ 1,104	\$ 3,266	\$0					
	Total FY 2019-2022 Cost \$ 1,254											

101276

MPMS #:101276

Municipality:Laporte (Twp)

Title:US220 to Shanerburg Rd

Route: 154

Section:078

A/Q Status:

Improvement Type: Resurface

Exempt Code:

Est. Let Date: 07/01/2019

Actual Let Date:

Geographic Limits: State Route 154 from US 220 to Shanerburg Road, Laporte Township,

Narrative: Resurface S.R. 154 from S.R. 220 to Shanerburg Road in Laporte Township, Sullivan County.

	TIP Program Years (\$000)											
Phase	Fund	2019	2020	2021	2022	2nd 4 Years	3rd 4 Years					
CON	581	\$ 200	\$ 650	\$ 0	\$ 0	\$ 0	\$ 0					
		\$ 200	\$ 650	\$ 0	\$ 0	\$ 0	\$ 0					
	Total FY 2019-2022 Cost \$ 850											

Sullivan

107731

MPMS #:107731 Municipality:Forksville (Boro)

Title:SR 87 over Loyalsock Route:87 Section:117 A/Q Status:

Creek Gravel Bar

Improvement Type:Bridge Improvement Exempt Code:
Est. Let Date:09/01/2020 Actual Let Date:

Geographic Limits: SR 87 over Loyalsock Creek, Forksville Borough

Narrative: Bridge cleanout on SR 87 over Loyalsock Creek in Forksville Borough, Sullivan County

	TIP Program Years (\$000)											
Phase	Fund	2019	2020	2021	2022	2nd 4 Years	3rd 4 Years					
PE	185	\$ 15	\$0	\$ 0	\$0	\$0	\$ 0					
FD	185	\$ 0	\$ 5	\$ 0	\$ 0	\$0	\$ 0					
ROW	185	\$ 0	\$ 10	\$ 0	\$ 0	\$0	\$ 0					
CON	185	\$ 0	\$ 0	\$ 100	\$ 100	\$0	\$ 0					
		\$ 15	\$ 15	\$ 100	\$ 100	\$0	\$ 0					
Total FY 2019-2022 Cost \$ 230												

110166

MPMS #:110166 Municipality:Forks (Twp)

Title:SR 87 over Little Route:87 Section:129 A/Q Status:

Loyalsock Creek

Improvement Type:Bridge Improvement

Est. Let Date: 01/09/2025 Actual Let Date:

Geographic Limits: SR 87 over Little Loyalsock Creek, Forks Township, Sullivan County

Narrative: Bridge rehabilitation on SR 87 over Little Loyalsock Creek in Forks Township, Sullivan County

Exempt Code:

			TIP Progra	am Years (\$000)			
Phase	Fund	2019	2020	2021	2022	2nd 4 Years	3rd 4 Years
PE	185	\$ 0	\$0	\$ 0	\$ 115	\$ 85	\$ 0
FD	185	\$ 0	\$ 0	\$ 0	\$ 0	\$ 100	\$ 0
UTL	185	\$0	\$ 0	\$0	\$ 0	\$ 20	\$ 0
ROW	185	\$ 0	\$ 0	\$ 0	\$ 0	\$ 20	\$ 0
CON	NHPP	\$0	\$ 0	\$0	\$ 0	\$ 1,500	\$ 0
CON	STP	\$0	\$ 0	\$0	\$ 0	\$0	\$ 700
		\$0	\$ 0	\$0	\$ 115	\$ 1,725	\$ 700
		Total FY 2019-	-2022 Cost \$	115			

Sullivan

110188

MPMS #:110188 Municipality:Shrewsbury (Twp)

Title:SR 3001 over Spring Run Route:3001 Section:016 A/Q Status:

Improvement Type:Bridge Improvement Exempt Code:
Est. Let Date:01/06/2022 Actual Let Date:

Geographic Limits: SR 3001 (Edkin Hill Road) over Spring Run, Shrewsbury Township, Sullivan County

Narrative: Bridge replacement on S.R. 3001 (Edkin Hill Road) over Spring Run in Shrewsbury Township, Sullivan County

	TIP Program Years (\$000)										
Phase	Fund	2019	2020	2021	2022	2nd 4 Years	3rd 4 Years				
PE	185	\$ 25	\$ 25	\$0	\$ 0	\$0	\$ 0				
FD	185	\$ 0	\$0	\$ 10	\$ 0	\$0	\$ 0				
UTL	185	\$0	\$0	\$ 20	\$ 0	\$0	\$ 0				
ROW	185	\$ 0	\$0	\$ 20	\$ 0	\$0	\$ 0				
CON	185	\$ 0	\$0	\$0	\$ 75	\$ 75	\$ 0				
		\$ 25	\$ 25	\$ 50	\$ 75	\$ 75	\$ 0				
Total FY 2019-2022 Cost \$ 175											

110235

MPMS #:110235 Municipality:Fox (Twp)

Title:SR 4005 over Tributary Route:4005 Section:012 A/Q Status:

to Hoagland Branch

Improvement Type:Bridge Improvement Exempt Code:

Est. Let Date: 01/12/2023 Actual Let Date:

Geographic Limits: SR 4005 (Middle Road) over Tributary of Hoagland Branch, Fox Township

Narrative: Bridge replacement on S.R. 4005 (Middle Road) over Tributary of Hoagland Branch in Fox Township, Sullivan County

U	1		`	,	, ,		1			
	TIP Program Years (\$000)									
Phase	Fund	2019	2020	2021	2022	2nd 4 Years	3rd 4 Years			
PE	185	\$ 0	\$ 25	\$ 25	\$ 0	\$ 0	\$ 0			
FD	185	\$0	\$0	\$0	\$ 10	\$0	\$ 0			
UTL	185	\$0	\$0	\$0	\$ 20	\$0	\$ 0			
ROW	185	\$0	\$ 0	\$0	\$ 20	\$0	\$ 0			
CON	185	\$ 0	\$ 0	\$0	\$ 0	\$ 150	\$ 0			
		\$0	\$ 25	\$ 25	\$ 50	\$ 150	\$ 0			
	Total FY 2019-2022 Cost \$ 100									

Sullivan

110239

MPMS #:110239

Municipality: Cherry (Twp)

Title:T-441 Cherry Township

Route:

Section:RBR

A/Q Status:

Improvement Type:Bridge Replacement **Est. Let Date:**01/07/2021

Exempt Code: Actual Let Date:

Geographic Limits: T-441 Cherry Township

Narrative: Bridge replacement on T-441 in Cherry Township, Sullivan County

	TIP Program Years (\$000)										
Phase	Fund	2019	2020	2021	2022	2nd 4 Years	3rd 4 Years				
CON	183	\$ 0	\$ 0	\$ 260	\$ 260	\$ 0	\$ 0				
CON	LOC	\$0	\$ 0	\$ 65	\$ 65	\$ 0	\$ 0				
		\$0	\$ 0	\$ 325	\$ 325	\$ 0	\$ 0				
	Total FY 2019-2022 Cost \$ 650										

110240

MPMS #:110240

Municipality: Cherry (Twp)

Title:SR4020 over Lick Creek

Route:4020

Section:014

A/Q Status:

Improvement Type: Bridge Improvement

Est. Let Date: 01/11/2024

Exempt Code: Actual Let Date:

Geographic Limits: SR 4020 (Drake Road) over Lick Creek, Cherry Township, Sullivan County

Narrative: Bridge Replacement on S.R. 4020 (Drake Road) over Lick Creek in Cherry Township, Sullivan County

	TIP Program Years (\$000)										
Phase	Fund	2019	2020	2021	2022	2nd 4 Years	3rd 4 Years				
PE	185	\$ 0	\$0	\$ 50	\$0	\$ 0	\$ 0				
FD	185	\$ 0	\$ 0	\$ 0	\$ 0	\$ 10	\$ 0				
UTL	185	\$ 0	\$ 0	\$ 0	\$ 0	\$ 20	\$ 0				
ROW	185	\$0	\$ 0	\$ 0	\$ 0	\$ 20	\$ 0				
CON	185	\$ 0	\$ 0	\$ 0	\$ 0	\$ 150	\$ 0				
		\$0	\$ 0	\$ 50	\$ 0	\$ 200	\$ 0				
	Total FY 2019-2022 Cost \$ 50										

Sullivan

110243

MPMS #:110243

Municipality: Cherry (Twp) **Route:**1006

Title:SR1006 over Trib to

Birch Creek

Section:036

A/Q Status:

Improvement Type:Bridge Improvement

Exempt Code:

Est. Let Date: 01/09/2025

Actual Let Date:

Geographic Limits: SR1006 over Trib to Birch Creek, Cherry Township, Sullivan County

Narrative: Bridge replacement on S.R. 1006 (Old Bernice Road) over Trib to Birch Creek in Cherry Township, Sullivan County

	TIP Program Years (\$000)											
Phase	Fund	2019	2020	2021	2022	2nd 4 Years	3rd 4 Years					
PE	185	\$ 0	\$ 0	\$ 0	\$ 50	\$0	\$ 0					
FD	185	\$ 0	\$ 0	\$0	\$ 0	\$ 10	\$ 0					
UTL	185	\$ 0	\$ 0	\$0	\$ 0	\$ 20	\$ 0					
ROW	185	\$ 0	\$ 0	\$0	\$ 0	\$ 20	\$ 0					
CON	185	\$ 0	\$ 0	\$ 0	\$ 0	\$ 150	\$ 0					
		\$ 0	\$ 0	\$0	\$ 50	\$ 200	\$ 0					
	Total FY 2019-2022 Cost \$ 50											

Susquehanna

9462

MPMS #:9462

Municipality: Jessup (Twp)

Title:SR 3029 over East

Route: 3029

Section:10S

A/Q Status:

Improvement Type: Bridge Replacement

Branch Wyalusing Creek

Exempt Code:

Est. Let Date: 10/07/2021

Actual Let Date:

Geographic Limits: Susquehanna County, Jessup Township, State Route 3029 (Forest Lake Road)

Narrative: Bridge replacement on State Route 3029 (Forest Lake Road) over Wyalusing Creek in Jessup Township, Susquehanna

County.

	TIP Program Years (\$000)											
Phase	Fund	2019	2020	2021	2022	2nd 4 Years	3rd 4 Years					
FD	BOF	\$ 0	\$ 260	\$0	\$ 0	\$ 0	\$ 0					
FD	185	\$ 0	\$ 40	\$0	\$ 0	\$0	\$ 0					
CON	BOF	\$ 0	\$ 0	\$ 0	\$ 600	\$ 600	\$ 0					
CON	185	\$ 0	\$0	\$ 0	\$ 150	\$ 150	\$ 0					
		\$ 0	\$ 300	\$ 0	\$ 750	\$ 750	\$ 0					
Total FY 2019-2022 Cost \$ 1,050												

Susquehanna

9525

MPMS #:9525

Municipality: New Milford (Boro)

Title:Meylert Creek Bridge **Route:**1016

Section:571 A/Q Status: Exempt

Improvement Type:Bridge Rehabilitation Exempt Code: Widen narw. pave. or recon brdgs (No addtl lanes)

Est. Let Date: 07/12/2018 **Actual Let Date:**

Geographic Limits: Susquehanna County, New Milford Borough, State Route 1016 (Montrose Street)

Narrative: Bridge rehabilitation on State Route 1016 (Montrose Street) over Meylert Creek in New Milford Borough, Susquehanna

County.

	TIP Program Years (\$000)											
Phase	Fund	2019	2020	2021	2022	2nd 4 Years	3rd 4 Years					
CON	581	\$ 800	\$ 0	\$ 0	\$ 0	\$ 0	\$ 0					
		\$ 800	\$ 0	\$ 0	\$ 0	\$ 0	\$ 0					
	Total FY 2019-2022 Cost \$ 800											

9572

MPMS #:9572

Municipality: Oakland (Twp)

Title:SR 1010 over Lewis

Route:1010

Section:501

A/Q Status:

Creek

Improvement Type: Replace/Rehab

Est. Let Date:12/05/2019

Exempt Code: Actual Let Date:

Geographic Limits: Susquehanna County, Oakland Township, State Route 1010 (Harmony Road)

Narrative: Bridge rehabilitation/replacement on State Route 1010 (Harmony Road) over Lewis Creek in Oakland Township,

Susquehanna County.

	TIP Program Years (\$000)											
Phase	Fund	2019	2020	2021	2022	2nd 4 Years	3rd 4 Years					
FD	BOF	\$ 280	\$0	\$0	\$ 0	\$0	\$ 0					
FD	185	\$ 70	\$0	\$0	\$ 0	\$0	\$ 0					
CON	185	\$0	\$ 1,300	\$0	\$ 0	\$0	\$ 0					
		\$ 350	\$ 1,300	\$0	\$ 0	\$0	\$ 0					
	Total FY 2019-2022 Cost \$ 1,650											

Susquehanna

9580

MPMS#:9580 Municipality: New Milford (Boro)

Title: New Milford RR Bridge **Route:**1016 Section:570 A/Q Status: Exempt

Improvement Type:Bridge Replacement Exempt Code: Widen narw. pave. or recon brdgs (No addtl lanes)

Est. Let Date: 07/12/2018 **Actual Let Date:**

Geographic Limits: Susquehanna County, New Milford Borough, State Route 1016 (Montrose Street)

Narrative: Bridge replacement on State Route 1016 (Montrose Street) over Norfolk Southern Railroad in New Milford Borough,

Susquehanna County.

	TIP Program Years (\$000)											
Phase	Fund	2019	2020	2021	2022	2nd 4 Years	3rd 4 Years					
CON	BOF	\$ 350	\$ 470	\$ 391	\$0	\$ 0	\$ 0					
CON	STP	\$ 756	\$ 100	\$0	\$ 0	\$0	\$ 0					
CON	185	\$ 277	\$ 143	\$ 98	\$ 0	\$0	\$ 0					
CON	581	\$ 527	\$ 889	\$0	\$ 0	\$0	\$ 0					
		\$ 1,910	\$ 1,602	\$ 489	\$ 0	\$0	\$ 0					
Total FY 2019-2022 Cost \$ 4,001												

9631

MPMS #:9631 Municipality: Harmony (Twp)

Title:SR 1007 over South **Route:**1007 Section:D51 A/Q Status:

Branch Canawacta Creek

Improvement Type: Replace/Rehab **Exempt Code:** Est. Let Date: 10/01/2026

Actual Let Date:

Geographic Limits: Susquehanna County, Harmony Township, State Route 1007 (Bear Swamp Road)

Narrative: Bridge rehabilitation/replacement on State Route 1007 (Bear Swamp Road) over South Branch of Canawacta Creek in

Harmony Township, Susquehanna County.

	TIP Program Years (\$000)										
Phase	Fund	2019	2020	2021	2022	2nd 4 Years	3rd 4 Years				
PE	581	\$0	\$0	\$0	\$ 75	\$0	\$0				
CON	185	\$0	\$0	\$0	\$ 0	\$0	\$ 1,250				
		\$0	\$0	\$0	\$ 75	\$0	\$ 1,250				
	Total FY 2019-2022 Cost \$ 75										

Susquehanna

9643

MPMS #:9643 Municipality: Gibson (Twp)

Title:SR 2036 over Rock Hill Route: 2036 Section: 570 A/Q Status:

Creek

Improvement Type: Bridge Replacement

Exempt Code:

Est. Let Date:10/05/2023

Actual Let Date:

Geographic Limits: Susquehanna County, Gibson Township, State Route 2036

Narrative: Bridge replacement on State Route 2036 over Rock Hill Creek in Gibson Township, Susquehanna County.

_												
ĺ		TIP Program Years (\$000)										
	Phase	Fund	2019	2020	2021	2022	2nd 4 Years	3rd 4 Years				
	PE	581	\$0	\$ 50	\$ 0	\$ 0	\$ 0	\$ 0				
	CON	185	\$0	\$0	\$0	\$ 0	\$ 445	\$ 0				
			\$0	\$ 50	\$0	\$ 0	\$ 445	\$ 0				
	Total FY 2019-2022 Cost \$ 50											
п												

9654

MPMS #:9654

Municipality:Lathrop (Twp)

Title:SR 2096 over Horton

Route:2096

Section:550

A/Q Status:

Creek

Improvement Type:Bridge Replacement

Exempt Code:

Est. Let Date: 10/09/2025

Actual Let Date:

Geographic Limits: Susquehanna County Lathrop Township, State Route 2096

Narrative: Bridge replacement on State Route 2096 over Horton Creek in Lathrop Township, Susquehanna County.

	TIP Program Years (\$000)										
Phase	Fund	2019	2020	2021	2022	2nd 4 Years	3rd 4 Years				
PE	581	\$ 0	\$0	\$ 75	\$0	\$0	\$ 0				
CON	BOF	\$0	\$0	\$0	\$ 0	\$ 800	\$ 0				
CON	185	\$ 0	\$0	\$ 0	\$ 0	\$ 200	\$ 0				
		\$ 0	\$0	\$ 75	\$ 0	\$ 1,000	\$ 0				
	Total FY 2019-2022 Cost \$ 75										

Susquehanna

9658

MPMS #:9658

Municipality:Lenox (Twp)

Title:SR 2021 over East

Route:2021

Section:550

A/Q Status:

Branch Tunkhannock Creek

Improvement Type:Bridge Rehabilitation

Exempt Code:

Est. Let Date: 01/17/2019

Actual Let Date:

Geographic Limits: Susquehanna County, Lenox Township, State Route 2021

Narrative: Bridge rehabilitation on State Route 2021 over East Branch Tunkhannock Creek in Lenox Township, Susquehanna

County.

	TIP Program Years (\$000)										
Phase	Fund	2019	2020	2021	2022	2nd 4 Years	3rd 4 Years				
CON	STP	\$ 720	\$0	\$ 0	\$ 0	\$ 0	\$ 0				
CON	185	\$ 180	\$0	\$0	\$ 0	\$ 0	\$ 0				
		\$ 900	\$0	\$0	\$ 0	\$ 0	\$ 0				
		Total FY 2019	-2022 Cost \$	900							

9668

MPMS #:9668

Municipality: Rush (Twp)

Title:SR 706 over Branch Wyalusing Creek

Route:706

Section:D54

A/Q Status:

Improvement Type: Replace/Rehab

Est. Let Date: 10/01/2022

Exempt Code:

Est. Let Date: 10/01/2022

1/2022 Actual Let Date:

Geographic Limits: Susquehanna County, Rush Township, State Route 706

Narrative: Bridge rehabilitation/replacement on State Route 706 over Branch of Wyalusing Creek in Rush Township, Susquehanna

County.

_											
			TIP Progra	am Years (\$000)							
Phase	Fund	2019	2020	2021	2022	2nd 4 Years	3rd 4 Years				
FD	185	\$0	\$ 300	\$0	\$ 0	\$0	\$ 0				
CON	STP	\$0	\$0	\$0	\$ 0	\$ 800	\$ 0				
CON	185	\$0	\$0	\$0	\$ 0	\$ 200	\$ 0				
		\$0	\$ 300	\$0	\$ 0	\$ 1,000	\$ 0				
	Total FY 2019-2022 Cost \$ 300										

Susquehanna

9698

MPMS #:9698

Municipality: Bridgewater (Twp)

Title:SR 29 over Branch of Wyalusing Creek

Route:29

Section:552

A/Q Status:

Improvement Type: Bridge Replacement

Exempt Code:

Est. Let Date: 11/11/2023

Actual Let Date:

Geographic Limits: Susquehanna County, Bridgewater Township, State Route 29 (Main Street)

Narrative: Bridge replacement on State Route 29 (Main Street) over Wyalusing Creek in Bridgewater Township, Susquehanna

County.

	TIP Program Years (\$000)											
Phase	Fund	2019	2020	2021	2022	2nd 4 Years	3rd 4 Years					
PE	581	\$0	\$0	\$ 75	\$ 0	\$0	\$ 0					
CON	581	\$0	\$ 0	\$ 0	\$ 0	\$ 500	\$ 0					
		\$0	\$ 0	\$ 75	\$ 0	\$ 500	\$ 0					
	Total FY 2019-2022 Cost \$ 75											

9699

MPMS #:9699

Municipality: Harford (Twp)

Title:SR 11 over East Branch

Route:11

Section:551

A/Q Status:

Martins Creek

Improvement Type: Bridge Replacement

Est. Let Date:10/06/2022

Exempt Code:

Actual Let Date:

Geographic Limits: Susquehanna County, Harford Township, State Route 11 (Lackawanna Trail)

Narrative: Bridge replacement on State Route 11 (Lackawanna Trail) over East Branch Martins Creek in Harford Township,

Susquehanna County.

TIP Program Years (\$000)										
Phase	Fund	2019	2020	2021	2022	2nd 4 Years	3rd 4 Years			
PE	581	\$0	\$ 50	\$ 0	\$ 0	\$0	\$0			
CON	581	\$0	\$0	\$ 0	\$ 0	\$ 750	\$0			
		\$0	\$ 50	\$ 0	\$ 0	\$ 750	\$0			
	Total FY 2019-2022 Cost \$ 50									

Susquehanna

9701

MPMS #:9701

Municipality: Franklin (Twp)

Title:SR 29 over Snake Creek

Route:29

Section:D50

A/Q Status:

Improvement Type: Bridge Replacement

Exempt Code:

Est. Let Date: 01/16/2025

Actual Let Date:

Geographic Limits: Susquehanna County, Franklin Township, State Route 29

Narrative: Bridge rehabilitation/replacement on State Route 29 over Tributary to Snake Creek in Franklin Township, Susquehanna

County.

	TIP Program Years (\$000)										
Phase	Fund	2019	2020	2021	2022	2nd 4 Years	3rd 4 Years				
PE	581	\$0	\$ 350	\$ 0	\$ 0	\$ 0	\$ 0				
CON	STP	\$ 0	\$0	\$ 0	\$ 0	\$ 750	\$ 0				
		\$0	\$ 350	\$ 0	\$ 0	\$ 750	\$ 0				
	Total FY 2019-2022 Cost \$ 350										

9704

MPMS #:9704

Municipality:Oakland (Twp)

Title:SR 92 over Hillborn

Route:92

Section:550

A/Q Status:

Creek

Improvement Type: Bridge Replacement

Exempt Code:

Est. Let Date: 10/10/2024

Actual Let Date:

Geographic Limits: Susquehanna County, Oakland Township, State Route 92 (River Street)

Narrative: Bridge replacement on State Route 92 (River Street) over Hillborn Creek in Oakland Township, Susquehanna County.

TIP Program Years (\$000)										
Phase	Fund	2019	2020	2021	2022	2nd 4 Years	3rd 4 Years			
PE	581	\$ 0	\$ 75	\$ 0	\$ 0	\$0	\$ 0			
CON	581	\$ 0	\$0	\$ 0	\$ 0	\$ 900	\$ 0			
		\$ 0	\$ 75	\$ 0	\$ 0	\$ 900	\$ 0			
	Total FY 2019-2022 Cost \$ 75									

Susquehanna

9707

MPMS #:9707

Municipality: Great Bend (Twp)

Title:SR 1033 over Tributary Susquehanna River

Route:1033

Section:553

A/Q Status:

Improvement Type: Replace/Rehab

e/Rehab **Exempt Code:**

Est. Let Date: 12/05/2019 Actual Let Date:

Geographic Limits: Susquehanna County, Oakland Township, State Route 1033 (Church Street)

Narrative: Bridge replacement on State Route 1033 (Church Street) over Tributary Susquehanna River in Great Bend Township,

Susquehanna County.

	TIP Program Years (\$000)										
Phase	Fund	2019	2020	2021	2022	2nd 4 Years	3rd 4 Years				
CON	581	\$0	\$ 1,265	\$ 0	\$ 0	\$ 0	\$ 0				
		\$ 0	\$ 1,265	\$ 0	\$ 0	\$ 0	\$ 0				
	1	Total FY 2019	-2022 Cost \$	1,265							

9709

MPMS #:9709

Municipality: Auburn (Twp)

Title:SR 367 over Branch

Route:367

Section:550

A/Q Status:

Tuscarora Creek

Improvement Type:Bridge Rehabilitation

Exempt Code:

Est. Let Date: 10/01/2023

Actual Let Date:

Geographic Limits: Susquehanna County, Auburn Township, State Route 367

Narrative: Bridge rehabilitation on State Route 367 over Branch of Tuscarora Creek in Auburn Township, Susquehanna County.

	TIP Program Years (\$000)										
Phase	Fund	2019	2020	2021	2022	2nd 4 Years	3rd 4 Years				
FD	BOF	\$ 0	\$ 240	\$ 0	\$ 0	\$ 0	\$ 0				
FD	185	\$ 0	\$ 60	\$0	\$ 0	\$0	\$ 0				
CON	BOF	\$ 0	\$ 0	\$0	\$ 0	\$ 800	\$0				
CON	185	\$ 0	\$ 0	\$0	\$ 0	\$ 200	\$0				
		\$ 0	\$ 300	\$0	\$ 0	\$ 1,000	\$0				
Total FY 2019-2022 Cost \$ 300											

Susquehanna

9720

MPMS #:9720 Municipality:Rush (Twp)

Title:SR 706 over Deuel Creek Route:706 Section:552 A/Q Status:

Improvement Type:Bridge Replacement Exempt Code:
Est. Let Date: 10/06/2022 Actual Let Date:

Geographic Limits: Susquehanna County, Rush Township, State Route 706

Narrative: Bridge replacement on State Route 706 over Deuel Creek in Rush Township, Susuquehanna County.

	TIP Program Years (\$000)									
Phase	Fund	2019	2020	2021	2022	2nd 4 Years	3rd 4 Years			
FD	581	\$0	\$ 300	\$ 0	\$ 0	\$ 0	\$ 0			
CON	STP	\$0	\$0	\$0	\$ 0	\$ 600	\$ 0			
CON	185	\$0	\$0	\$0	\$ 0	\$ 150	\$ 0			
		\$0	\$ 300	\$ 0	\$ 0	\$ 750	\$ 0			
		Total FY 2019	-2022 Cost \$	300						

9723

MPMS #:9723 Municipality:Jackson (Twp)

Title:SR 492 over Little Butler Route:492 Section:D50 A/Q Status:

Creek

Improvement Type: Replace/Rehab Exempt Code:
Est. Let Date: 10/01/2022 Actual Let Date:

Geographic Limits: Susquehanna County, Jackson Township, State Route 492 (Jackson Street)

Narrative: Bridge rehabilitation/replacement on State Route 492 (Jackson Street) over Little Butler Creek in Jackson Township,

Susquehanna County.

	TIP Program Years (\$000)									
Phase	Fund	2019	2020	2021	2022	2nd 4 Years	3rd 4 Years			
PE	581	\$0	\$ 100	\$ 0	\$ 0	\$0	\$ 0			
CON	581	\$ 0	\$ 0	\$ 0	\$ 0	\$ 750	\$ 0			
		\$ 0	\$ 100	\$ 0	\$ 0	\$ 750	\$ 0			
		Total FY 2019	-2022 Cost \$	100						

Susquehanna

9726

MPMS #:9726

Municipality: Harford (Twp)

Title:SR 547 over Branch Butler Creek

Route:547

Section:551

A/Q Status:

Improvement Type: Bridge Replacement

Exempt Code:

Est. Let Date: 10/06/2022

Actual Let Date:

Geographic Limits: Susquehanna County, Harford Township, State Route 547 (Senator Edward Jones Highway)

Narrative: Bridge replacement on State Route 547 (Senator Edward Jones Highway) over Branch Butler Creek in Harford

Township, Susquehanna County.

•	TIP Program Years (\$000)									
Phase	Fund	2019	2020	2021	2022	2nd 4 Years	3rd 4 Years			
PE	581	\$ 0	\$ 50	\$ 0	\$ 0	\$ 0	\$0			
CON	581	\$ 0	\$0	\$0	\$ 0	\$ 750	\$ 0			
		\$ 0	\$ 50	\$0	\$ 0	\$ 750	\$0			
	Total FY 2019-2022 Cost \$ 50									

9739

MPMS #:9739

Municipality: Auburn (Twp)

Title:SR 367 over Tuscarora

Route:367

Section:570

A/Q Status:

Creek

Improvement Type: Bridge Rehabilitation

Est. Let Date:01/17/2019

Exempt Code: Actual Let Date:

Geographic Limits: Susquehanna County, Auburn Township, State Route 367

Narrative: Bridge rehabilitation on State Route 367 over Tuscarora Creek in Auburn Township, Susquehanna County.

	TIP Program Years (\$000)									
Phase	Fund	2019	2020	2021	2022	2nd 4 Years	3rd 4 Years			
CON	STP	\$ 720	\$0	\$0	\$ 0	\$ 0	\$ 0			
CON	185	\$ 180	\$0	\$ 0	\$ 0	\$ 0	\$ 0			
		\$ 900	\$0	\$ 0	\$ 0	\$ 0	\$ 0			
Total FY 2019-2022 Cost \$ 900										

Susquehanna

9745

MPMS #:9745 Municipality:Rush (Twp)

Title D 16 14 D 1

Title:Bradford to Rush Route:706 Section:501 A/Q Status:

Improvement Type: Restoration Exempt Code:
Est. Let Date: 09/12/2019 Actual Let Date:

Geographic Limits: Susquehanna County, Rush Township, State Routes: SR 706, SR 267, and SR 3037

Narrative: Intersection Improvement on State Route 706 and State Route 267; bridge replacement of three bridges on State Route 706 over Branch Wyalusing Creek; and bridge removal on State Route 3037 over Branch Wyalusing Creek in Rush Township, Susquehanna County.

_												
		TIP Program Years (\$000)										
	Phase	Fund	2019	2020	2021	2022	2nd 4 Years	3rd 4 Years				
	CON	STP	\$0	\$ 3,200	\$ 0	\$ 0	\$ 0	\$ 0				
	CON	581	\$0	\$ 800	\$ 0	\$ 0	\$ 0	\$ 0				
			\$0	\$ 4,000	\$0	\$ 0	\$ 0	\$ 0				
		Total FY 2019-2022 Cost \$ 4,000										

47034

MPMS #:47034 Municipality:Lanesboro (Boro)

Title:SR 171 over Canawacta Route:171 Section:502 A/Q Status:Exempt

Creek

Improvement Type: Bridge Replacement Exempt Code: Widen narw. pave. or recon brdgs (No addtl lanes)

Est. Let Date: 06/06/2023 Actual Let Date:

Geographic Limits: Susquehanna County, Lanesboro Borough, State Route 171 (Main Street)

Narrative: Bridge replacement on State Route 191 (Main Street) over Canawacta Creek in Lanesboro Borough, Susquehanna County.

	TIP Program Years (\$000)									
Phase	Fund	2019	2020	2021	2022	2nd 4 Years	3rd 4 Years			
PE	581	\$ 350	\$0	\$0	\$ 0	\$0	\$ 0			
CON	185	\$0	\$0	\$ 0	\$ 0	\$ 1,750	\$0			
		\$ 350	\$0	\$ 0	\$ 0	\$ 1,750	\$ 0			
	Total FY 2019-2022 Cost \$ 350									

Susquehanna

56738

MPMS #:56738

Municipality: Silver Lake (Twp)

Title:SR 4008 over Laurel Lake Creek

Route:4008

Section:D50

A/Q Status:

Improvement Type: Replace/Rehab

Exempt Code:

Est. Let Date: 10/01/2023

Actual Let Date:

Geographic Limits: Susquehanna County, Silver Lake Township, State Route 4008

Narrative: Bridge rehabilitation/replacement on State Route 4008 over Laurel Lake Creek in Silver Lake Township, Susquehanna

County.

	TIP Program Years (\$000)									
Phase	Fund	2019	2020	2021	2022	2nd 4 Years	3rd 4 Years			
PE	581	\$0	\$ 0	\$ 350	\$ 0	\$0	\$ 0			
FD	581	\$0	\$ 0	\$0	\$ 0	\$ 300	\$ 0			
CON	185	\$0	\$ 0	\$0	\$ 0	\$ 500	\$ 0			
CON	581	\$0	\$ 0	\$ 0	\$ 0	\$ 1,300	\$ 0			
		\$0	\$ 0	\$ 350	\$ 0	\$ 2,100	\$ 0			
		Total FY 2019	-2022 Cost \$	350						

65189

MPMS #:65189

Municipality:

Title:Church Street Bridge

Route:7409

Section:551

A/Q Status: Exempt

Improvement Type:Bridge Deck Replacement

Exempt Code: Widen narw. pave. or recon brdgs (No addtl lanes)

Est. Let Date:

Actual Let Date:

Geographic Limits: Susquehanna County, New Milford Township, SR 7409 (Church Street)

Narrative: Bridge rehabilitation/replacement on State Route 7409 (Church Street) over Salt Lick Creek in New Milford Township,

Susquehanna County.

	TIP Program Years (\$000)									
Phase	Fund	2019	2020	2021	2022	2nd 4 Years	3rd 4 Years			
PE	BOF	\$ 0	\$0	\$ 0	\$ 160	\$ 0	\$ 0			
PE	183	\$0	\$ 0	\$ 0	\$ 30	\$ 0	\$ 0			
PE	LOC	\$0	\$ 0	\$ 0	\$ 10	\$ 0	\$ 0			
		\$0	\$ 0	\$ 0	\$ 200	\$ 0	\$ 0			
		Total FY 2019-	2022 Cost \$	200						

Susquehanna

67523

MPMS #:67523

Municipality:Forest Lake (Twp)

Title:SR 267 over Middle

Branch Wyalusing Creek

Route: 267

Section:555

A/Q Status:

Improvement Type:Bridge Replacement

nent **Exempt Code:**

Est. Let Date: 10/05/2023

Actual Let Date:

Geographic Limits: Susquehanna County, Forest Lake Township, State Route 267

Narrative: Bridge replacement on State Route 267 over Middle Branch Wyalusing Creek in Forest Lake Township, Susquehanna

County.

	TIP Program Years (\$000)										
Phase	Fund	2019	2020	2021	2022	2nd 4 Years	3rd 4 Years				
PE	581	\$0	\$ 75	\$ 0	\$ 0	\$ 0	\$ 0				
CON	581	\$0	\$0	\$ 0	\$ 0	\$ 750	\$ 0				
		\$0	\$ 75	\$ 0	\$ 0	\$ 750	\$ 0				
	Total FY 2019-2022 Cost \$ 75										

67525

MPMS #:67525

Municipality: Jessup (Twp)

Title:SR 706 over East Branch

Route: 706

Section:D54

A/Q Status:

Wyalusing Creek

Improvement Type: Replace/Rehab

Est. Let Date:10/01/2026

Exempt Code: Actual Let Date:

Geographic Limits: Susquehanna County, Jessup Township, State Route 706

Narrative: Bridge rehabilitation/replacement on State Route 706 over East Branch of Wyalusing Creek in Jessup Township,

Susquehanna County.

	TIP Program Years (\$000)									
Phase	Fund	2019	2020	2021	2022	2nd 4 Years	3rd 4 Years			
PE	185	\$ 350	\$0	\$0	\$ 0	\$0	\$ 0			
FD	185	\$ 0	\$ 0	\$ 300	\$ 0	\$0	\$ 0			
CON	185	\$ 0	\$ 0	\$ 0	\$ 0	\$0	\$ 4,500			
		\$ 350	\$0	\$ 300	\$ 0	\$ 0	\$ 4,500			
	Total FY 2019-2022 Cost \$ 650									

Susquehanna

67548

MPMS #:67548

Municipality: Auburn (Twp)

Title:SR 3004 over Riley Creek

Route: 3004

Section:D51

A/Q Status:

Improvement Type: Replace/Rehab

Exempt Code:

Est. Let Date: 10/01/2022

Actual Let Date:

Geographic Limits: Susquehanna County, Auburn Township, State Route 3004

Narrative: Bridge rehabilitation/replacement on State Route 3004 over Riley Creek in Auburn Township, Susquehanna County.

	TIP Program Years (\$000)										
Phase	Fund	2019	2020	2021	2022	2nd 4 Years	3rd 4 Years				
PE	581	\$ 0	\$ 75	\$ 0	\$ 0	\$0	\$ 0				
CON	581	\$ 0	\$ 0	\$ 0	\$ 0	\$ 650	\$ 0				
		\$ 0	\$ 75	\$ 0	\$ 0	\$ 650	\$ 0				
	Total FY 2019-2022 Cost \$ 75										

67550

MPMS #:67550

Municipality: Great Bend (Twp)

Title:SR 11 over Tributary Salt

Route:11

Section:555

A/Q Status:

Lick Creek

Improvement Type:Bridge Replacement

Est. Let Date: 10/09/2025

Exempt Code: Actual Let Date:

Geographic Limits: Susquehanna County, Great Bend Township, State Route 11 (Lackawanna Trail)

Narrative: Bridge replacement on State Route 11 (Lackawanna Trail) over Tributary Salt Lick Creek in Great Bend Township,

Susquehanna County.

	TIP Program Years (\$000)									
Phase	Fund	2019	2020	2021	2022	2nd 4 Years	3rd 4 Years			
PE	581	\$0	\$0	\$ 50	\$ 0	\$0	\$ 0			
CON	581	\$0	\$0	\$0	\$ 0	\$ 750	\$ 0			
		\$0	\$0	\$ 50	\$ 0	\$ 750	\$ 0			
	Total FY 2019-2022 Cost \$ 50									

Susquehanna

67560

MPMS #:67560

Municipality: Franklin (Twp)

Title:SR 4008 over Silver

Creek

Route:4008

Section:D01

A/Q Status:

Improvement Type:Bridge Rehabilitation

Exempt Code:

Est. Let Date: 10/01/2025

Actual Let Date:

 $\textbf{Geographic Limits:} Susquehanna\ County,\ Franklin\ Township,\ State\ Route\ 4008$

Narrative: Bridge rehabilitation on State Route 4008 over Silver Creek in Franklin Township, Susquehanna County.

			TIP Progra	am Years (\$000)						
Phase	Fund	2019	2020	2021	2022	2nd 4 Years	3rd 4 Years			
PE	581	\$0	\$0	\$ 200	\$ 150	\$ 0	\$ 0			
FD	581	\$0	\$ 0	\$0	\$ 0	\$ 300	\$ 0			
CON	581	\$0	\$ 0	\$0	\$ 0	\$ 1,150	\$ 0			
		\$0	\$ 0	\$ 200	\$ 150	\$ 1,450	\$ 0			
	Total FY 2019-2022 Cost \$ 350									

68936

MPMS #:68936

Municipality: Hop Bottom (Boro)

Title:SR 167 over Martins

Route:167

Section:D54

A/Q Status:

Creek

Improvement Type: Replace/Rehab

Exempt Code:

Est. Let Date: 10/01/2024

Actual Let Date:

Geographic Limits: Susquehanna County, Hop Bottom Borough, State Route 167 (Main Street)

Narrative: Bridge rehabilitation/replacement on State Route 167 (Main Street) over Martins Creek in Hop Bottom Borough,

Susquehanna County.

			TIP Progra	am Years (\$000)							
Phase	Fund	2019	2020	2021	2022	2nd 4 Years	3rd 4 Years				
PE	581	\$ 0	\$ 350	\$0	\$ 0	\$0	\$ 0				
FD	581	\$ 0	\$0	\$0	\$ 0	\$ 300	\$ 0				
CON	STP	\$ 0	\$0	\$0	\$ 0	\$ 700	\$ 0				
CON	185	\$ 0	\$0	\$0	\$ 0	\$ 2,800	\$ 0				
		\$ 0	\$ 350	\$0	\$ 0	\$ 3,800	\$ 0				
	Total FY 2019-2022 Cost \$ 350										

Susquehanna

68940

MPMS #:68940 Municipality:Clifford (Twp)

Title:SR 171 over Lackawanna Route:171 Section:573 A/Q Status:

River

Improvement Type: Replace/Rehab Exempt Code:
Est. Let Date: 10/01/2023 Actual Let Date:

Geographic Limits: Susquehanna County, Clifford Township, State Route 171 (Main Street)

Narrative: Bridge rehabilitation/replacement on State Route 171 (Main Street) over Lackawanna River in Clifford Township,

Susquehanna County.

	TIP Program Years (\$000)												
Phase	Fund	2019	2020	2021	2022	2nd 4 Years	3rd 4 Years						
PE	581	\$ 350	\$0	\$0	\$ 0	\$ 0	\$ 0						
FD	581	\$0	\$0	\$0	\$ 288	\$ 0	\$ 0						
CON	STP	\$0	\$ 0	\$0	\$ 0	\$ 1,400	\$ 0						
CON	185	\$0	\$ 0	\$0	\$ 0	\$ 350	\$ 0						
		\$ 350	\$ 0	\$0	\$ 288	\$ 1,750	\$ 0						
Total FY 2019-2022 Cost \$ 638													

68954

MPMS #:68954 Municipality:Clifford (Twp)

Title:SR 247 over Dundaff Route:247 Section:570 A/Q Status:

Creek

Improvement Type: Replace/Rehab Exempt Code:

Est. Let Date: 06/09/2022 Actual Let Date:

Geographic Limits: Susquehanna County, Clifford Township, State Route 247

Narrative: Bridge rehabilitation/replacement on State Route 247 over Dundaff Creek in Clifford Township, Susquehanna County. TIP Program Years (\$000) Phase Fund 2019 2020 2021 2022 2nd 4 Years 3rd 4 Years \$0 FD STP \$ 240 \$0 \$0 \$0 \$0 \$0 FD 185 \$ 60 \$0 \$0 \$0 \$0 CON STP \$0 \$0 \$0 \$ 920 \$0 \$0 \$0 **CON** 185 \$0 \$0 \$ 230 \$0 \$0 \$ 300 \$0 \$0 \$ 1,150 \$0 \$0 Total FY 2019-2022 Cost \$ 1,450

Susquehanna

69010

MPMS #:69010

Municipality:Lathrop (Twp)

Title:SR 2002 over Outlet
Tarbett Pond

Route:2002

Section:550

A/Q Status:

Improvement Type:Bridge Replacement

Exempt Code:

Est. Let Date: 06/24/2021

Actual Let Date:

Geographic Limits: Susquehanna County, Lathrop Township, State Route 2002

Narrative: Bridge rehabilitation/replacement on State Route 2002 over Outlet Tarbett Pond in Lathrop Township, Susquehanna

County.

			TIP Progra	am Years (\$000)						
Phase	Fund	2019	2020	2021	2022	2nd 4 Years	3rd 4 Years			
FD	185	\$ 300	\$0	\$ 0	\$0	\$ 0	\$ 0			
CON	581	\$ 0	\$ 0	\$ 750	\$ 0	\$ 0	\$ 0			
		\$ 300	\$ 0	\$ 750	\$ 0	\$0	\$ 0			
Total FY 2019-2022 Cost \$ 1,050										

69016

MPMS #:69016

Municipality:Lenox (Twp)

Title:SR 2016 over Tributary

Route:2016

Section:570

A/Q Status:

E. Branch Tunkhannock Creek

Improvement Type: Bridge Replacement

Exempt Code:

Est. Let Date: 10/08/2026

Actual Let Date:

Geographic Limits: Susquehanna County, Lenox Township, State Route 2016

Narrative: Bridge replacement on State Route 2016 over Tributary East Branch Tunkhannock Creek in Lenox Township,

Susquehanna County.

	TIP Program Years (\$000)											
Phase	Fund	2019	2020	2021	2022	2nd 4 Years	3rd 4 Years					
PE	581	\$0	\$0	\$0	\$ 75	\$0	\$ 0					
CON	185	\$0	\$0	\$ 0	\$ 0	\$0	\$ 750					
		\$0	\$0	\$ 0	\$ 75	\$0	\$ 750					
	Total FY 2019-2022 Cost \$ 75											

Susquehanna

69023

MPMS #:69023 Municipality: Gibson (Twp)

Title:SR 2036 over Overflow Route:2036 Section:D50 A/Q Status:

Channel

Improvement Type: Replace/Rehab Exempt Code:
Est. Let Date: 10/01/2023 Actual Let Date:

Geographic Limits: Susquehanna County, Gibson Township, State Route 2036

Narrative: Bridge rehabilitation/replacement on State Route 2036 over Overflow Channel for Tunkhannock Creek in Gibson

Township, Susquehanna County.

TIP Program Years (\$000)											
Phase	Fund	2019	2020	2021	2022	2nd 4 Years	3rd 4 Years				
PE	581	\$0	\$ 50	\$0	\$ 0	\$0	\$ 0				
CON	581	\$0	\$0	\$ 0	\$ 0	\$ 750	\$ 0				
		\$0	\$ 50	\$0	\$ 0	\$ 750	\$ 0				
Total FY 2019-2022 Cost \$ 50											

73298

MPMS #:73298 Municipality:

Title:NTier D4 Hwy Reserve Route: Section: A/Q Status:Exempt

Improvement Type: Reconstruct Exempt Code: "Not Rgnlly Significant" - do not fit exempt ctgry

Est. Let Date: Actual Let Date:

Geographic Limits: Susquehanna and Wyoming Counties

Narrative: Susquehanna and Wyoming Counties - Highway Reserve.

			TIP Progra	am Years (\$000)							
Phase	Fund	2019	2020	2021	2022	2nd 4 Years	3rd 4 Years				
CON	BOF	\$ 1	\$ 1	\$ 100	\$ 371	\$ 2,324	\$ 726				
CON	NHPP	\$ 602	\$ 1,039	\$ 689	\$ 189	\$ 1,806	\$ 155				
CON	STP	\$ 1	\$ 62	\$ 161	\$ 520	\$ 2,250	\$ 689				
CON	185	\$ 425	\$ 345	\$ 70	\$ 66	\$ 1,158	\$ 240				
CON	581	\$ 0	\$ 75	\$ 127	\$ 17	\$ 4,721	\$ 1,287				
		\$ 1,029	\$ 1,522	\$ 1,147	\$ 1,163	\$ 12,259	\$ 3,097				
	Total FY 2019-2022 Cost \$ 4,861										

Susquehanna

83013

MPMS #:83013 Municipality:Choconut (Twp)

Title:Carmalt Rd Bridge T-695 Route: Section:364 A/Q Status:Exempt

Improvement Type: Replace/Rehab Exempt Code: Widen narw. pave. or recon brdgs (No addtl lanes)

Est. Let Date: 01/17/2019 Actual Let Date:

Geographic Limits: Susquehanna County, Choconut Township, Township Road 695 (Carmalt Road)

Narrative: Bridge replacement/rehabilitation on Township Road 695 (Carmalt Road) in Choconut Township, Susquehanna County.

	TIP Program Years (\$000)											
Phase	Fund	2019	2020	2021	2022	2nd 4 Years	3rd 4 Years					
CON	185	\$ 500	\$0	\$ 0	\$ 0	\$ 0	\$ 0					
CON	LOC	\$ 125	\$0	\$ 0	\$ 0	\$ 0	\$ 0					
		\$ 625	\$0	\$ 0	\$ 0	\$ 0	\$ 0					
	Total FY 2019-2022 Cost \$ 625											

85720

MPMS #:85720 Municipality:Franklin (Twp)

Title:SR 1018 over Tributary Route:1018 Section:550 A/Q Status:

Dubois Creek

Improvement Type:Bridge Replacement Exempt Code:

Est. Let Date: 10/10/2024 Actual Let Date:

Geographic Limits: Susquehanna County, Franklin Township, State Route 1018

Narrative: Bridge replacement on State Route 1018 over Tributary Dubois Creek in Franklin Township, Susquehanna County.

TIP Program Years (\$000)											
Phase	Fund	2019	2020	2021	2022	2nd 4 Years	3rd 4 Years				
PE	581	\$ 350	\$0	\$0	\$0	\$ 0	\$0				
FD	581	\$0	\$ 0	\$0	\$ 0	\$ 300	\$0				
CON	581	\$0	\$ 0	\$0	\$ 0	\$ 750	\$0				
		\$ 350	\$ 0	\$0	\$ 0	\$ 1,050	\$0				
Total FY 2019-2022 Cost \$ 350											

Susquehanna

85729

MPMS #:85729

Municipality: Gibson (Twp)

Title:SR 92 over Tributary

Tunkhannock Creek

Route:92

Section:551

A/Q Status:

Improvement Type:Bridge Replacement

Exempt Code:

Est. Let Date: 10/05/2023

Actual Let Date:

Geographic Limits: Susquehanna County, Gibson Township, State Route 92

Narrative: Bridge replacement on State Route 92 over Tributary Tunkhannock Creek in Gibson Township, Susquehanna County.

TIP Program Years (\$000)											
Phase	Fund	2019	2020	2021	2022	2nd 4 Years	3rd 4 Years				
PE	581	\$ 0	\$0	\$ 75	\$ 0	\$0	\$ 0				
CON	581	\$ 0	\$0	\$0	\$ 0	\$ 650	\$ 0				
		\$ 0	\$0	\$ 75	\$ 0	\$ 650	\$ 0				
Total FY 2019-2022 Cost \$ 75											

85730

MPMS #:85730

Municipality:Lanesboro (Boro)

Title:SR 1009 over Starrucca

Route:1009

Section:572

A/Q Status:

Creek

Improvement Type: Replace/Rehab

Exempt Code:

Est. Let Date: 06/24/2021

Actual Let Date:

Geographic Limits: Susquehanna County, Lanesboro Borough, State Route 1009 (Viaduct Street),,

Narrative: Bridge rehabilitation/replacement on State Route 1009 (Viaduct Street) over Starrucca Creek in Lanesboro Borough,

Susquehanna County

	TIP Program Years (\$000)											
Phase	Fund	2019	2020	2021	2022	2nd 4 Years	3rd 4 Years					
FD	STP	\$ 304	\$0	\$ 0	\$ 0	\$ 0	\$ 0					
FD	185	\$ 76	\$0	\$ 0	\$ 0	\$0	\$ 0					
CON	STP	\$0	\$0	\$ 2,400	\$ 0	\$0	\$ 0					
CON	185	\$0	\$0	\$ 600	\$ 0	\$0	\$ 0					
		\$ 380	\$0	\$ 3,000	\$ 0	\$0	\$ 0					
	Total FY 2019-2022 Cost \$ 3,380											

Susquehanna

85731

MPMS #:85731

Municipality:Lenox (Twp)

Title:SR 2043 over Millard

Creek

Route: 2043

Section:550

A/Q Status:

Improvement Type: Bridge Rehabilitation

Exempt Code: Actual Let Date:

Est. Let Date: 10/09/2025

Geographic Limits: Susquehanna County, Lenox Township, State Route 2043

Narrative: Bridge rehabilitation on State Route 2043 over Millard Creek in Lenox Township, Susquehanna County.

	TIP Program Years (\$000)										
Phase	Fund	2019	2020	2021	2022	2nd 4 Years	3rd 4 Years				
PE	581	\$0	\$0	\$0	\$ 75	\$ 0	\$ 0				
CON	185	\$0	\$0	\$0	\$ 0	\$ 750	\$ 0				
		\$0	\$0	\$0	\$ 75	\$ 750	\$ 0				
Total FY 2019-2022 Cost \$ 75											

89699

MPMS #:89699

Municipality: Gibson (Twp)

Title:SR 2067 over

Route: 2067

Section:552

A/Q Status:

Tunkhannock Creek

Improvement Type:Bridge Replacement

Exempt Code:

Est. Let Date: 10/09/2025

Actual Let Date:

Geographic Limits: Susquehanna County, Gibson Township, State Route 2067

Narrative: Bridge replacement on State Route 2067 over Tunkhannock Creek in Gibson Township, Susquehanna County.

			TIP Progra	am Years (\$000)			
Phase	Fund	2019	2020	2021	2022	2nd 4 Years	3rd 4 Years
PE	581	\$ 0	\$ 300	\$ 0	\$0	\$ 0	\$0
FD	581	\$0	\$0	\$0	\$ 0	\$ 288	\$0
CON	581	\$0	\$0	\$ 0	\$ 0	\$ 1,650	\$0
		\$0	\$ 300	\$ 0	\$ 0	\$ 1,938	\$0
		Total FY 2019	-2022 Cost \$	300			

Susquehanna

89711

MPMS #:89711 Municipality: Ararat (Twp)

Title:SR 2046 over West Route:2046 Section:D50 A/Q Status:

Branch Lackawanna River

Improvement Type: Replace/Rehab **Exempt Code:** Est. Let Date: 03/14/2019 **Actual Let Date:**

Geographic Limits: Susquehanna County, Ararat Township, State Route 2046 (Fiddle Lake Road)

Narrative: Bridge rehabilitation/replacement on State Route 2046 (Fiddle Lake Road) over West Branch of Lackawanna River in Ararat Township, Susquehanna County.

	TIP Program Years (\$000)									
Phase	Fund	2019	2020	2021	2022	2nd 4 Years	3rd 4 Years			
CON	581	\$ 400	\$0	\$0	\$ 0	\$ 0	\$ 0			
		\$ 400	\$0	\$ 0	\$ 0	\$0	\$ 0			
		Total FY 2019	-2022 Cost \$	400						

94737

MPMS #:94737 Municipality:Lathrop (Twp)

Title:SR 11 Shoulders / ELRS Route:11 **Section:**ERS A/Q Status:

Improvement Type:Safety Improvement **Exempt Code:** Est. Let Date: 10/01/2024 **Actual Let Date:**

Geographic Limits: Susquehanna County, Lathrop Township, State Route 11 from the Susquehanna/Wyoming County Line to 1 mile State Route 2017 (South of Station Hill Road)

Narrative: Safety Improvements on State Route 11 from the Susquehanna/Wyoming County Line to 1 mile South of State Route 2017 (Station Hill Road) in Lathrop Township, Susquehanna County.

	TIP Program Years (\$000)									
Phase	Fund	2019	2020	2021	2022	2nd 4 Years	3rd 4 Years			
CON	HSIP	\$0	\$ 1,400	\$ 0	\$0	\$ 1,251	\$ 805			
		\$0	\$ 1,400	\$ 0	\$ 0	\$ 1,251	\$ 805			
		Total FY 2019	-2022 Cost \$	1,400						

Susquehanna

94740

MPMS #:94740 Municipality:Lathrop (Twp)

Title:SR 11 Shoulder / ELRS Route:11 Section:RS1 A/Q Status:

Improvement Type:Safety Improvement Exempt Code:
Est. Let Date: 10/07/2021 Actual Let Date:

Geographic Limits: Susquehanna County, Lathrop and Lenox Townships, State Route 11

Narrative: Safety Improvements on State Route 11 from 1 mile south of State Route 2017 (Station Hill Road) to Township Road

406 (Squier Cemetery Road) in Lathrop and Lenox Townships, Susquehanna County.

			TIP Program Years (\$000)										
Phase	Fund	2019	2020	2021	2022	2nd 4 Years	3rd 4 Years						
FD	HSIP	\$ 350	\$ 0	\$ 0	\$ 0	\$ 0	\$ 0						
CON	HSIP	\$0	\$ 1,000	\$ 400	\$ 653	\$ 1,361	\$ 0						
		\$ 350	\$ 1,000	\$ 400	\$ 653	\$ 1,361	\$ 0						
Total FY 2019-2022 Cost \$ 2,403													

94741

MPMS #:94741 Municipality:Lenox (Twp)

Title:SR 11 Shoulder / ELRS. Route:11 Section:RS2 A/Q Status:

Improvement Type:Safety Improvement Exempt Code:
Est. Let Date: 10/01/2026 Actual Let Date:

Geographic Limits: Susquehanna County, Lenox and Hartford Townships, State Route 11

Narrative: Safety Improvements on State Route 11 from Township Road 406 (Squier Cemetery Road) to State Route 106 (Main Street) in Lenox and Hartford Townships, Susquehanna County.

	TIP Program Years (\$000)									
Phase	Fund	2019	2020	2021	2022	2nd 4 Years	3rd 4 Years			
FD	HSIP	\$ 36	\$0	\$0	\$ 0	\$ 0	\$ 0			
CON	HSIP	\$0	\$ 0	\$0	\$ 0	\$ 0	\$ 1,806			
		\$ 36	\$ 0	\$0	\$ 0	\$ 0	\$ 1,806			
	Total FY 2019-2022 Cost \$ 36									

Susquehanna

96717

MPMS #:96717

Title:SR 3037 over Wyalusing

Municipality: Rush (Twp)

Route:3037

Section:550

A/Q Status:

Improvement Type: Replace/Rehab

Exempt Code:

Est. Let Date: 10/01/2025

Creek

Actual Let Date:

Geographic Limits: Susquehanna County, Rush Township, State Route 3037

Narrative: Bridge rehabilitation/replacement on State Route 3037 over Wyalusing Creek in Rush Township, Susquehanna County.

	TIP Program Years (\$000)										
Phase	Fund	2019	2020	2021	2022	2nd 4 Years	3rd 4 Years				
PE	581	\$ 350	\$0	\$ 0	\$0	\$0	\$ 0				
FD	581	\$0	\$0	\$ 0	\$ 0	\$ 300	\$ 0				
CON	581	\$0	\$0	\$ 0	\$ 0	\$ 2,000	\$ 0				
		\$ 350	\$0	\$ 0	\$ 0	\$ 2,300	\$ 0				
	Total FY 2019-2022 Cost \$ 350										

96728

MPMS #:96728

Municipality: Harford (Twp)

Title:SR 11 over Township

Route:11

Section:D51

A/Q Status:

Road

Improvement Type: Replace/Rehab

Exempt Code:

Est. Let Date: 10/01/2022

Actual Let Date:

Geographic Limits: Susquehanna County, Harford Township, State Route 11 (Lackawanna Trail)

Narrative: Bridge rehabilitation/replacement on State Route 11 (Lackawanna Trail) over Township Road in Harford Township,

Susquehanna County.

			TIP Progra	am Years (\$000)			
Phase	Fund	2019	2020	2021	2022	2nd 4 Years	3rd 4 Years
PE	STP	\$ 0	\$0	\$0	\$ 250	\$ 0	\$ 0
CON	STP	\$ 0	\$0	\$0	\$ 0	\$ 800	\$ 0
CON	185	\$ 0	\$0	\$0	\$ 0	\$ 200	\$ 0
		\$ 0	\$0	\$0	\$ 250	\$ 1,000	\$ 0
		Total FY 2019	-2022 Cost \$	250			

Susquehanna

96730

MPMS #:96730

Municipality: Jessup (Twp)

Title:SR 706 over Branch

Wyalusing Creek 2

Route: 706

Section:D53

A/Q Status:

Improvement Type: Replace/Rehab

Exempt Code:

Est. Let Date: 10/01/2023

Actual Let Date:

Geographic Limits: Susquehanna County, Jessup Township, State Route 706

Narrative: Bridge rehabilitation/replacement on State Route 706 over Roe Creek in Jessup Township, Susquehanna County.

	TIP Program Years (\$000)									
Phase	Fund	2019	2020	2021	2022	2nd 4 Years	3rd 4 Years			
PE	581	\$ 350	\$0	\$0	\$ 0	\$ 0	\$ 0			
FD	581	\$ 0	\$0	\$0	\$ 288	\$ 0	\$ 0			
CON	STP	\$0	\$0	\$0	\$ 0	\$ 720	\$ 0			
CON	185	\$0	\$0	\$0	\$ 0	\$ 180	\$ 0			
		\$ 350	\$ 0	\$ 0	\$ 288	\$ 900	\$ 0			
		Total FY 2019	-2022 Cost \$	638						

96731

MPMS #:96731

Municipality: Apolacon (Twp)

Title:SR 858 over Apolacon

Route:858

Section:D53

A/Q Status:

Creek

Improvement Type: Replace/Rehab

Est. Let Date:06/10/2021

Exempt Code: Actual Let Date:

Geographic Limits: Susquehanna County, Apolacon Township, State Route 858

Narrative: Bridge rehabilitation/replacement on State Route 858 over Apolacon Creek in Apolacon Township, Susquehanna County.

	TIP Program Years (\$000)										
Phase	Fund	2019	2020	2021	2022	2nd 4 Years	3rd 4 Years				
CON	581	\$0	\$ 0	\$ 1,150	\$ 0	\$ 0	\$ 0				
		\$0	\$ 0	\$ 1,150	\$ 0	\$ 0	\$ 0				
		Total FY 2019	-2022 Cost \$	1,150							

Susquehanna

96735

MPMS #:96735 Municipality:Forest Lake (Twp)

Title:SR 3029 over Forest Lake Route:3029 Section:D50 A/Q Status:

Creek

Improvement Type: Replace/Rehab Exempt Code:
Est. Let Date: 10/01/2026 Actual Let Date:

Geographic Limits: Susquehanna County, Forest Lake Township, State Route 3029

Narrative: Bridge rehabilitation/replacement on State Route 3029 over Forest Lake Creek in Forest Lake Township, Susquehanna County.

_										
ĺ				TIP Progra	am Years (\$000)		_			
	Phase	Fund	2019	2020	2021	2022	2nd 4 Years	3rd 4 Years		
	PE	581	\$ 0	\$0	\$ 0	\$ 75	\$ 0	\$ 0		
	CON	BOF	\$0	\$0	\$ 0	\$ 0	\$0	\$ 2,000		
	CON	185	\$ 0	\$ 0	\$0	\$ 0	\$0	\$ 500		
			\$0	\$0	\$ 0	\$ 75	\$0	\$ 2,500		
	Total FY 2019-2022 Cost \$ 75									
П										

96811

MPMS #:96811 Municipality:Oakland (Boro)

Title:SR 171 Slide Route:171 Section:SLD A/Q Status:

Improvement Type: Restoration Exempt Code:
Est. Let Date: 02/01/2019 Actual Let Date:

Geographic Limits: Susquehanna County, Oakland Borough, State Route 171 (State Street)

Narrative: Slope repair on State Route 171 (State Street) in Oakland Borough, Susquehanna County.

			TIP Progr	ram Years (\$000)			
Phase	Fund	2019	2020	2021	2022	2nd 4 Years	3rd 4 Years
CON	581	\$ 1,650	\$ 0	\$ 0	\$ 0	\$ 0	\$ 0
		\$ 1,650	\$ 0	\$ 0	\$ 0	\$ 0	\$ 0
		Total FY 2019	-2022 Cost \$	1,650			

Susquehanna

100452

MPMS #:100452

Municipality:Liberty (Twp)

Title:SR 4002 over Snake

Route:4002

Section:D51

A/Q Status:

Improvement Type:Bridge Preservation

Activities

Creek

Exempt Code:

Est. Let Date: 11/01/2020

Actual Let Date:

Geographic Limits: Susquehanna County, Liberty Township, State Route 4002 (Murphy Corners Road)

Narrative: Project type on State Route 4002 (Murphy Corners Road) over Snake Creek in Liberty Township, Susquehanna County.

	* 1							
TIP Program Years (\$000)								
Phase	Fund	2019	2020	2021	2022	2nd 4 Years	3rd 4 Years	
CON	581	\$0	\$ 0	\$ 1,000	\$ 0	\$ 0	\$ 0	
		\$ 0	\$ 0	\$ 1,000	\$ 0	\$ 0	\$ 0	
	,	Total FY 2019-	-2022 Cost \$	1,000				

100532

MPMS #:100532

Municipality: Jessup (Twp)

Title:SR 3029 over Tributary

Route:3029

Section:D51

A/Q Status:

Forest Lake Creek

Improvement Type: Replace/Rehab

Est. Let Date: 10/21/2021

Exempt Code: Actual Let Date:

Geographic Limits: Susquehanna County, Jessup Township, State Route 3029

Narrative: Bridge rehabilitation/replacement on SR 3029 over Tributary to Forest Lake Creek in Jessup Township, Susquehanna

County.

TIP Program Years (\$000)										
Phase	Fund	2019	2020	2021	2022	2nd 4 Years	3rd 4 Years			
FD	185	\$0	\$ 288	\$0	\$ 0	\$ 0	\$ 0			
CON	185	\$0	\$0	\$ 0	\$ 750	\$ 0	\$ 0			
		\$0	\$ 288	\$ 0	\$ 750	\$0	\$ 0			
Total FY 2019-2022 Cost \$ 1,038										

Susquehanna

100596

MPMS #:100596

Municipality: Franklin (Twp)

Title:SR 1049 over Branch of

Snake Creek

Route:1049

Section:D50

A/Q Status:

Improvement Type: Replace/Rehab

Exempt Code:

Est. Let Date: 09/03/2020

Actual Let Date:

Geographic Limits: Susquehanna County, Franklin Township, State Route 1049

Narrative: Bridge rehabilitation/replacement on State Route 1049 over Branch of Snake Creek in Franklin Township, Susquehanna County.

	TIP Program Years (\$000)									
Phase	Fund	2019	2020	2021	2022	2nd 4 Years	3rd 4 Years			
PE	581	\$ 100	\$0	\$0	\$ 0	\$0	\$ 0			
CON	581	\$0	\$ 750	\$ 0	\$ 0	\$0	\$ 0			
		\$ 100	\$ 750	\$ 0	\$ 0	\$0	\$ 0			
Total FY 2019-2022 Cost \$ 850										

101043

MPMS #:101043

Municipality: Great Bend (Twp)

Title:SR 171 over High Bridge

Route:171

Section:D52

A/Q Status:

Creek

Improvement Type: Replace/Rehab

Est. Let Date:01/21/2021

Exempt Code: Actual Let Date:

Geographic Limits: Susquehanna County, Great Bend Township, State Route 171 (State Street)

Narrative: Bridge rehabilitation/replacement on State Route 171 (State Street) over High Bridge Creek in Great Bend Township, Susquehanna County.

	TIP Program Years (\$000)									
Phase	Fund	2019	2020	2021	2022	2nd 4 Years	3rd 4 Years			
PE	STP	\$ 100	\$0	\$ 0	\$ 0	\$ 0	\$ 0			
CON	581	\$0	\$0	\$ 750	\$ 0	\$0	\$ 0			
		\$ 100	\$0	\$ 750	\$ 0	\$0	\$ 0			
	Total FY 2019-2022 Cost \$ 850									

Susquehanna

107950

MPMS #:107950 Municipality:Bridgewater (Twp)

Title:SR 167 over Hop Bottom Route:167 Section:550 A/Q Status:

Creek

Improvement Type: Bridge Replacement Exempt Code:
Est. Let Date: 10/10/2024 Actual Let Date:

Geographic Limits: Susquehanna County, Bridgewater Township, State Route 167 (Brooklyn Road)

Narrative: Bridge replacement on State Route 167 (Brooklyn Road) over Hop Bottom Creek in Bridgewater Township,

Susquehanna County.

	TIP Program Years (\$000)									
Phase	Fund	2019	2020	2021	2022	2nd 4 Years	3rd 4 Years			
PE	581	\$ 350	\$0	\$ 0	\$ 0	\$0	\$ 0			
FD	581	\$ 0	\$0	\$ 0	\$ 0	\$ 300	\$ 0			
CON	STP	\$ 0	\$0	\$ 0	\$ 0	\$ 1,500	\$ 0			
		\$ 350	\$0	\$ 0	\$ 0	\$ 1,800	\$ 0			
	Total FY 2019-2022 Cost \$ 350									

107969

MPMS #:107969 Municipality:Lanesboro (Boro)

Title:Lanesboro Borough Route: Section: A/Q Status:

Streetscape Project

Enhancement

Est. Let Date: 11/01/2018 Actual Let Date:

Geographic Limits: Susquehanna County, Lanesboro Borough, Lanesboro Streetscape

Narrative: Lanesboro will replace deteriorated sidewalks along the North Main Street in the borough and construct sidewalks along

Tannery and Depot Streets adjacent to the Historic Starrucca Viaduct in Lanesboro Borough, Susquehanna County.

			TIP Progra	am Years (\$000)			
Phase	Fund	2019	2020	2021	2022	2nd 4 Years	3rd 4 Years
CON	TAP	\$ 578	\$ 0	\$ 0	\$ 0	\$ 0	\$ 0
		\$ 578	\$0	\$ 0	\$ 0	\$ 0	\$ 0
Total FY 2019-2022 Cost \$ 578							

Susquehanna

109879

MPMS #:109879

Municipality: Auburn (Twp)

Title:SR 267 over Branch

Little Meshoppen Creek

Route:267

Section:554

A/Q Status:

Improvement Type: Bridge Replacement

Est. Let Date: 10/08/2026

Exempt Code: Actual Let Date:

Geographic Limits: Susquehanna County, Auburn Township, State Route 267

Narrative: Bridge rehabilitation/replacement on State Route 267 over Branch Little Meshoppen Creek in Auburn Township,

Susquehanna County.

TIP Program Years (\$000)											
Phase	Fund	2019	2020	2021	2022	2nd 4 Years	3rd 4 Years				
PE	581	\$0	\$0	\$ 75	\$ 0	\$ 0	\$ 0				
CON	STP	\$0	\$0	\$0	\$ 0	\$0	\$ 1,600				
CON	581	\$0	\$0	\$0	\$ 0	\$0	\$ 400				
		\$0	\$ 0	\$ 75	\$ 0	\$0	\$ 2,000				
Total FY 2019-2022 Cost \$ 75											

109880

MPMS #:109880

Municipality: Jessup (Twp)

Title:SR 706 over Snell Creek

Route:706

Section:553

A/Q Status:

Improvement Type: Bridge Replacement

Exempt Code:

Est. Let Date:10/05/2023

Actual Let Date:

Geographic Limits: Susquehanna County, Jessup Township, State Route 706

Narrative: Bridge rehabilitation/replacement on State Route 706 over Snell Creek in Jessup Township, Susquehanna County.

	TIP Program Years (\$000)										
Phase	Fund	2019	2020	2021	2022	2nd 4 Years	3rd 4 Years				
PE	581	\$ 0	\$ 350	\$0	\$ 0	\$ 0	\$ 0				
FD	581	\$ 0	\$0	\$ 0	\$ 0	\$ 300	\$0				
CON	STP	\$ 0	\$ 0	\$0	\$ 0	\$ 720	\$0				
CON	185	\$ 0	\$ 0	\$0	\$ 0	\$ 180	\$0				
		\$ 0	\$ 350	\$0	\$ 0	\$ 1,200	\$0				
	Total FY 2019-2022 Cost \$ 350										

Susquehanna

109881

MPMS#:109881

Municipality: Bridgewater (Twp)

Title:SR 2011 over Tributary to Meshoppen Creek

Route:2011

Section:0

A/Q Status:

Improvement Type: Bridge Replacement

Exempt Code:

Est. Let Date: 01/28/2021

Actual Let Date:

Geographic Limits: Susquehanna County, Bridgewater Township, State Route 2011

Narrative: Bridge rehabilitation/replacement on State Route 2011 over Tributary to Meshoppen Creek in Bridgewater Township,

Susquehanna County.

-							
			TIP Progr	am Years (\$000)			
Phase	Fund	2019	2020	2021	2022	2nd 4 Years	3rd 4 Years
CON	185	\$ 0	\$0	\$ 853	\$ 148	\$ 0	\$ 0
		\$ 0	\$0	\$ 853	\$ 148	\$ 0	\$ 0
		Total FY 2019	-2022 Cost \$	1,001			

109882

MPMS #:109882

Municipality: Union Dale (Boro)

Title:SR 2023 over Outlet

Route:2023

Section:550

A/Q Status:

Lewis Lake

I bilitation

m

p

r

 \mathbf{v}

e

m e n

T y p e

Exe

mpt Code: Est. Let Date:10/06/2022

Act

o ual Let Date:

Geographic Limits: Susquehanna County, Uniondale Borough, State Route 2023 (Main Street)

BNdgrativabilitation/replacement on State Route 2023 (Main Street) over Outlet of Lewis Lake in Uniondale Borough,

Susquehanna County.

	TIP Program Years (\$000)										
Phase	Fund	2019	2020	2021	2022	2nd 4 Years	3rd 4 Years				
PE	185	\$0	\$ 100	\$0	\$ 0	\$0	\$ 0				
CON	581	\$0	\$0	\$0	\$ 0	\$ 450	\$ 0				
		\$0	\$ 100	\$0	\$ 0	\$ 450	\$ 0				
	Total FY 2019-2022 Cost \$ 100										

: B r

i

7248

d g e

R e h

a

Tioga

MPMS #:7248

Municipality: Delmar (Twp)

Title:US 6 ov Tb Charleston

Route:6

Section:112

A/Q Status: Exempt

Crk #2

Improvement Type:Bridge Replacement

Exempt Code: Widen narw. pave. or recon brdgs (No addtl lanes)

Est. Let Date: 09/01/2019

Actual Let Date:

Geographic Limits: SR 6 over Tributary to Charleston Creek, Delmar (Twp),,, BMS# 58 0006 0460 0000

Narrative: Bridge replacement on US 6 over Tributary to Charleston Creek in Delmar Township, Tioga County.

	TIP Program Years (\$000)											
Phase	Fund	2019	2020	2021	2022	2nd 4 Years	3rd 4 Years					
FD	185	\$ 20	\$ 0	\$ 0	\$ 0	\$ 0	\$ 0					
UTL	185	\$ 0	\$ 20	\$ 0	\$ 0	\$ 0	\$ 0					
ROW	185	\$ 20	\$0	\$0	\$ 0	\$ 0	\$ 0					
CON	NHPP	\$ 0	\$ 300	\$ 500	\$ 0	\$ 0	\$ 0					
		\$ 40	\$ 320	\$ 500	\$ 0	\$ 0	\$ 0					
	Total FY 2019-2022 Cost \$ 860											

7327

MPMS #:7327

Municipality: Wellsboro (Boro)

Title:SR 4002 ovr Charleston

Route:4002

Section:012

A/Q Status:Exempt

Rn

Improvement Type:Bridge Improvement

Exempt Code: Widen narw. pave. or recon brdgs (No addtl lanes)

Est. Let Date: 09/01/2024

Actual Let Date:

Geographic Limits: State Route 4002 (Charleston Street) over Charleston Run, Wellsboro Borough

Narrative: Bridge rehabilitation on S.R. 4002 (Charleston Street) over Charleston Run in Wellsboro Borough, Tioga County

	TIP Program Years (\$000)									
Phase	Fund	2019	2020	2021	2022	2nd 4 Years	3rd 4 Years			
PE	185	\$ 0	\$ 0	\$ 0	\$ 80	\$ 0	\$ 0			
FD	185	\$ 0	\$ 0	\$0	\$ 0	\$ 20	\$ 0			
UTL	185	\$ 0	\$ 0	\$0	\$ 0	\$ 200	\$ 0			
ROW	185	\$ 0	\$ 0	\$0	\$ 0	\$ 20	\$ 0			
CON	NHPP	\$ 0	\$ 0	\$0	\$ 0	\$ 1,100	\$ 0			
		\$ 0	\$ 0	\$0	\$ 80	\$ 1,340	\$ 0			
	Total FY 2019-2022 Cost \$ 80									

Tioga

47714

MPMS #:47714

Municipality:Farmington(Twp)

Title:CO #6 ov Elkhorn Crk

Route

Section:

A/Q Status: Exempt

Improvement Type: Bridge Replacement

Exempt Code: Widen narw. pave. or recon brdgs (No addtl lanes)

Est. Let Date:01/20/2022

Actual Let Date:

Geographic Limits: T-657 over Elkhorn Creek, Farmington Township

Narrative: Bridge replacement on T-657 over Elkhorn Creek in Farmington Township, Tioga County.

•			TIP Progra	am Years (\$000)			
Phase	Fund	2019	2020	2021	2022	2nd 4 Years	3rd 4 Years
PE	BOF	\$ 120	\$0	\$ 0	\$ 0	\$ 0	\$ 0
PE	183	\$ 23	\$ 0	\$ 0	\$ 0	\$ 0	\$ 0
PE	LOC	\$8	\$ 0	\$ 0	\$ 0	\$ 0	\$ 0
FD	BOF	\$ 0	\$ 0	\$ 80	\$ 0	\$ 0	\$ 0
FD	183	\$ 0	\$ 0	\$ 15	\$ 0	\$ 0	\$ 0
FD	LOC	\$ 0	\$ 0	\$ 5	\$ 0	\$ 0	\$ 0
UTL	BOF	\$ 0	\$ 0	\$ 16	\$ 0	\$ 0	\$ 0
UTL	183	\$ 0	\$ 0	\$3	\$ 0	\$ 0	\$ 0
UTL	LOC	\$ 0	\$ 0	\$ 1	\$ 0	\$ 0	\$ 0
ROW	BOF	\$ 0	\$ 0	\$ 16	\$ 0	\$ 0	\$ 0
ROW	183	\$ 0	\$ 0	\$3	\$ 0	\$ 0	\$ 0
ROW	LOC	\$ 0	\$ 0	\$ 1	\$ 0	\$ 0	\$ 0
CON	BOF	\$ 0	\$ 0	\$0	\$ 160	\$ 320	\$ 0
CON	183	\$ 0	\$ 0	\$0	\$ 30	\$ 60	\$ 0
CON	LOC	\$ 0	\$ 0	\$0	\$ 10	\$ 20	\$ 0
		\$ 151	\$ 0	\$ 140	\$ 200	\$ 400	\$ 0
		Total FY 2019	-2022 Cost \$	491			

78954

MPMS #:78954

Municipality:Sullivan (Twp)

Title:SR 2022 over Gaffers Crk

Route:2022

Section:007

A/Q Status: Exempt

Improvement Type: Bridge Rehabilitation

Exempt Code: Widen narw. pave. or recon brdgs (No addtl lanes)

Est. Let Date: 01/17/2019

Actual Let Date:

Geographic Limits: SR 2022 (Old State Road) over Gaffers Creek, Sullivan Township, Tioga County, , BMS - 58 2022 0330 1745

Narrative: Bridge Replacement on SR 2022 (Old State Road) over Gaffers Creek in Sullivan Township, Tioga County.

			TIP Progra	am Years (\$000)			
Phase	Fund	2019	2020	2021	2022	2nd 4 Years	3rd 4 Years
CON	185	\$ 30	\$ 30	\$0	\$ 0	\$ 0	\$ 0
		\$ 30	\$ 30	\$0	\$ 0	\$ 0	\$ 0
		Total FY 2019	2022 Cost \$	60			

Tioga

87879

MPMS #:87879

Municipality: Morris (Twp)

Title:SR 414 Slide Morris Twp

Route:414

Section:30M

A/Q Status: Exempt

Improvement Type: Slides Correction

Exempt Code: Hazard elimination program

Est. Let Date: 01/31/2019

Actual Let Date:

Geographic Limits: SR 414, Morris Township, Seg/Off 0080/0000 to 0080/2549

Narrative: Roadway Soil Slide Repair on State Route 414 in Morris Township, Tioga County.

TIP Program Years (\$000)									
Phase	Fund	2019	2020	2021	2022	2nd 4 Years	3rd 4 Years		
CON	581	\$ 0	\$ 500	\$ 1,285	\$ 715	\$ 0	\$ 0		
		\$ 0	\$ 500	\$ 1,285	\$ 715	\$0	\$ 0		
	Total FY 2019-2022 Cost \$ 2,500								

87923

MPMS #:87923

Municipality: Charleston (Twp)

Title:US6 ov Tb Charleston Crk

Route:6

Section:108

A/Q Status: Exempt

Improvement Type: Safety Improvement

Exempt Code: Widen narw. pave. or recon brdgs (No addtl lanes)

Est. Let Date: 05/10/2018

Actual Let Date:05/10/2018

Geographic Limits: US 6 over Tributary to Charleston Creek, Charleston Township, BMS# 58 0006 0560 2240

Narrative: Bridge Rehabilitation on US Route 6 over Tributary to Charleston Creek in Charleston Township, Tioga County.

			TIP Progra	am Years (\$000)			
Phase	Fund	2019	2020	2021	2022	2nd 4 Years	3rd 4 Years
CON	HSIP	\$ 704	\$ 637	\$ 0	\$ 0	\$ 0	\$ 0
		\$ 704	\$ 637	\$ 0	\$ 0	\$ 0	\$ 0
		Total FY 2019	-2022 Cost \$	1,341			

A/Q Status: Exempt

Tioga

97571

MPMS #:97571

Municipality: Jackson (Twp) **Route:** 1022

Title:SR1022 ov Unnamed

--

Tributary to Hammond

Creek

Improvement Type:Bridge Replacement

Exempt Code:Widen narw. pave. or recon brdgs (No addtl lanes)

Est. Let Date: 02/14/2019

Actual Let Date:

Geographic Limits: State Route 1022 (North Road) over Unnamed Tributary to Hammond Creek, Jackson Township

Narrative: Bridge replacement on State Route 1022 (North Road) over Unnamed Tributary to Hammond Creek in Jackson

Township, Tioga County.

			TIP Progra	am Years (\$000)			
Phase	Fund	2019	2020	2021	2022	2nd 4 Years	3rd 4 Years
UTL	185	\$ 20	\$0	\$0	\$0	\$0	\$ 0
CON	185	\$ 50	\$ 100	\$0	\$ 0	\$0	\$ 0
		\$ 70	\$ 100	\$0	\$ 0	\$0	\$ 0
		Total FY 2019	-2022 Cost \$	170			

97573

MPMS #:97573

Municipality: Delmar (Twp)
Route: 3098

Title:SR3098 ov Tb E Br

Stony Fork Creek

Section:002

Section:024

A/Q Status: Exempt

Improvement Type:Bridge Replacement

Exempt Code: Widen narw. pave. or recon brdgs (No addtl lanes)

Est. Let Date:09/14/2017

Actual Let Date:09/14/2017

Geographic Limits: State Route 3098 (Knowlton Road) over Tributary to the East Branch of Stony Fork Creek, Delmar Township

Narrative: Bridge replacement on State Route 3098 (Knowlton Road) over Tributary to the East Branch of Stony Fork Creek in

Delmar Township, Tioga County.

TIP Program Years (\$000)							
Phase	Fund	2019	2020	2021	2022	2nd 4 Years	3rd 4 Years
CON	185	\$ 84	\$0	\$0	\$ 0	\$ 0	\$ 0
		\$ 84	\$ 0	\$ 0	\$ 0	\$ 0	\$ 0
		Total FY 2019	-2022 Cost \$	84			

Tioga

97574

MPMS #:97574

Run

Municipality: Clymer (Twp)

Title:SR4001 ovTb Wattles

Route:4001

Section:026

A/Q Status: Exempt

Improvement Type: Bridge Replacement

Exempt Code: Widen narw. pave. or recon brdgs (No addtl lanes)

Est. Let Date: 09/01/2021

Actual Let Date:

Geographic Limits: State Route 4001 (Wattles Run Road) over Tributary to Wattles Run, Clymer Township

Narrative: Bridge replacement on SR 4001 (Wattles Run Road) over Tributary to Wattles Run in Clymer Township, Tioga County.

TIP Program Years (\$000)										
Phase	Fund	2019	2020	2021	2022	2nd 4 Years	3rd 4 Years			
FD	185	\$ 0	\$ 0	\$ 10	\$ 0	\$0	\$ 0			
UTL	185	\$ 0	\$0	\$0	\$ 25	\$0	\$ 0			
ROW	185	\$ 0	\$0	\$ 20	\$ 0	\$0	\$ 0			
CON	185	\$ 0	\$ 0	\$0	\$ 75	\$ 75	\$ 0			
		\$ 0	\$0	\$ 30	\$ 100	\$ 75	\$ 0			
		Total FY 2019	-2022 Cost \$	130						

97669

MPMS #:97669

Municipality: Shippen (Twp)

Title:US 6 over Marsh Creek

Route:6

Section:127

A/Q Status: Exempt

Improvement Type:Bridge Rehabilitation

Exempt Code: Widen narw. pave. or recon brdgs (No addtl lanes)

Est. Let Date: 09/01/2019

Actual Let Date:

Geographic Limits: US 6 over Marsh Creek, Shippen Township, 58000602101014

Narrative: Bridge rehabilitation on US Route 6 over Marsh Creek in Shippen Township, Tioga County.

			TIP Progra	am Years (\$000)			
Phase	Fund	2019	2020	2021	2022	2nd 4 Years	3rd 4 Years
FD	185	\$ 20	\$0	\$0	\$ 0	\$0	\$ 0
UTL	185	\$0	\$ 20	\$ 0	\$ 0	\$ 0	\$ 0
ROW	185	\$ 20	\$0	\$0	\$ 0	\$ 0	\$ 0
CON	NHPP	\$0	\$ 600	\$ 0	\$ 0	\$ 0	\$0
		\$ 40	\$ 620	\$ 0	\$ 0	\$ 0	\$0
		Total FY 2019	-2022 Cost \$	660			

Tioga

97673

MPMS #:97673

Municipality: Gaines (Twp)

Title:US 6 over Long Run

Route:6

Section:128

A/Q Status: Exempt

Improvement Type: Bridge Rehabilitation

Exempt Code: Widen narw. pave. or recon brdgs (No addtl lanes)

Est. Let Date: 09/01/2021

Actual Let Date:

Geographic Limits: US 6 over Long Run, Gaines Township, 58000600740000

Narrative: Bridge rehabilitation on S.R 6 over Long Run in Gaines Township, Tioga County.

			TIP Progra	am Years (\$000)			
Phase	Fund	2019	2020	2021	2022	2nd 4 Years	3rd 4 Years
FD	185	\$0	\$ 10	\$ 0	\$ 0	\$ 0	\$ 0
UTL	185	\$ 0	\$ 0	\$ 20	\$ 0	\$ 0	\$ 0
ROW	185	\$ 0	\$ 10	\$0	\$ 0	\$ 0	\$ 0
CON	NHPP	\$ 0	\$ 0	\$0	\$ 250	\$ 250	\$ 0
		\$ 0	\$ 20	\$ 20	\$ 250	\$ 250	\$ 0
		Total FY 2019-	2022 Cost \$	290			

97674

MPMS #:97674

Municipality: Gaines (Twp)

Title: US6 over Phoenix Run

Route:6

Section:129

A/Q Status: Exempt

Improvement Type:Bridge Replacement

Exempt Code:Widen narw. pave. or recon brdgs (No addtl lanes)

Est. Let Date: 09/01/2021

Actual Let Date:

Geographic Limits: US 6 over Phoenix Run, Gaines Township, 58000600200000,

Narrative: Bridge replacement on S.R. 6 over Phoenix Run in Gaines Township, Tioga County.

			TIP Progra	am Years (\$000)			
Phase	Fund	2019	2020	2021	2022	2nd 4 Years	3rd 4 Years
FD	185	\$ 0	\$0	\$ 20	\$ 0	\$ 0	\$ 0
UTL	185	\$0	\$ 0	\$0	\$ 20	\$0	\$ 0
ROW	185	\$0	\$ 0	\$ 20	\$ 0	\$ 0	\$ 0
CON	NHPP	\$0	\$ 0	\$0	\$ 1,616	\$ 140	\$ 0
		\$0	\$ 0	\$ 40	\$ 1,636	\$ 140	\$ 0
		Total FY 2019-	2022 Cost \$	1,676			

Tioga

98478

MPMS #:98478

Crk

Municipality: Sullivan (Twp)

Title:SR2022 Ov Tb to Corey

Route:2022

Section:010

A/Q Status: Exempt

Improvement Type: Bridge Rehabilitation

Exempt Code: Widen narw. pave. or recon brdgs (No addtl lanes)

Est. Let Date: 09/01/2024

Actual Let Date:

Geographic Limits: State Route 2022 (Old State Road) over a Tributary to Corey Creek, Sullivan Township

Narrative: Bridge rehabilitation on S.R. 2022 (Old State Road) over a Tributary to Corey Creek in Sullivan Township, Tioga County

PE 1	und 2019 85	2020	202	1	2022	2nd 4 Years	3rd 4 Years
	85					Znu + Tears	ora 4 Years
TID 4	02	\$ 0	\$0	\$ 0	\$ 50	\$ 0	\$ 0
FD 1	85	\$ 0	\$ 0	\$ 0	\$ 0	\$ 10	\$ 0
UTL 1	85	\$ 0	\$ 0	\$0	\$ 0	\$ 20	\$ 0
ROW 1	85	\$ 0	\$ 0	\$0	\$ 0	\$ 20	\$ 0
CON 1	85	\$ 0	\$ 0	\$0	\$ 0	\$ 250	\$ 0
		\$ 0	\$ 0	\$0	\$ 50	\$ 300	\$ 0
	Total FY	2019-2022 (Cost \$ 50				

98515

MPMS #:98515

Municipality: Charleston (Twp)

Title:SR4039 ov Hills Creek

Route:4039

Section:006

A/Q Status: Exempt

Improvement Type: Bridge Rehabilitation

Exempt Code: Widen narw. pave. or recon brdgs (No addtl lanes)

Est. Let Date: 01/16/2020

Actual Let Date:

Geographic Limits: State Route 4039 (Hills Creek Road) over Hills Creek, Charleston Township, BMS 58403900900487

Narrative: Bridge rehabilitation on SR 4039 (Hills Creek Road) over Hills Creek in Charleston Township, Tioga County.

TIP Program Years (\$000) Phase Fund 2019 2020 2021 2022 2nd 4 Years CON 185 \$ 0 \$ 60 \$ 0 \$ 0 \$ 0	3rd 4 Years
	3rd 4 Years
CON 185 \$0 \$60 \$0 \$0	
	\$ 0
\$0 \$60 \$0 \$0	\$ 0
Total FY 2019-2022 Cost \$ 60	

Tioga

99107

MPMS #:99107 Municipality:Richmond (Twp)

Title:US6ovTb N Elk Run Route:6 Section:130 A/Q Status:Exempt

Improvement Type: Bridge Replacement Exempt Code: Widen narw. pave. or recon brdgs (No addtl lanes)

Est. Let Date: 09/01/2021 Actual Let Date:

Geographic Limits: US 6 over Tributary to North Elk Run, Richmond Township, BMS 58000607100294,

Narrative: Bridge replacement on US Route 6 over Tributary to North Elk Run in Richmond Township, Tioga County.

	TIP Program Years (\$000)											
Phase	Fund	2019	2020	2021	2022	2nd 4 Years	3rd 4 Years					
FD	185	\$ 0	\$ 10	\$0	\$ 0	\$0	\$ 0					
UTL	185	\$ 0	\$0	\$ 20	\$ 0	\$0	\$ 0					
ROW	185	\$ 0	\$ 20	\$ 0	\$ 0	\$0	\$ 0					
CON	NHPP	\$ 0	\$0	\$ 0	\$ 500	\$ 1,026	\$0					
		\$ 0	\$ 30	\$ 20	\$ 500	\$ 1,026	\$0					
Total FY 2019-2022 Cost \$ 550												

99162

MPMS #:99162 Municipality:Tioga (Twp)

Title:Tioga US 15 MCGR3 Route:15 Section:210 A/Q Status:Exempt

Improvement Type: Guiderail Improvement Exempt Code: Guardrails, median barriers, crash cushions

Est. Let Date: 07/12/2018 Actual Let Date:

Geographic Limits: US 15 from PA 414 to PA 287, Tioga, Richmond, Covington, Bloss and Liberty Townships and Blossburg and Mansfield Boroughs,

Narrative: Install High Tension Cable Median Barrier on US 15 from PA 414 to PA 287 in Tioga, Richmond, Covington, Bloss and Liberty Townships and Blossburg and Mansfield Boroughs

	TIP Program Years (\$000)											
Phase	Fund	2019	2020	2021	2022	2nd 4 Years	3rd 4 Years					
CON	HSIP	\$ 950	\$0	\$0	\$ 449	\$ 379	\$ 0					
		\$ 950	\$ 0	\$ 0	\$ 449	\$ 379	\$ 0					
	Total FY 2019-2022 Cost \$ 1,399											

Tioga

99164

MPMS #:99164

Municipality:

Title:SR15 Guide Sign Upgrade

Route:

Section:

A/Q Status: Exempt

Improvement Type: Signing

Exempt Code: Traf contl devc & oper assist - nonsignalization

Est. Let Date: 01/13/2021

Actual Let Date:

Geographic Limits: US 15, Liberty, Bloss, Covington, Richmond, Tioga and Lawrence Townships and Blossburg, Mansfield and

Lawrenceville Boroughs,

Narrative: Replace Major Guide Signs on US 15 in Liberty, Bloss, Covington, Richmond, Tioga and Lawrence Townships and

Blossburg, Mansfield and Lawrenceville Boroughs

	TIP Program Years (\$000)												
Phase	Fund	2019	2020	2021	2022	2nd 4 Years	3rd 4 Years						
CON	581	\$ 75	\$0	\$0	\$ 0	\$ 0	\$ 0						
		\$ 75	\$0	\$ 0	\$ 0	\$ 0	\$ 0						
		Total FY 2019	-2022 Cost \$	75									

99169

MPMS #:99169

Municipality:Lawrenceville (Boro)

Title:WaterTowerRdtoSR287

Route:49

Section:066

A/Q Status: Exempt

Improvement Type: Reconstruct

Exempt Code:Pavement resurfacing and/or rehabilitation

Est. Let Date: 01/17/2019

Actual Let Date:

Geographic Limits: PA 49 from Water Tower Road to PA 287, Lawrence Township and Lawrenceville Borough,

Narrative: Reconstruct PA 49 from Water Tower Road to PA 287 in Lawrence Township and Lawrenceville Borough, Tioga

County.

	TIP Program Years (\$000)											
Phase	Fund	2019	2020	2021	2022	2nd 4 Years	3rd 4 Years					
CON	581	\$ 1,700	\$ 773	\$ 0	\$ 0	\$ 0	\$ 0					
		\$ 1,700	\$ 773	\$0	\$ 0	\$ 0	\$ 0					
	Total FY 2019-2022 Cost \$ 2,473											

Tioga

99170

MPMS #:99170

Municipality: Tioga (Twp)

Title:SR15 to Mitchell Creek

Route:287

Section:146

A/Q Status: Exempt

Rd

Improvement Type:Restoration

Exempt Code:Pavement resurfacing and/or rehabilitation

Est. Let Date: 01/19/2023

Actual Let Date:

Geographic Limits: PA 287 from US 15 to Mitchell Creek Road, Tioga Township,

Narrative: Resurface S.R. 287 from S.R. 15 to Mitchell Creek Road in Tioga Township, Tioga County

	TIP Program Years (\$000)										
Phase	Fund	2019	2020	2021	2022	2nd 4 Years	3rd 4 Years				
PE	581	\$0	\$0	\$ 50	\$0	\$0	\$ 0				
FD	581	\$0	\$0	\$ 0	\$ 75	\$0	\$ 0				
CON	409	\$0	\$0	\$ 0	\$ 0	\$ 300	\$ 0				
		\$ 0	\$0	\$ 50	\$ 75	\$ 300	\$ 0				
	Total FY 2019-2022 Cost \$ 125										

99171

MPMS #:99171

Municipality: Westfield (Twp)

Title:Ladd Rd to SR 49

Route:349

Section:008

A/Q Status: Exempt

Improvement Type: Reconstruct

Exempt Code:Pavement resurfacing and/or rehabilitation

Est. Let Date: 10/01/2021

Actual Let Date:

Geographic Limits: PA 349 from Ladd Road to PA 49, Westfield Township and Westfield Borough,

Narrative: Reconstruct S.R. 349 from Ladd Road to S.R. 49 in Westfield Township and Westfield Borough, Tioga County

	TIP Program Years (\$000)											
Phase	Fund	2019	2020	2021	2022	2nd 4 Years	3rd 4 Years					
FD	581	\$ 175	\$0	\$ 0	\$ 0	\$ 0	\$ 0					
UTL	581	\$0	\$ 0	\$ 500	\$ 0	\$0	\$ 0					
ROW	581	\$ 175	\$ 0	\$ 0	\$ 0	\$0	\$ 0					
CON	581	\$0	\$0	\$ 0	\$ 2,124	\$ 4,876	\$ 0					
		\$ 350	\$ 0	\$ 500	\$ 2,124	\$ 4,876	\$ 0					
	Total FY 2019-2022 Cost \$ 2,974											

A/Q Status: Exempt

Tioga

99173

MPMS #:99173

Municipality:Liberty (Boro)

Title:SR15 to SR2005 Route:414

Section:059

Improvement Type: Reconstruct Exempt Code: Pavement resurfacing and/or rehabilitation

Est. Let Date: 08/22/2019 **Actual Let Date:**

Geographic Limits: PA 414 from US 15 to State Route 2005 (Water Street), Liberty Township and Liberty Borough,

Narrative: Reconstruct PA 414 from US 15 to State Route 2005 (Water Street) in Liberty Township and Liberty Borough, Tioga

County.

TIP Program Years (\$000)										
Phase	Fund	2019	2020	2021	2022	2nd 4 Years	3rd 4 Years			
CON	581	\$ 2,230	\$ 1,150	\$ 620	\$ 0	\$ 0	\$ 0			
		\$ 2,230	\$ 1,150	\$ 620	\$ 0	\$ 0	\$ 0			
		Total FY 2019	-2022 Cost \$	4,000						

99187

MPMS #:99187

Municipality:Lawrenceville (Boro)

Title:PA 49 to NY State Ln

Route:1015

Section:011

A/Q Status: Exempt

Improvement Type: Resurface

Exempt Code:Pavement resurfacing and/or rehabilitation

Est. Let Date: 03/29/2018

Actual Let Date:03/29/2018

Geographic Limits: SR 1015 from PA 49 to New York State Line,, Lawrenceville Boro.

Narrative: Resurface Roadway on SR 1015 (Main Street) from PA 49 to New York State Line in Lawrenceville Borough, Tioga

County.

	TIP Program Years (\$000)											
Phase	Fund	2019	2020	2021	2022	2nd 4 Years	3rd 4 Years					
CON	581	\$ 305	\$0	\$ 0	\$ 0	\$ 0	\$ 0					
		\$ 305	\$0	\$ 0	\$ 0	\$ 0	\$ 0					
	Total FY 2019-2022 Cost \$ 305											

Tioga

99365

MPMS #:99365

Municipality: Jackson (Twp)

Title:SR1013 ov Hammond

Route:1013

Section:012

A/Q Status: Exempt

Improvement Type:Bridge Improvement

Creek

Exempt Code: Widen narw. pave. or recon brdgs (No addtl lanes)

Est. Let Date: 09/01/2022

Actual Let Date:

Geographic Limits: State Route 1013 (Jackson Center Road) over Hammond Creek, Jackson Township

Narrative: Bridge replacement on S.R. 1013 (Jackson Center Road) over Hammond Creek in Jackson Township, Tioga County

		TIP Program Years (\$000)											
PE 1	und 2019	20	020	2021	2022	2nd 4 Years	3rd 4 Years						
	185	\$0	\$ 40	\$ 0	\$ 0	\$ 0	\$ 0						
FD 1	185	\$0	\$ 0	\$ 0	\$ 10	\$ 0	\$ 0						
UTL 1	185	\$0	\$ 0	\$ 0	\$ 20	\$ 0	\$ 0						
ROW 1	185	\$ 0	\$ 0	\$ 0	\$ 20	\$ 0	\$ 0						
CON 1	185	\$0	\$ 0	\$ 0	\$ 0	\$ 150	\$ 0						
		\$0	\$ 40	\$ 0	\$ 50	\$ 150	\$ 0						
Total FY 2019-2022 Cost \$ 90													

99367

MPMS #:99367

Municipality: Jackson (Twp)

Title:SR1022 ov Allen Creek

Route:1022

Section:025

A/Q Status: Exempt

Improvement Type: Bridge Replacement

#2

Exempt Code: Widen narw. pave. or recon brdgs (No addtl lanes)

Est. Let Date: 09/01/2020

Actual Let Date:

Geographic Limits: State Route 1022 (North Road) over Allen Creek, Jackson Township

Narrative: Bridge replacement on S.R. 1022 (North Road) over Allen Creek in Jackson Township, Tioga County.

	TIP Program Years (\$000)											
Phase	Fund	2019	2020	2021	2022	2nd 4 Years	3rd 4 Years					
FD	185	\$0	\$ 10	\$0	\$ 0	\$0	\$ 0					
UTL	185	\$0	\$ 20	\$ 0	\$ 0	\$0	\$0					
ROW	185	\$0	\$ 20	\$ 0	\$ 0	\$0	\$0					
CON	185	\$0	\$0	\$ 150	\$ 0	\$0	\$0					
		\$ 0	\$ 50	\$ 150	\$ 0	\$ 0	\$ 0					
	Total FY 2019-2022 Cost \$ 200											

Tioga

99368

MPMS #:99368

Municipality:Liberty (Twp)

Title:SR2011 ov Blockhouse

Route:2011

Section:002

A/Q Status: Exempt

Improvement Type: Bridge Improvement

Crk

Exempt Code: Widen narw. pave. or recon brdgs (No addtl lanes)

Est. Let Date: 09/01/2024

Actual Let Date:

Geographic Limits: State Route 2011 (Alexander Road) over Blockhouse Creek, Liberty Township

Narrative: Bridge replacement on S.R. 2011 (Alexander Road) over Blockhouse Creek in Liberty Township, Tioga County

	TIP Program Years (\$000)											
Phase	Fund	2019	2020	2021	2022	2nd 4 Years	3rd 4 Years					
PE	185	\$ 0	\$0	\$ 0	\$ 50	\$0	\$0					
FD	185	\$ 0	\$ 0	\$ 0	\$ 0	\$ 10	\$0					
UTL	185	\$ 0	\$ 0	\$0	\$ 0	\$ 20	\$0					
ROW	185	\$ 0	\$ 0	\$0	\$ 0	\$ 20	\$ 0					
CON	185	\$ 0	\$ 0	\$0	\$ 0	\$ 150	\$ 0					
		\$ 0	\$ 0	\$0	\$ 50	\$ 200	\$ 0					
	Total FY 2019-2022 Cost \$ 50											

99377

MPMS #:99377

 ${\bf Municipality:} Charleston (Twp)$

Title:SR3009ovCharlestonCreek

Route:3009

Section:017

A/Q Status: Exempt

Improvement Type:Bridge Rehabilitation

Exempt Code: Widen narw. pave. or recon brdgs (No addtl lanes)

Est. Let Date: 02/28/2019

Actual Let Date:

Geographic Limits: State Route 3009 (Round Top Road) over Charleston Creek, Charleston Township

Narrative: Bridge superstructure rehabilitation on State Route 3009 (Round Top Road) over Charleston Creek in Charleston

Township, Tioga County.

•			TID D	T 7 (0000)						
TIP Program Years (\$000)										
Phase	Fund	2019	2020	2021	2022	2nd 4 Years	3rd 4 Years			
CON	185	\$ 200	\$ 130	\$0	\$ 0	\$ 0	\$ 0			
		\$ 200	\$ 130	\$0	\$ 0	\$0	\$ 0			
	,	Total FY 2019	-2022 Cost \$	330						

Tioga

99387

MPMS #:99387

Municipality: Delmar (Twp)

Title: Dantz Run to PA 287

Route:6

Section:065

A/Q Status: Exempt

Improvement Type: Resurface

Exempt Code: Pavement resurfacing and/or rehabilitation

Est. Let Date: 10/10/2019

Actual Let Date:

Geographic Limits: Dantz Run to PA 287, Delmar Township, Seg 0300/0000 to 0420/1100

Narrative: Resurface US 6 from Dantz Run to PA 287 in Delmar Township, Tioga County.

TIP Program Years (\$000)										
Phase	Fund	2019	2020	2021	2022	2nd 4 Years	3rd 4 Years			
CON	NHPP	\$0	\$ 1,217	\$ 973	\$ 0	\$ 0	\$ 0			
CON	581	\$ 0	\$0	\$ 1,655	\$ 3,155	\$ 0	\$ 0			
		\$ 0	\$ 1,217	\$ 2,628	\$ 3,155	\$ 0	\$ 0			
	Total FY 2019-2022 Cost \$ 7,000									

99388

MPMS #:99388

Municipality: Deerfield (Twp)

Title: East St to Renkin St

Route:49

Section:070

A/Q Status: Exempt

Improvement Type: Resurface

Exempt Code:Pavement resurfacing and/or rehabilitation

Est. Let Date: 01/01/2023 Actual Let Date:

Geographic Limits: PA 49 from East St to Renkin St, Deerfield and Osceola Townships, Seg 0280/0000 to 0390/2681

Narrative: Resurface S.R. 49 from East Street to Renkin Street in Deerfield and Osceola Townships, Tioga County

	TIP Program Years (\$000)										
Phase	Fund	2019	2020	2021	2022	2nd 4 Years	3rd 4 Years				
FD	581	\$ 0	\$0	\$0	\$ 10	\$0	\$ 0				
CON	409	\$0	\$0	\$ 0	\$ 0	\$ 3,700	\$ 0				
		\$0	\$0	\$0	\$ 10	\$ 3,700	\$ 0				
Total FY 2019-2022 Cost \$ 10											

Tioga

99413

MPMS #:99413

Municipality: Delmar (Twp)

Title:SR3023ovHeiseRun#2

Route:3023

Section:003

A/Q Status: Exempt

Improvement Type: Bridge Improvement

Exempt Code:Widen narw. pave. or recon brdgs (No addtl lanes)

Est. Let Date: 01/16/2025

Actual Let Date:

Geographic Limits: State Route 3023 (Heise Run Road) over Heise Run, Delmar Township

Narrative: Bridge rehabilitation on State Route 3023 (Heise Run Road) over Heise Run in Delmar Township, Tioga County

	TIP Program Years (\$000)										
Phase	Fund	2019	2020	2021	2022	2nd 4 Years	3rd 4 Years				
PE	185	\$ 20	\$0	\$ 0	\$0	\$0	\$ 0				
FD	185	\$0	\$ 10	\$0	\$ 0	\$0	\$ 0				
UTL	185	\$ 0	\$ 20	\$ 0	\$ 0	\$0	\$ 0				
ROW	185	\$ 0	\$ 20	\$ 0	\$ 0	\$0	\$ 0				
		\$ 20	\$ 50	\$ 0	\$ 0	\$0	\$ 0				
		Total FY 2019	-2022 Cost \$	70							

99414

MPMS #:99414

Municipality: Delmar (Twp)

Title:SR3023ovHeiseRun

Route:3023

Section:004

A/Q Status: Exempt

 ${\bf Improvement\ Type:} Bridge\ Improvement$

Exempt Code:Widen narw. pave. or recon brdgs (No addtl lanes)

Est. Let Date: 01/16/2025

Actual Let Date:

Geographic Limits: State Route 3023 (Heise Run Road) over Heise Run, Delmar Township

Narrative: Bridge rehabilitation on S.R. 3023 (Heise Run Road) over Heise Run in Delmar Township, Tioga County

			TIP Progr	am Years (\$000)			
Phase	Fund	2019	2020	2021	2022	2nd 4 Years	3rd 4 Years
PE	185	\$ 20	\$0	\$0	\$ 0	\$ 0	\$0
FD	185	\$0	\$0	\$ 10	\$ 0	\$0	\$0
ROW	185	\$0	\$0	\$ 20	\$ 0	\$0	\$0
		\$ 20	\$0	\$ 30	\$ 0	\$ 0	\$0
		Total FY 2019	-2022 Cost \$	50			

Tioga

99415

MPMS #:99415

Municipality:Clymer (Twp)

Title:SR4001 ov Potter Brook

Route:4001

Section:027

A/Q Status: Exempt

Improvement Type: Bridge Improvement

Exempt Code:Widen narw. pave. or recon brdgs (No addtl lanes)

Est. Let Date: 01/16/2025

Actual Let Date:

Geographic Limits: State Route 4001 (Potter Brook Road) over Potter Brook, Clymer Township

Narrative: Bridge replacement on S.R. 4001 (Potter Brook Road) over Potter Brook in Clymer Township, Tioga County.

			TIP Progra	am Years (\$000)			
Phase	Fund	2019	2020	2021	2022	2nd 4 Years	3rd 4 Years
PE	185	\$ 0	\$ 0	\$ 40	\$0	\$0	\$ 0
FD	185	\$ 0	\$0	\$0	\$ 0	\$ 10	\$ 0
UTL	185	\$0	\$ 0	\$ 0	\$ 0	\$ 20	\$ 0
ROW	185	\$0	\$ 0	\$ 0	\$ 0	\$ 20	\$ 0
CON	185	\$ 0	\$0	\$ 0	\$ 0	\$ 150	\$ 0
		\$ 0	\$0	\$ 40	\$ 0	\$ 200	\$ 0
		Total FY 2019-	2022 Cost \$	40			

99416

MPMS #:99416

Municipality:Farmington(Twp)

Title:SR4027ovBrCummingsCr

Route:4027

Section:006

A/Q Status: Exempt

Improvement Type:Bridge Improvement

Exempt Code: Widen narw. pave. or recon brdgs (No addtl lanes)

Est. Let Date: 09/01/2023

Actual Let Date:

Geographic Limits: State Route 4027 (Cummings Creek Road) over Branch of Cummings Creek, Farmington Township

Narrative: Bridge replacement on S.R. 4027 (Cummings Creek Road) over Branch of Cummings Creek in Farmington Township,

Tioga County

			TIP Progra	am Years (\$000)			
Phase	Fund	2019	2020	2021	2022	2nd 4 Years	3rd 4 Years
PE	185	\$ 0	\$0	\$ 40	\$0	\$ 0	\$ 0
FD	185	\$ 0	\$0	\$ 0	\$ 0	\$ 10	\$ 0
UTL	185	\$0	\$ 0	\$0	\$ 0	\$ 20	\$ 0
ROW	185	\$0	\$ 0	\$0	\$ 0	\$ 20	\$ 0
CON	185	\$0	\$0	\$0	\$ 0	\$ 150	\$ 0
		\$0	\$ 0	\$ 40	\$ 0	\$ 200	\$0
		Total FY 2019-	2022 Cost \$	40			

Tioga

99424

MPMS #:99424

Municipality: Mansfield (Boro)

Title:Sassafras Street to Old Mainesburg Rd

Route:6

Section:136

A/Q Status: Exempt

Improvement Type: Reconstruct

Exempt Code:Pavement resurfacing and/or rehabilitation

Est. Let Date: 01/11/2024

Actual Let Date:

Geographic Limits: US 6 from Sassafras Street to 0.5 miles East of Old Mainsburg Road, Mansfield Borough and Richmond Township,

Narrative: Reconstruct US 6 from Sassafras Street to 0.5 miles East of Old Mainsburg Road in Mansfield Borough and Richmond Township

			TIP Progra	am Years (\$000)			
Phase	Fund	2019	2020	2021	2022	2nd 4 Years	3rd 4 Years
PE	581	\$ 0	\$ 100	\$ 375	\$0	\$0	\$0
FD	STP	\$ 0	\$ 0	\$0	\$ 150	\$ 200	\$ 0
UTL	581	\$ 0	\$ 0	\$0	\$ 0	\$ 350	\$0
ROW	581	\$ 0	\$ 0	\$0	\$ 0	\$ 150	\$0
CON	NHPP	\$ 0	\$ 0	\$0	\$ 0	\$ 3,800	\$0
CON	STP	\$ 0	\$ 0	\$0	\$ 0	\$ 2,200	\$ 0
		\$ 0	\$ 100	\$ 375	\$ 150	\$ 6,700	\$0
		Total FY 2019	-2022 Cost \$	625			

99426

MPMS #:99426

Municipality: Richmond (Twp)

Title:Old Mainesburg Rd to

Route:6

Section:137

A/Q Status: Exempt

Strange Rd

Improvement Type: Resurface

Exempt Code: Pavement resurfacing and/or rehabilitation

Est. Let Date: 01/01/2024

Actual Let Date:

 $\textbf{Geographic Limits:} \textbf{US} \ 6 \ \text{from} \ 0.5 \ \text{miles East of Old Mainsburg Road to Strange Road} \ , \ \textbf{Richmond and Sullivan Townships}, \ \textbf{Mansfield} \ .$

Borough

Narrative: Resurface S.R. 6 from 0.5 miles East of Old Mainsburg Road to Strange Road in Richmond and Sullivan Townships and Mansfield Borough, Tioga County

			TIP Progra	am Years (\$000)			
Phase	Fund	2019	2020	2021	2022	2nd 4 Years	3rd 4 Years
PE	581	\$ 0	\$ 200	\$ 375	\$0	\$ 0	\$ 0
FD	STP	\$ 0	\$0	\$0	\$ 169	\$ 273	\$ 0
UTL	581	\$ 0	\$ 0	\$ 0	\$ 0	\$ 500	\$ 0
ROW	581	\$ 0	\$ 0	\$ 0	\$ 0	\$ 455	\$ 0
CON	NHPP	\$ 0	\$ 0	\$ 0	\$ 0	\$ 432	\$ 0
CON	STP	\$ 0	\$ 0	\$ 0	\$ 0	\$ 4,480	\$ 0
CON	581	\$ 0	\$ 0	\$ 0	\$ 0	\$ 6,089	\$ 0
		\$ 0	\$ 200	\$ 375	\$ 169	\$ 12,229	\$ 0
		Total FY 2019-	2022 Cost \$	744			

Draft

Current Date: 5/21/18

Tioga

Tioga

99427

MPMS #:99427 Municipality:Blossburg (Boro)

Title: Tioga River to SR2005 Route: 15 Section: 187 A/Q Status: Exempt

Improvement Type: Resurface Exempt Code: Pavement resurfacing and/or rehabilitation

Est. Let Date: 01/01/2023 Actual Let Date:

Geographic Limits: US 15 from SR 2005 (Williamson Road) to Tioga River, Blossburg Borough and Covington and Richmond Townships

Narrative: Resurface US 15 from S.R. 2005 (Williamson Road) to Tioga River in Blossburg Borough, Covington and Richmond

Townships, Tioga County

	TIP Program Years (\$000)										
Phase	Fund	2019	2020	2021	2022	2nd 4 Years	3rd 4 Years				
FD	581	\$0	\$0	\$ 0	\$ 15	\$0	\$ 0				
CON	409	\$0	\$0	\$0	\$ 0	\$ 4,350	\$ 0				
		\$0	\$0	\$ 0	\$ 15	\$ 4,350	\$ 0				
Total FY 2019-2022 Cost \$ 15											

101285

MPMS #:101285 Municipality:Mansfield (Boro)

Title: Main St to Decker St Route: 2005 Section: 014 A/Q Status: Exempt

Improvement Type: Reconstruct Exempt Code: Pavement resurfacing and/or rehabilitation

Est. Let Date: 01/11/2024 Actual Let Date:

Geographic Limits: State Route 2005 (Main Street) from Main Street to Corey Street, Mansfield Borough

Narrative: Reconstruct S.R. 2005 (Main Street) from Main Street to Corey Street in Mansfield Borough, Tioga County.

			TIP Progra	am Years (\$000)			
Phase	Fund	2019	2020	2021	2022	2nd 4 Years	3rd 4 Years
PE	581	\$0	\$ 75	\$ 0	\$0	\$ 0	\$ 0
FD	581	\$0	\$ 0	\$ 75	\$ 0	\$0	\$ 0
UTL	581	\$ 0	\$ 0	\$ 0	\$ 100	\$0	\$ 0
CON	STP	\$ 0	\$ 0	\$ 0	\$ 0	\$ 591	\$ 0
CON	581	\$ 0	\$ 0	\$ 0	\$ 0	\$ 3,909	\$ 0
		\$ 0	\$ 75	\$ 75	\$ 100	\$ 4,500	\$ 0
		Total FY 2019	-2022 Cost \$	250			

Tioga

101292

MPMS #:101292 Municipality: Charleston (Twp)

Title:US6 & PA660 Route:6 Section:134 A/Q Status:Exempt

Intersection

Improvement Type:Intersection Improvement Exempt Code:Safety improvement program

Est. Let Date: 09/01/2023 Actual Let Date:

Geographic Limits: US 6, PA 660, and SR 4002 (Charleston Rd) intersection, Charleston Township

Narrative: Intersection realignment at US 6, PA 660, and SR 4002 (Charleston Rd) in Charleston Township, Tioga County

	TIP Program Years (\$000)										
Phase	Fund	2019	2020	2021	2022	2nd 4 Years	3rd 4 Years				
PE	HSIP	\$ 250	\$ 250	\$ 0	\$0	\$ 0	\$ 0				
FD	HSIP	\$ 0	\$ 92	\$ 179	\$ 0	\$ 0	\$ 0				
UTL	HSIP	\$ 0	\$ 0	\$ 150	\$ 0	\$ 0	\$ 0				
ROW	HSIP	\$0	\$ 0	\$ 150	\$ 0	\$ 0	\$ 0				
CON	HSIP	\$ 0	\$ 0	\$ 0	\$ 0	\$ 1,558	\$ 0				
CON	NHPP	\$ 0	\$ 0	\$ 0	\$ 0	\$ 1,042	\$ 0				
CON	STP	\$ 0	\$ 0	\$ 0	\$ 0	\$ 400	\$ 0				
		\$ 250	\$ 342	\$ 479	\$ 0	\$ 3,000	\$ 0				
	,	Total FY 2019-	-2022 Cost \$	1,071							

101335

MPMS #:101335 Municipality:Tioga (Twp)

Title: Welcome Center to NY Route: 15 Section: 186 A/Q Status: Exempt

Line

Improvement Type: Resurface Exempt Code: Pavement resurfacing and/or rehabilitation

Est. Let Date: 01/20/2022 Actual Let Date:

Geographic Limits: US 15 NB and SB from Welcome Center to New York State Line Tioga and Lawrence Townships and Lawrence ville

Borough

Narrative: Resurface S.R. 15 Southbound and Northbound from Welcome Center to New York State Line in Tioga and Lawrence

Townships and Lawrenceville Borough

TIP Program Years (\$000)											
Phase	Fund	2019	2020	2021	2022	2nd 4 Years	3rd 4 Years				
FD	581	\$0	\$0	\$ 25	\$ 0	\$ 0	\$ 0				
CON	NHPP	\$0	\$0	\$0	\$ 2,366	\$ 690	\$ 0				
CON	STP	\$ 0	\$0	\$0	\$ 0	\$ 1,354	\$ 0				
		\$ 0	\$0	\$ 25	\$ 2,366	\$ 2,044	\$ 0				
	ŗ	Fotal FY 2019	-2022 Cost \$	2,391							

Tioga

102014

MPMS #:102014 Municipality: Wellsboro (Boro)

Title:US6 ov Morris Branch Route:6 Section:066 A/Q Status:Exempt

Est. Let Date: 07/11/2019 Actual Let Date: Geographic Limits: US 6 over Morris Branch, Wellsboro Borough

Narrative: Bridge rehabilitation on US Route 6 over Morris Branch in Wellsboro Borough, Tioga County.

	TIP Program Years (\$000)									
Phase	Fund	2019	2020	2021	2022	2nd 4 Years	3rd 4 Years			
CON	NHPP	\$ 1,029	\$ 350	\$0	\$ 0	\$ 0	\$ 0			
CON	STP	\$ 249	\$ 0	\$0	\$ 0	\$ 0	\$ 0			
		\$ 1,278	\$ 350	\$0	\$ 0	\$ 0	\$ 0			
	Total FY 2019-2022 Cost \$ 1,628									

102033

MPMS #:102033 Municipality: Middlebury (Twp)

Title:SR4027ovTrbCrookedCrk Route:4027 Section:005 A/Q Status:Exempt

Improvement Type: Bridge Replacement Exempt Code: Widen narw. pave. or recon brdgs (No addtl lanes)

Est. Let Date: 01/21/2021 Actual Let Date:

Geographic Limits: SR 4027 (Cummings Creek Road) over Tributary to Crooked Creek, Middlebury Township

Narrative: Bridge replacement on S.R. 4027 (Cummings Creek Road) over Tributary to Crooked Creek in Middlebury Township,

Tioga County.

	TIP Program Years (\$000)									
Phase	Fund	2019	2020	2021	2022	2nd 4 Years	3rd 4 Years			
FD	185	\$ 10	\$ 0	\$ 0	\$ 0	\$ 0	\$ 0			
UTL	185	\$ 0	\$ 20	\$0	\$ 0	\$0	\$ 0			
ROW	185	\$ 20	\$0	\$0	\$ 0	\$0	\$ 0			
CON	185	\$ 0	\$ 50	\$ 100	\$ 0	\$0	\$ 0			
		\$ 30	\$ 70	\$ 100	\$ 0	\$0	\$ 0			
	Total FY 2019-2022 Cost \$ 200									

Tioga

104093

MPMS #:104093 Municipality:Covington (Twp)

Title:T-706 ov Marvin Crk Route: Section:RBR A/Q Status:Exempt

Improvement Type: Bridge Replacement Exempt Code: Widen narw. pave. or recon brdgs (No addtl lanes)

Est. Let Date: 01/10/2019 Actual Let Date:

Geographic Limits: T-706 (Palmer Rd) over Marvin Creek, Covington Township

Narrative: Bridge replacement on T-706 (Palmer Rd) over Marvin Creek in Covington Township, Tioga County.

	-					•					
	TIP Program Years (\$000)										
Phase	Fund	2019	2020	2021	2022	2nd 4 Years	3rd 4 Years				
CON	183	\$ 287	\$0	\$ 0	\$ 0	\$ 0	\$ 0				
CON	LOC	\$ 72	\$0	\$ 0	\$ 0	\$ 0	\$ 0				
		\$ 359	\$0	\$ 0	\$ 0	\$ 0	\$ 0				
Total FY 2019-2022 Cost \$ 359											

104651

MPMS #:104651 Municipality:Brookfield (Twp)

Title:T-723 Brookfield Twp Route: Section:RBR A/Q Status:Exempt

RBR

Improvement Type:Bridge Replacement Exempt Code:Widen narw. pave. or recon brdgs (No addtl lanes)

Est. Let Date: 01/17/2019 Actual Let Date:

Geographic Limits: T-723 (Scott Road) over North Fork of Cowanesque River, Brookfield Township

Narrative: Bridge replacement on T-723 (Scott Road) over North Fork of Cowanesque River in Brookfield Township, Tioga

County.

	TIP Program Years (\$000)									
Phase	Fund	2019	2020	2021	2022	2nd 4 Years	3rd 4 Years			
CON	183	\$ 40	\$ 360	\$ 0	\$0	\$ 0	\$ 0			
CON	LOC	\$ 10	\$ 90	\$0	\$ 0	\$ 0	\$ 0			
		\$ 50	\$ 450	\$0	\$ 0	\$ 0	\$ 0			
Total FY 2019-2022 Cost \$ 500										

Tioga

105066

MPMS #:105066 Municipality:Delmar (Twp)

Title:Marsh Creek Greenway Route: Section:MCG A/Q Status:Exempt

Improvement Type: Transportation

Enhancement

Exempt Code:Bicycle and pedestrian facilities

Est. Let Date: 08/01/2021

Actual Let Date:

Geographic Limits: Wellsboro Borough and Delmar Township, Paralleling SR6 and SR287, Pine Creek Rail Trail Northern Terminus

Narrative: The Pine Creek Rail Trail Northern Terminus Trail Construction in Wellsboro Borough and Delmar Township

TIP Program Years (\$000)										
Phase	Fund	2019	2020	2021	2022	2nd 4 Years	3rd 4 Years			
PE	CAQ	\$ 460	\$ 472	\$ 0	\$0	\$ 0	\$ 0			
CON	PRIV	\$ 0	\$0	\$ 0	\$ 0	\$ 0	\$ 7,000			
		\$ 460	\$ 472	\$ 0	\$ 0	\$ 0	\$ 7,000			
Total FY 2019-2022 Cost \$ 932										

106164

MPMS #:106164 Municipality:Bloss (Twp)

Title:Mt Top Rd to SR 2016 Route: 2023 Section: 020 A/Q Status: Exempt

Improvement Type: Resurface Exempt Code: Pavement resurfacing and/or rehabilitation

Est. Let Date: 07/01/2019 Actual Let Date:

Geographic Limits: SR 2023 (Lower Arnot Rd) from SR 2016 (Arnot Rd) to South of the Liberty Township Line , Liberty and Bloss Township, Tioga County, 0020/0231 to 0060/1718

Narrative: Resurfacing on SR 2023 (Lower Arnot Rd) from SR 2016 (Arnot Rd) to South of the Liberty Township Line in Liberty and Bloss Township, Tioga County.

	TIP Program Years (\$000)									
Phase	Fund	2019	2020	2021	2022	2nd 4 Years	3rd 4 Years			
CON	581	\$ 430	\$0	\$0	\$ 0	\$ 0	\$ 0			
		\$ 430	\$0	\$ 0	\$ 0	\$ 0	\$ 0			
Total FY 2019-2022 Cost \$ 430										

Tioga

106234

MPMS #:106234

Crk

Municipality: Chatham (Twp)

Title:SR249 ov Trib. Crooked

Route:249

Section:027

A/Q Status: Exempt

Improvement Type: Bridge Replacement

Exempt Code: Widen narw. pave. or recon brdgs (No addtl lanes)

Est. Let Date: 01/18/2024

Actual Let Date:

Geographic Limits: SR249 over Trb Crooked Creek, Chatham Township

Narrative: Bridge replacement on SR 249 over Tributary Crooked Creek in Chatham Township, Tioga County.

	TIP Program Years (\$000)								
Phase	Fund	2019	2020	2021	2022	2nd 4 Years	3rd 4 Years		
FD	185	\$0	\$0	\$ 20	\$ 0	\$ 0	\$ 0		
UTL	185	\$ 0	\$ 0	\$ 20	\$ 0	\$0	\$ 0		
ROW	185	\$ 0	\$ 0	\$ 20	\$ 0	\$0	\$ 0		
CON	185	\$ 0	\$ 0	\$ 0	\$ 250	\$ 250	\$ 0		
		\$ 0	\$ 0	\$ 60	\$ 250	\$ 250	\$ 0		
Total FY 2019-2022 Cost \$ 310									

106235

MPMS #:106235

Municipality: Union (Twp)

Title:SR414 ov W Mill Creek

Route:414

Section:064

A/Q Status: Exempt

Improvement Type: Bridge Replacement

Exempt Code: Widen narw. pave. or recon brdgs (No addtl lanes)

Est. Let Date:01/18/2024 **Actual Let Date:**

Geographic Limits: SR414 over West Mill Creek, Union Township

Narrative: Bridge replacement on SR414 over West Mill Creek in Union Township

	TIP Program Years (\$000)								
Phase	Fund	2019	2020	2021	2022	2nd 4 Years	3rd 4 Years		
PE	185	\$ 0	\$ 0	\$ 50	\$ 0	\$ 0	\$ 0		
FD	185	\$ 0	\$ 0	\$0	\$ 0	\$ 10	\$ 0		
UTL	185	\$ 0	\$ 0	\$0	\$ 0	\$ 20	\$ 0		
ROW	185	\$ 0	\$ 0	\$0	\$ 0	\$ 20	\$ 0		
CON	185	\$0	\$ 0	\$0	\$ 0	\$ 700	\$ 0		
		\$ 0	\$ 0	\$ 50	\$ 0	\$ 750	\$ 0		
Total FY 2019-2022 Cost \$ 50									

Tioga

106236

MPMS#:106236

Municipality: Elkland (Boro)

Title:SR4021 ov Cowanesque

Route:4021

Section:007

A/Q Status: Exempt

River

Improvement Type:Bridge Improvement

Exempt Code: Widen narw. pave. or recon brdgs (No addtl lanes)

Est. Let Date: 09/01/2022

Actual Let Date:

Geographic Limits: SR 4021 (S Buffalo Street) over Cowanesque River, Elkland Borough

Narrative: Bridge replacement on SR 4021 (S Buffalo Street) over Cowanesque River in Elkland Borough, Tioga County

TIP Program Years (\$000)									
Phase	Fund	2019	2020	2021	2022	2nd 4 Years	3rd 4 Years		
PE	185	\$0	\$0	\$ 120	\$0	\$ 0	\$ 0		
FD	185	\$0	\$ 0	\$ 0	\$ 50	\$ 0	\$ 0		
UTL	185	\$0	\$ 0	\$0	\$ 20	\$ 0	\$ 0		
ROW	185	\$0	\$ 0	\$0	\$ 20	\$ 0	\$ 0		
CON	BOF	\$0	\$ 0	\$0	\$ 0	\$ 2,223	\$ 0		
		\$0	\$ 0	\$ 120	\$ 90	\$ 2,223	\$ 0		
Total FY 2019-2022 Cost \$ 210									

108142

MPMS #:108142

Municipality:Tioga (Twp)

Title:Tioga SR 15 Bridge

Route:15

Section:196

A/Q Status: Exempt

Preservation

Improvement Type:Bridge Preservation

Activities

Exempt Code: Widen narw. pave. or recon brdgs (No addtl lanes)

Est. Let Date:01/07/2021 Actual Let Date:

Geographic Limits: SR 15 over Mill Creek, Tioga Township

Narrative: Bridge epoxy on SR 15 over Mill Creek in Tioga Township

_	U							
	TIP Program Years (\$000)							
	Phase	Fund	2019	2020	2021	2022	2nd 4 Years	3rd 4 Years
	CON	185	\$ 0	\$ 0	\$ 295	\$ 700	\$ 0	\$ 0
			\$ 0	\$ 0	\$ 295	\$ 700	\$ 0	\$ 0
	Total FY 2019-2022 Cost \$ 995							

Tioga

110158

MPMS #:110158 Municipality:Bloss (Twp)

Title:Tioga Bridge Contract Route:15 Section:203 A/Q Status:Exempt

Improvement Type:Bridge Improvement Exempt Code:Widen narw. pave. or recon brdgs (No addtl lanes)

Est. Let Date: 09/01/2019 Actual Let Date:

Geographic Limits: 2 Bridges on SR 15 and SR 2005 (Milk Plant Road), Bloss and Liberty Township

Narrative: Bridge preservation on two bridges on SR 15 and SR 2005 (Milk Plant Road) in Bloss and Liberty Township

	TIP Program Years (\$000)											
Phase Fund 2019 2020 2021 2022 2nd 4 Years 3rd 4 Y												
PE	185	\$ 20	\$0	\$ 0	\$0	\$0	\$ 0					
FD	185	\$0	\$ 5	\$0	\$ 0	\$0	\$ 0					
CON	NHPP	\$0	\$ 267	\$ 250	\$ 0	\$0	\$ 0					
		\$ 20	\$ 272	\$ 250	\$ 0	\$0	\$ 0					
Total FY 2019-2022 Cost \$ 542												

110236

ent

Type

:Brid

Impro veme nt

Exem pt Code :Wid

narw. pave. or recon brdgs (No addtl lanes) MPMS #:110236 Municipality:Farmington(Twp)

Title:SR4027 over Tributary to Route:4027 Section:010 A/O Status:Exempt

Cummings Creek

Impr te:01/12/2023 Actual Let Date:

ovem Geographic Limits: SR 4027 (Cummings Creek Road) over Tribu

Geographic Limits: SR 4027 (Cummings Creek Road) over Tributary to Cummings Creek, Farmington Township, Tioga County

BNagratiplexement on S.R. 4027 (Cummings Creek Road) over Tributary to Cummings Creek in Farmington Township,

Tioga County

	TIP Program Years (\$000)											
Phase	Fund	2019	2020	2021	2022	2nd 4 Years	3rd 4 Years					
PE	185	\$0	\$ 40	\$ 0	\$0	\$ 0	\$ 0					
FD	185	\$0	\$0	\$0	\$ 10	\$0	\$ 0					
UTL	185	\$ 0	\$ 0	\$ 0	\$ 20	\$ 0	\$ 0					
ROW	185	\$0	\$0	\$ 0	\$ 20	\$ 0	\$ 0					
CON	185	\$0	\$0	\$ 0	\$ 0	\$ 150	\$ 0					
		\$ 0	\$ 40	\$ 0	\$ 50	\$ 150	\$ 0					
	Total FY 2019-2022 Cost \$ 90											

. L e t D a

E s t

Wyoming

10137

MPMS #:10137

Creek

Municipality: Nicholson (Twp)

Title:SR 1015 over Fieldbrook

Route:1015

Section:770

A/Q Status: Exempt

Improvement Type: Bridge Rehabilitation

Exempt Code: Widen narw. pave. or recon brdgs (No addtl lanes)

Est. Let Date: 10/01/2024

Actual Let Date:

Geographic Limits: Wyoming County, Nicholson Township, State Route 1015 (Field Brook Road)

Narrative: Bridge rehabilitation on State Route 1015 over Fieldbrook Creek in Nicholson Township, Wyoming County.

	TIP Program Years (\$000)										
Phase	Fund	2019	2020	2021	2022	2nd 4 Years	3rd 4 Years				
PE	185	\$0	\$0	\$ 350	\$0	\$ 0	\$ 0				
FD	581	\$0	\$0	\$ 0	\$ 0	\$ 300	\$ 0				
CON	581	\$0	\$0	\$ 0	\$ 0	\$ 1,150	\$ 0				
		\$0	\$0	\$ 350	\$ 0	\$ 1,450	\$0				
	Total FY 2019-2022 Cost \$ 350										

10138

MPMS#:10138

Municipality: Clinton (Twp)

Title:SR 2012 over

Route:2012

Section:772

A/Q Status: Exempt

Tunkhannock Creek

Improvement Type:Bridge Rehabilitation

Exempt Code: Widen narw. pave. or recon brdgs (No addtl lanes)

Est. Let Date: 10/22/2020

Actual Let Date:

Geographic Limits: Wyoming County, Clinton Township, State Route 2012 (Lithia Valley Road)

Narrative: Bridge rehabilitation on State Route 2012 (Lithia Valley Road) over Branch of Tunkhannock Creek in Clinton

Township, Wyoming County.

	TIP Program Years (\$000)											
Phase	Fund	2019	2020	2021	2022	2nd 4 Years	3rd 4 Years					
FD	BOF	\$ 260	\$0	\$ 0	\$0	\$ 0	\$ 0					
FD	185	\$ 40	\$0	\$ 0	\$ 0	\$0	\$ 0					
CON	BOF	\$0	\$0	\$ 640	\$ 0	\$0	\$ 0					
CON	185	\$0	\$0	\$ 160	\$ 0	\$0	\$ 0					
		\$ 300	\$0	\$ 800	\$ 0	\$0	\$ 0					
	Total FY 2019-2022 Cost \$ 1,100											

Wyoming

10139

MPMS #:10139

Creek

Municipality: Meshoppen (Boro)

Title:SR 267 over Meshoppen

Route:267

Section:770

A/Q Status: Exempt

Improvement Type: Bridge Replacement

Exempt Code: Widen narw. pave. or recon brdgs (No addtl lanes)

Est. Let Date: 10/10/2024

Actual Let Date:

Geographic Limits: Wyoming County, Meshoppen Borough, State Route 267 (Main Street)

Narrative: Bridge replacement on State Route 267 (Main Street) over Meshoppen Creek in Meshoppen Borough, Wyoming County.

TIP Program Years (\$000)										
Phase Fund 2019 2020 2021 2022 2nd 4 Years 3rd 4 Year										
PE	581	\$ 350	\$ 0	\$0	\$0	\$ 0	\$ 0			
FD	581	\$ 0	\$0	\$ 0	\$ 0	\$ 300	\$ 0			
CON	581	\$ 0	\$0	\$ 0	\$ 0	\$ 2,500	\$ 0			
		\$ 350	\$0	\$ 0	\$ 0	\$ 2,800	\$ 0			
Total FY 2019-2022 Cost \$ 350										

10162

MPMS #:10162

Municipality: Eaton (Twp)

Title:SR 3003 over Sugar

Route:3003

Section:D01

A/Q Status:Exempt

Hollow Creek

Improvement Type: Replace/Rehab

Exempt Code: Widen narw. pave. or recon brdgs (No addtl lanes)

Est. Let Date: 10/01/2026

/01/2026 **Actual Let Date:**

Geographic Limits: Wyoming County, Eaton Township, State Route 3003 (Sugar Hollow Road)

Narrative: Bridge rehabilitation/replacement on State Route 3003 (Sugar Hollow Road) over Sugar Hollow Creek in Eaton

Township, Wyoming County.

TIP Program Years (\$000)										
Phase	Fund	2019	2020	2021	2022	2nd 4 Years	3rd 4 Years			
PE	581	\$0	\$0	\$ 0	\$ 75	\$ 0	\$0			
CON	581	\$0	\$0	\$0	\$ 0	\$ 0	\$ 2,000			
		\$0	\$0	\$0	\$ 75	\$0	\$ 2,000			
	Total FY 2019-2022 Cost \$ 75									

Wyoming

10174

MPMS #:10174 Municipality:Nicholson (Twp)

Title:SR 92 over Monroe Creek Route:92 Section:772 A/Q Status:Exempt

Improvement Type: Replace/Rehab Exempt Code: Widen narw. pave. or recon brdgs (No addtl lanes)

Est. Let Date: 10/22/2020 Actual Let Date:

Geographic Limits: Wyoming County, Nicholson Township, State Route 92

Narrative: Bridge rehabilitation/replacement on State Route 92 over Monroe Creek in Nicholson Township, Wyoming County.

	TIP Program Years (\$000)										
Phase	Fund	2019	2020	2021	2022	2nd 4 Years	3rd 4 Years				
CON	581	\$ 0	\$ 0	\$ 1,500	\$ 0	\$ 0	\$ 0				
		\$ 0	\$0	\$ 1,500	\$ 0	\$0	\$ 0				
	Total FY 2019-2022 Cost \$ 1,500										

10181

MPMS #:10181 Municipality:Nicholson (Twp)

Title:SR 92 over Field Brook Route:92 Section:751 A/Q Status:Exempt

Improvement Type: Bridge Replacement Exempt Code: Widen narw. pave. or recon brdgs (No addtl lanes)

Est. Let Date: 10/08/2026 Actual Let Date:

Geographic Limits: Wyoming County, Nicholson Township, State Route 92

Narrative: Bridge replacement on State Route 92 over Field Brook in Nicholson Township, Wyoming County.

TIP Program Years (\$000)										
Phase	Fund	2019	2020	2021	2022	2nd 4 Years	3rd 4 Years			
PE	581	\$0	\$0	\$0	\$ 75	\$0	\$ 0			
CON	581	\$ 0	\$0	\$ 0	\$ 0	\$ 0	\$ 2,000			
		\$ 0	\$0	\$ 0	\$ 75	\$ 0	\$ 2,000			
	Total FY 2019-2022 Cost \$ 75									

Wyoming

10192

MPMS #:10192

Municipality: Noxen (Twp)

Title:SR 3002 over Bowmans

Creek

Route:3002

Section:750

A/Q Status: Exempt

Improvement Type: Bridge Rehabilitation

ion

Exempt Code: Widen narw. pave. or recon brdgs (No addtl lanes)

Est. Let Date: 10/01/2022

Actual Let Date:

Geographic Limits: Wyoming County, Noxen Township, State Route 3002 (Main Street)

Narrative: Bridge rehabilitation on State Route 3002 (Main Street) over Bowmans Creek in Noxen Township, Wyoming County.

TIP Program Years (\$000)											
Phase Fund 2019 2020 2021 2022 2nd 4 Years 3rd 4 Years											
FD	BOF	\$ 240	\$ 0	\$ 0	\$ 0	\$0	\$ 0				
FD	185	\$ 60	\$0	\$0	\$ 0	\$0	\$ 0				
CON	581	\$ 0	\$0	\$0	\$ 0	\$ 1,750	\$ 0				
		\$ 300	\$ 0	\$ 0	\$ 0	\$ 1,750	\$ 0				
Total FY 2019-2022 Cost \$ 300											

10222

MPMS #:10222

Municipality: Clinton (Twp)

Title:SR 6 over Branch of

Route:6

Section:751

A/Q Status: Exempt

Tunkhannock Creek

Improvement Type:Bridge Replacement

Exempt Code: Widen narw. pave. or recon brdgs (No addtl lanes)

Est. Let Date: 10/01/2026

01/2026 Actual Let Date:

Geographic Limits: Wyoming County, Clinton Township, State Route 6

Narrative: Bridge replacement on State Route 6 over Branch of Tunkhannock Creek in Clinton Township, Wyoming County.

	TIP Program Years (\$000)											
Phase	Fund	2019	2020	2021	2022	2nd 4 Years	3rd 4 Years					
PE	NHPP	\$ 0	\$0	\$ 0	\$ 350	\$ 0	\$ 0					
FD	NHPP	\$ 0	\$0	\$0	\$ 0	\$ 350	\$ 0					
CON	NHPP	\$ 0	\$0	\$0	\$ 0	\$ 0	\$ 4,000					
		\$ 0	\$ 0	\$0	\$ 350	\$ 350	\$ 4,000					
	Total FY 2019-2022 Cost \$ 350											

Wyoming

10223

MPMS #:10223

Municipality: Clinton (Twp)

Title:SR 6 over South Branch of Tunkhannock Creek

Route:6

Section:776

A/Q Status: Exempt

Improvement Type:Bridge Replacement

Exempt Code: Widen narw. pave. or recon brdgs (No addtl lanes)

Est. Let Date: 10/17/2021

Actual Let Date:

Geographic Limits: Wyoming County, Clinton Township, State Route 6

Narrative: Bridge rehabilitation on State Route 6 over South Branch of Tunkhannock Creek in Clinton Township, Wyoming County.

	TIP Program Years (\$000)											
Phase	Fund	2019	2020	2021	2022	2nd 4 Years	3rd 4 Years					
PE	NHPP	\$ 403	\$0	\$ 0	\$0	\$ 0	\$ 0					
FD	NHPP	\$0	\$ 0	\$ 350	\$ 0	\$ 0	\$ 0					
CON	NHPP	\$0	\$ 0	\$ 0	\$ 500	\$ 2,000	\$ 0					
		\$ 403	\$ 0	\$ 350	\$ 500	\$ 2,000	\$ 0					
Total FY 2019-2022 Cost \$ 1,253												

10224

MPMS #:10224

Municipality:Lemon (Twp)

Title:SR 29 over Inlet Lake

Route:29

Section:D51

A/Q Status: Exempt

Carey

Improvement Type: Replace/Rehab

Exempt Code: Widen narw. pave. or recon brdgs (No addtl lanes)

Est. Let Date:10/21/2021

Actual Let Date:

Geographic Limits: Wyoming County, Lemon Township, State Route 29 (Joseph W. Hunter Highway)

Narrative: Bridge rehabilitation/replacement on State Route 29 (Joseph W. Hunter Highway) over inlet to Lake Carey in Lemon

Township, Wyoming County.

			TIP Progra	am Years (\$000)							
Phase	Fund	2019	2020	2021	2022	2nd 4 Years	3rd 4 Years				
FD	STP	\$ 300	\$ 0	\$ 0	\$0	\$ 0	\$ 0				
CON	STP	\$ 0	\$ 0	\$0	\$ 920	\$ 0	\$ 0				
CON	185	\$0	\$ 0	\$ 0	\$ 230	\$ 0	\$ 0				
		\$ 300	\$ 0	\$0	\$ 1,150	\$ 0	\$ 0				
	Total FY 2019-2022 Cost \$ 1,450										

Wyoming

10228

MPMS #:10228 Municipality:Falls (Twp)

Title:SR 92 over Fitch Creek Route:92 Section:D50 A/Q Status:Exempt

Improvement Type: Replace/Rehab Exempt Code: Widen narw. pave. or recon brdgs (No addtl lanes)

Est. Let Date: 10/01/2022 **Actual Let Date:**

Geographic Limits: Wyoming County, Falls Township, State Route 92

Narrative: Bridge rehabilitation/replacement on State Route 92 over Fitch Creek in Falls Township, Wyoming County.

	TIP Program Years (\$000)										
Phase	Fund	2019	2020	2021	2022	2nd 4 Years	3rd 4 Years				
FD	581	\$ 0	\$ 300	\$0	\$0	\$0	\$ 0				
CON	STP	\$0	\$0	\$ 0	\$ 0	\$ 800	\$ 0				
CON	185	\$0	\$0	\$ 0	\$ 0	\$ 200	\$ 0				
		\$0	\$ 300	\$ 0	\$ 0	\$ 1,000	\$ 0				
Total FY 2019-2022 Cost \$ 300											

10229

MPMS #:10229 Municipality:Falls (Twp)

Title:SR 92 over Tributary of Route:92 Section:750 A/Q Status:Exempt

Susquehanna River

Est. Let Date: 10/01/2020 Actual Let Date:

Geographic Limits: Wyoming County, Falls Township, State Route 92.

Narrative: Bridge rehabilitation on State Route 92 over Tributary of Susquehanna River in Falls Township, Wyoming County.

	TIP Program Years (\$000)										
Phase	Fund	2019	2020	2021	2022	2nd 4 Years	3rd 4 Years				
FD	STP	\$ 160	\$0	\$ 0	\$ 0	\$0	\$ 0				
FD	185	\$ 40	\$0	\$ 0	\$ 0	\$0	\$ 0				
CON	STP	\$0	\$0	\$ 800	\$ 0	\$0	\$ 0				
CON	185	\$ 0	\$0	\$ 200	\$ 0	\$0	\$ 0				
		\$ 200	\$0	\$ 1,000	\$ 0	\$0	\$ 0				
	Total FY 2019-2022 Cost \$ 1,200										

Wyoming

10232

MPMS #:10232

Municipality: Tunkhannock (Twp)

Title:SR 307 over Branch Osterhout Creek

Route:307

Section:750

A/Q Status: Exempt

Improvement Type:Bridge Replacement

Exempt Code: Widen narw. pave. or recon brdgs (No addtl lanes)

Est. Let Date: 10/05/2023

Actual Let Date:

Geographic Limits: Wyoming County, Tunkhannock Township, State Route 307 (Roosevelt Highway)

Narrative: Bridge replacement on State Route 307 (Roosevelt Highway) over Branch Osterhout Creek in Tunkhannock Township,

Wyoming County.

	TIP Program Years (\$000)										
Phase	Fund	2019	2020	2021	2022	2nd 4 Years	3rd 4 Years				
PE	185	\$0	\$ 0	\$ 75	\$ 0	\$0	\$ 0				
CON	581	\$ 0	\$0	\$ 0	\$ 0	\$ 500	\$ 0				
		\$0	\$0	\$ 75	\$ 0	\$ 500	\$ 0				
	Total FY 2019-2022 Cost \$ 75										

33169

MPMS #:33169

Municipality: Exeter (Twp)

Title:SR 2002 over Mill Creek

Route:2002

Section:751

A/Q Status: Exempt

Improvement Type: Replace/Rehab

Exempt Code: Widen narw. pave. or recon brdgs (No addtl lanes)

Est. Let Date: 10/01/2023

Actual Let Date:

Geographic Limits: Wyoming County, Exeter Township, State Route 2002 (Old State Road)

Narrative: Bridge rehabilitation/replacement on State Route 2002 (Old State Road) over Mill Creek in Exeter Township, Wyoming

County.

	TIP Program Years (\$000)										
Phase	Fund	2019	2020	2021	2022	2nd 4 Years	3rd 4 Years				
PE	185	\$ 50	\$0	\$ 0	\$0	\$ 0	\$ 0				
CON	581	\$0	\$ 0	\$ 0	\$ 0	\$ 900	\$ 0				
		\$ 50	\$0	\$ 0	\$ 0	\$ 900	\$ 0				
Total FY 2019-2022 Cost \$ 50											

A/Q Status: Exempt

Wyoming

64091

MPMS #:64091

Municipality:

Title:T-337 over Dietz

Route:7210

Mountain Leonard Creek

Brg #3

Improvement Type: Bridge Replacement

Exempt Code: Widen narw. pave. or recon brdgs (No addtl lanes)

Est. Let Date: 10/01/2026 **Actual Let Date:**

Geographic Limits: Wyoming County, Monroe Township, Township Road 337

Narrative: Bridge rehabilitation/replacement on Township Road 337 over Leonard Creek in Monroe Township, Wyoming County.

	TIP Program Years (\$000)										
Phase	Fund	2019	2020	2021	2022	2nd 4 Years	3rd 4 Years				
PE	BOF	\$ 0	\$ 160	\$0	\$0	\$ 0	\$ 0				
PE	183	\$ 0	\$ 30	\$0	\$ 0	\$0	\$ 0				
PE	LOC	\$ 0	\$ 10	\$0	\$ 0	\$0	\$ 0				
CON	BOF	\$ 0	\$0	\$0	\$ 0	\$0	\$ 1,800				
CON	183	\$ 0	\$0	\$0	\$ 0	\$0	\$ 338				
CON	LOC	\$ 0	\$ 0	\$0	\$ 0	\$ 0	\$ 113				
		\$ 0	\$ 200	\$0	\$ 0	\$0	\$ 2,251				
	Total FY 2019-2022 Cost \$ 200										

68808

MPMS #:68808

Municipality: Monroe (Twp)

Title:SR 2001 over South Run

Route:2001

Section:772

Section:BRG

A/Q Status: Exempt

Creek C-3

Improvement Type:Bridge Rehabilitation

Exempt Code: Widen narw. pave. or recon brdgs (No addtl lanes)

Est. Let Date: 06/24/2021

Actual Let Date:

Geographic Limits: Wyoming County, Monroe Township, State Route 2001 (Buckwheat Hollow Road)

Narrative: Bridge rehabilitation on State Route 2001 (Buckwheat Hollow Road) over South Run Creek in Monroe Township,

Wyoming County.

TIP Program Years (\$000)										
Phase	Fund	2019	2020	2021	2022	2nd 4 Years	3rd 4 Years			
PE	185	\$ 100	\$0	\$0	\$ 0	\$0	\$ 0			
CON	581	\$0	\$0	\$ 1,150	\$ 0	\$0	\$0			
		\$ 100	\$0	\$ 1,150	\$ 0	\$0	\$ 0			
	Total FY 2019-2022 Cost \$ 1,250									

Wyoming

68841

MPMS #:68841

Municipality: Monroe (Twp)

Title:SR 2018 over Leonard

Route: 2018

Section:770

A/Q Status: Exempt

Creek

Improvement Type: Replace/Rehab

Exempt Code: Widen narw. pave. or recon brdgs (No addtl lanes)

Est. Let Date: 10/01/2023

Actual Let Date:

Geographic Limits: Wyoming County, Monroe Township, State Route 2018 (Plattsburg Road)

Narrative: Bridge rehabilitation/replacement on State Route 2018 (Plattsburg Road) over Leonard Creek in Monroe Township,

Wyoming County.

_			-									
ſ		TIP Program Years (\$000)										
	Phase	Fund	2019	2020	2021	2022	2nd 4 Years	3rd 4 Years				
	PE	581	\$0	\$ 75	\$0	\$ 0	\$ 0	\$ 0				
	CON	581	\$0	\$0	\$ 0	\$ 0	\$ 650	\$ 0				
			\$0	\$ 75	\$0	\$ 0	\$ 650	\$ 0				
	Total FY 2019-2022 Cost \$ 75											
П												

68874

MPMS #:68874

Municipality: Noxen (Twp)

Title:SR 3002 over Stone Run

Route:3002

Section:770

A/Q Status: Exempt

Improvement Type: Replace/Rehab

Exempt Code: Widen narw. pave. or recon brdgs (No addtl lanes)

Est. Let Date:03/14/2019

Actual Let Date: Geographic Limits: Wyoming County, Noxen Township, State Route 3002 (Wilson Road)

Narrative: Bridge rehabilitation on State Route 3002 (Wilson Road) over Stone Run in Noxen Township, Wyoming County.

	TIP Program Years (\$000)										
Phase	Fund	2019	2020	2021	2022	2nd 4 Years	3rd 4 Years				
CON	581	\$ 350	\$0	\$ 0	\$ 0	\$ 0	\$ 0				
		\$ 350	\$ 0	\$ 0	\$ 0	\$0	\$ 0				
	Total FY 2019-2022 Cost \$ 350										

Wyoming

85773

MPMS #:85773

Municipality: Mehoopany (Twp)

Title:SR 87 over Little

Mehoopany Creek

Route:87

Section:D51

A/Q Status: Exempt

Improvement Type: Bridge Rehabilitation

Exempt Code: Widen narw. pave. or recon brdgs (No addtl lanes)

Est. Let Date: 10/01/2023

Actual Let Date:

Geographic Limits: Wyoming County, Mehoopany Township, State Route 87

Narrative: Bridge rehabilitation on State Route 87 over Little Mehoopany Creek in Mehoopany Township, Wyoming County.

_					•						
	TIP Program Years (\$000)										
Phase	Fund	2019	2020	2021	2022	2nd 4 Years	3rd 4 Years				
PE	581	\$ 75	\$0	\$0	\$ 0	\$0	\$ 0				
CON	581	\$0	\$0	\$ 0	\$ 0	\$ 1,500	\$ 0				
		\$ 75	\$0	\$ 0	\$ 0	\$ 1,500	\$ 0				
Total FY 2019-2022 Cost \$ 75											

94688

MPMS #:94688

Municipality: Eaton (Twp)

Title:SR 29/3003 Sugar

Route:29

Section:791

A/Q Status: Exempt

Hollow

Improvement Type:Safety Improvement

Exempt Code: Safety improvement program

Est. Let Date: 07/09/2020

Actual Let Date:

Geographic Limits: Wyoming County, Eaton Township, State Route 29 and State Route 3003 (Sugar Hollow Road)

Narrative: Saftey Improvements on State Route 29 at the intersection of State Route 3003 (Sugar Hollow Road) in Eaton Township,

Wyoming County.

	TIP Program Years (\$000)										
Phase	Fund	2019	2020	2021	2022	2nd 4 Years	3rd 4 Years				
FD	HSIP	\$ 250	\$0	\$0	\$ 0	\$ 0	\$ 0				
CON	HSIP	\$ 0	\$ 653	\$ 653	\$ 0	\$ 0	\$ 0				
		\$ 250	\$ 653	\$ 653	\$ 0	\$ 0	\$ 0				
	Total FY 2019-2022 Cost \$ 1,556										

Wyoming

96746

MPMS #:96746

Municipality:Overfield (Twp)

Title:SR 2021 over Beaver

Route:2021

Section:D50

A/Q Status: Exempt

Creek

Improvement Type: Replace/Rehab

Exempt Code: Widen narw. pave. or recon brdgs (No addtl lanes)

Est. Let Date: 10/21/2021

Actual Let Date:

Geographic Limits: Wyoming County, Overfield Township, State Route 2021 (Lower Road)

Narrative: Bridge rehabilitation/replacement on State Route 2021 (Lower Road) over Beaver Creek in Overfield Township,

Wyoming County.

			-								
	TIP Program Years (\$000)										
	Phase	Fund	2019	2020	2021	2022	2nd 4 Years	3rd 4 Years			
	CON	STP	\$ 0	\$0	\$ 0	\$ 750	\$ 0	\$ 0			
			\$ 0	\$0	\$ 0	\$ 750	\$ 0	\$ 0			
Total FY 2019-2022 Cost \$ 750											

96747

MPMS #:96747

Municipality:Laceyville (Boro)

Title:SR 4006 over Little

Route:4006

Section:771

A/Q Status: Exempt

Tuscarora Creek

Improvement Type: Replace/Rehab

Exempt Code:Widen narw. pave. or recon brdgs (No addtl lanes)

Est. Let Date:10/01/2025

1/2025 Actual Let Date:

Geographic Limits: Wyoming County, Laceyville Borough, State Route 4006 (Lacey Street)

Narrative: Bridge rehabilitation/replacement on State Route 4006 (Lacey Street) over Little Tuscarora Creek in Laceyville Borough,

Wyoming County.

	TIP Program Years (\$000)										
Phase	Fund	2019	2020	2021	2022	2nd 4 Years	3rd 4 Years				
PE	581	\$ 0	\$ 350	\$ 0	\$0	\$0	\$0				
FD	185	\$ 0	\$ 0	\$ 0	\$ 0	\$ 288	\$0				
CON	185	\$0	\$0	\$0	\$ 0	\$ 900	\$0				
		\$0	\$ 350	\$0	\$ 0	\$ 1,188	\$0				
	Total FY 2019-2022 Cost \$ 350										

Wyoming

96750

MPMS #:96750 Municipality:Eaton (Twp)

Title:SR 2007 over Tributary Route:2007 Section:D52 A/Q Status:Exempt

to Susquehanna River

Improvement Type: Replace/Rehab Exempt Code: Widen narw. pave. or recon brdgs (No addtl lanes)

Est. Let Date: 10/07/2021 Actual Let Date:

Geographic Limits: Wyoming County, Eaton Township, State Route 2007 (Kellersburg Road)

Narrative: Bridge rehabilitation/replacement on State Route 2007 (Kellersburg Road) over Tributary to the Susquehanna River in

Eaton Township, Wayne County.

_								
				TIP Progr	am Years (\$000)			
	Phase	Fund	2019	2020	2021	2022	2nd 4 Years	3rd 4 Years
	FD	581	\$ 300	\$0	\$0	\$ 0	\$ 0	\$ 0
	CON	581	\$0	\$0	\$0	\$ 1,500	\$ 0	\$ 0
			\$ 300	\$0	\$ 0	\$ 1,500	\$0	\$ 0
			Total FY 2019	-2022 Cost \$	1,800			
п								

96756

MPMS #:96756 Municipality: Overfield (Twp)

Title:SR 2031 over Outlet Route:2031 Section:D50 A/Q Status:Exempt

Lake Winola

Improvement Type: Replace/Rehab Exempt Code: Widen narw. pave. or recon brdgs (No addtl lanes)

Est. Let Date: 10/07/2021 Actual Let Date:

Geographic Limits: Wyoming County, Overfield Township, State Route 2031 (Lake Road)

Narrative: Bridge rehabilitation/replacement on State Route 2031 (Lake Road) over the Outlet of Lake Winola in Overfield

Township, Wyoming County.

			TIP Progr	am Years (\$000)			
Phase	Fund	2019	2020	2021	2022	2nd 4 Years	3rd 4 Years
FD	581	\$ 300	\$0	\$ 0	\$ 0	\$0	\$ 0
CON	581	\$0	\$0	\$ 0	\$ 1,150	\$0	\$ 0
		\$ 300	\$0	\$ 0	\$ 1,150	\$0	\$ 0
		Total FY 2019	-2022 Cost \$	1,450			

Wyoming

96757

MPMS #:96757

Municipality: Mehoopany (Twp)

Title:SR 4002 over Little

Mehoopany Creek

Route:4002

Section:D52

A/Q Status: Exempt

Improvement Type: Replace/Rehab

Exempt Code: Widen narw. pave. or recon brdgs (No addtl lanes)

Est. Let Date: 06/10/2021

Actual Let Date:

Geographic Limits: Wyoming County, Mehoopany Township, State Route 4002

Narrative: Bridge rehabilitation/replacement on State Route 4002 over Little Mehoopany Creek in Mehoopany Township,

Wyoming County.

			TIP Progra	am Years (\$000)			
Phase	Fund	2019	2020	2021	2022	2nd 4 Years	3rd 4 Years
FD	185	\$0	\$ 300	\$ 0	\$0	\$ 0	\$ 0
CON	185	\$0	\$0	\$0	\$ 300	\$0	\$ 0
CON	581	\$0	\$ 0	\$ 850	\$ 0	\$0	\$ 0
		\$0	\$ 300	\$ 850	\$ 300	\$0	\$ 0
		Total FY 2019	-2022 Cost \$	1,450			

96909

MPMS #:96909

Municipality: North Branch (Twp)

Title:SR 87 Slide

Route:87

Section: REP

A/Q Status: Exempt

Improvement Type:Restoration

Exempt Code: Hazard elimination program

Est. Let Date: 10/07/2021

Actual Let Date:

Geographic Limits: Wyoming County, North Branch Township, State Route 87

Narrative: Slope repair on State Route 87 in North Branch Township, Wyoming County.

			TIP Progra	am Years (\$000)			
Phase	Fund	2019	2020	2021	2022	2nd 4 Years	3rd 4 Years
CON	581	\$0	\$0	\$0	\$ 5,000	\$ 1,000	\$ 0
		\$0	\$0	\$0	\$ 5,000	\$ 1,000	\$ 0
		Total FY 2019	-2022 Cost \$	5,000			

A/Q Status: Exempt

Wyoming

97847

MPMS #:97847

Municipality: Eaton (Twp)

Title:SR 29 Slide Repair Route:29

Exempt Code: Hazard elimination program

Improvement Type: Restoration

Est. Let Date: 07/09/2020 **Actual Let Date:**

Geographic Limits: Wyoming County, Eaton Township, State Route 29 (Joseph W. Hunter Highway)

Narrative: Slope repair on State Route 29 (Joseph W. Hunter Highway) in Eaton Township, Wyoming County.

			TIP Progra	am Years (\$000)			
Phase	Fund	2019	2020	2021	2022	2nd 4 Years	3rd 4 Years
CON	581	\$ 0	\$ 1,000	\$0	\$ 0	\$ 0	\$ 0
		\$ 0	\$ 1,000	\$0	\$ 0	\$ 0	\$ 0
	1	Total FY 2019	-2022 Cost \$	1,000			

100469

MPMS #:100469

Municipality: Mehoopany (Twp)

Title:SR 4002 over Little

Mehoopany Creek

Route:4002

Section:D53

Section:RP1

A/Q Status: Exempt

Improvement Type:Bridge Preservation

Activities

Exempt Code: Widen narw. pave. or recon brdgs (No addtl lanes)

Est. Let Date: 10/21/2021

Actual Let Date:

Geographic Limits: Wyoming County, Mehoopany Township, State Route 4002

Narrative: Bridge preservation on State Route 4002 in Mehoopany Township, Wyoming County.

	•				1		
			TIP Progra	am Years (\$000)			
Phase	Fund	2019	2020	2021	2022	2nd 4 Years	3rd 4 Years
CON	185	\$ 0	\$ 0	\$ 0	\$ 1,000	\$ 0	\$ 0
		\$ 0	\$ 0	\$ 0	\$ 1,000	\$ 0	\$ (
	1	Total FY 2019-	2022 Cost \$	1,000			

Wyoming

101146

MPMS#:101146

Municipality:Forkston (Twp)

Title:SR 3001 over Kasson

Brook

Route:3001

Section:D50

A/Q Status: Exempt

Improvement Type:Bridge Rehabilitation

Exempt Code: Widen narw. pave. or recon brdgs (No addtl lanes)

Est. Let Date: 10/01/2026

Actual Let Date:

Geographic Limits: Wyoming County, Forkston Township, State Route 3001

Narrative: Bridge rehabilitation on State Route 3001 over Kasson Brook in Forkston Township, Wyoming County.

			TIP Progr	am Years (\$000)			
Phase	Fund	2019	2020	2021	2022	2nd 4 Years	3rd 4 Years
PE	581	\$ 0	\$ 0	\$ 0	\$ 75	\$0	\$ 0
CON	581	\$ 0	\$0	\$ 0	\$ 0	\$0	\$ 1,250
		\$ 0	\$0	\$ 0	\$ 75	\$0	\$ 1,250
		Total FY 2019	0-2022 Cost \$	75			

101154

MPMS #:101154

Municipality: Clinton (Twp)

Title:SR 11 over Branch of

Route:11

Section:D53

A/Q Status: Exempt

Tunkhannock Creek

Improvement Type: Replace/Rehab

Exempt Code:Widen narw. pave. or recon brdgs (No addtl lanes)

Est. Let Date: 10/01/2026

Actual Let Date:

Geographic Limits: Wyoming County, Clinton Township, State Route 11

Narrative: Bridge rehabilitation/replacement on State Route 11 over the Branch of Tunkhannock Creek in Clinton Township,

Wyoming County.

			TIP Progr	am Years (\$000)			
Phase	Fund	2019	2020	2021	2022	2nd 4 Years	3rd 4 Years
PE	581	\$0	\$ 0	\$ 0	\$ 75	\$ 0	\$ 0
CON	STP	\$0	\$ 0	\$ 0	\$ 0	\$ 0	\$ 750
		\$0	\$0	\$0	\$ 75	\$0	\$ 750
		Total FY 2019	-2022 Cost \$	75			

Wyoming

107009

MPMS #:107009 Municipality:Laceyville (Boro)

Title:Ntier D4 Bridge Reserve Route:6 Section:0 A/Q Status:Exempt

Improvement Type: Reconstruct Exempt Code: Widen narw. pave. or recon brdgs (No addtl lanes)

Est. Let Date: Actual Let Date:

Geographic Limits: Wyoming County, various locations

Narrative: Bridge Preservation over Little Tuscarora Creek in

Phase Fund 2019 2020 2021 2022 2nd 4 Yea CON 185 \$ 200 \$ 0 \$ 200 \$ 0 CON 581 \$ 0 \$ 0 \$ 0 \$ 1,0	s 3rd 4 Years 5 0 \$ 3,000
	\$ 0 \$ 3,000
CON 581 \$0 \$0 \$0 \$0,	. /
	00 \$0
\$ 200 \$ 0 \$ 200 \$ 0 \$ 1,0	00 \$ 3,000
Total FY 2019-2022 Cost \$ 400	

FFY 2019 Interstate TIP Highway & Bridge Draft

Current Date: 3/29/18
Susquehanna

Current Date: 3/29/18

Susquehanna

75917

MPMS #:75917 Municipality: New Milford (Boro)

Title:NTier Interstate 4R Route:81 Section:511 A/Q Status: Non-

Applicable

Improvement Type:Bridge Replacement

Exempt Code:

Est. Let Date: 04/08/2021

Actual Let Date:

Geographic Limits: Susquehanna County, New Milford and Great Bend Townships, New Milford and Great Bend Boroughs, Interstate 81 (American Legion Memorial Highway), State Route 1029 (Randolph Road), State Route 171(State Street), State Route 8011(Ramp A,B,C,D,)

Narrative: Interstate roadway reconstruction on I-81 (American Legion Memorial Highway) from SEG 2234/OFF 1429 to New York State Line; and bridge replacement of eleven structures in New Milford and Great Bend Townships, and New Milford and Great Bend Boroughs, Susquehanna County:

- 1. I-81 Bridge over SR 1014 (Susquehanna Street) in New Milford Borough
- 2. I-81 Bridge over SR 1014 (Susquehanna Street) in New Milford Borough
- 3. I-81 Bridge over SR 1010 and Susquehanna River in Great Bend Township
- 4. I-81 Bridge over SR 1010 and Susquehanna River in Great Bend Township
- 5. I-81 Bridge over SR/TR 171 (Exit 230) in Great Bend Township
- 6. I-81 Bridge over SR/TR 171 (Exit 230) in Great Bend Township
- 7. I-81 Bridge over D and H Railroad in Great Bend Township
- 8. I-81 Bridge over D and H Railroad in Great Bend Township
- 9. I-81 Bridge over Trowbridge Creek in Great Bend Township
- 10. I-81 Bridge over Trowbridge Creek in Great Bend Township
- 11. SR 1029 Bridge over I-81 in Great Bend Township

			TIP Progr	am Years (\$000))		
Phase	Fund	2019	2020	2021	2022	2nd 4 Years	3rd 4 Years
FD	581	\$ 800	\$ 800	\$ 900	\$ 0	\$ 0	\$ 0
UTL	581	\$ 0	\$ 318	\$ 319	\$ 0	\$ 0	\$ 0
ROW	581	\$ 0	\$ 1,300	\$ 1,352	\$ 0	\$ 0	\$ 0
CON	NHPP	\$ 0	\$ 0	\$ 27,000	\$ 35,000	\$ 98,000	\$ 0
		\$ 800	\$ 2,418	\$ 29,571	\$ 35,000	\$ 98,000	\$ 0
		Total FY 2019	-2022 Cost \$	67,789			

75976

MPMS #:75976 Municipality: New Milford (Twp)

Title:I-81 Exit 219 Route:81 Section:590 A/Q Status: Non-

Applicable

Improvement Type:Interchange Improvement **Exempt Code:**

Est. Let Date: 03/25/2021 **Actual Let Date:**

Geographic Limits: Susquehanna County, Gibson Township, State Route 81 (Exit 219).

Narrative: Interchange improvement on I-81 (Exit 219) in Gibson Township, Susquehanna County.

Current Date: 3/29/18

Susquehanna

75976

			TIP Progr	am Years (\$000)					
Phase	Fund	2019	2020	2021	2022	2nd 4 Years	3rd 4 Years		
FD	581	\$ 900	\$ 900	\$ 806	\$ 0	\$ 0	\$ 0		
UTL	581	\$ 0	\$ 250	\$ 280	\$ 0	\$ 0	\$ 0		
ROW	581	\$ 0	\$ 550	\$ 617	\$ 0	\$ 0	\$ 0		
CON	NHPP	\$ 0	\$ 0	\$ 14,000	\$ 13,646	\$ 0	\$ 0		
		\$ 900	\$ 1,700	\$ 15,703	\$ 13,646	\$ 0	\$ 0		
	Total FY 2019-2022 Cost \$ 31,949								

Venango

Public Transit

Exempt Code:

Draft

Rpt# TIP232 Current Date: 3/29/18

Endless Mountains Transportation Authority

MPMS #:95522 County:Bradford

A/Q Status: Non-

Applicable

Title:Support Vehicles

Short Narrative: Support Vehicles

Narrative: Support Vehicles

	TI	P Program Years (\$000)		
Fund	2019	2020	2021	2022
LOC	\$ 25	\$ 0	\$ 25	\$ (
	\$ 25	\$ 0	\$ 25	\$
	Total FY	2019-2022 Cost \$ 5	50	

MPMS #:95525 County:Bradford A/Q Status:Non-

Applicable

Title:Purchase Mini Buses

Exempt Code:

Short Narrative:Purchase Mini Buses

Narrative: Purchase Mini Buses (18 Passanger)

TIP Program Years (\$000)							
Fund	2019	2020	2021	2022			
LOC	\$ 0	\$ 0	\$ 85	\$ 0			
	\$ 0	\$ 0	\$ 85	\$ 0			
	Total FY	2019-2022 Cost \$ 8	35				

MPMS #:95526 County:Bradford A/Q Status:Non-

Applicable

Title:Purchase Mini Vans

Exempt Code:

Short Narrative:Purchase Mini Vans

Narrative: Purchase Mini Vans (10 Passenger)

TIP Program Years (\$000)							
Fund	2019	2020	2021	2022			
LOC	\$ 350	\$ 260	\$ 288	\$ 0			
	\$ 350	\$ 260	\$ 288	\$ 0			
	Total FY	2019-2022 Cost \$ 89	98				

Public Transit

Draft

Rpt# TIP232 Current Date: 3/29/18

Endless Mountains Transportation Authority

MPMS #:95527 County:Bradford A/Q Status: Non-

Applicable

Title:Purchase Non Access

Exempt Code:

MV's

Short Narrative:Purchase Non Access Mini Vans

Narrative: Purchase Non Access Mini Vans (4 Passenger)

	TII	P Program Years (\$000)		
Fund	2019	2020	2021	2022
LOC	\$ 0	\$ 27	\$ 174	\$ 310
	\$ 0	\$ 27	\$ 174	\$ 310
	Total FY	2019-2022 Cost \$ 5	11	

MPMS #:95528 County:Bradford A/Q Status: Non-

Applicable

Title:Support Equipment

Short Narrative: Support Equipment

Narrative: Support Equipment

	TII	Program Years (\$000)		
Fund	2019	2020	2021	2022
LOC	\$ 25	\$ 25	\$ 25	\$ 25
	\$ 25	\$ 25	\$ 25	\$ 25
	Total FY	2019-2022 Cost \$ 1	00	

MPMS #:95529 County:Bradford A/Q Status: Non-

Applicable

Title:Spare Components

Exempt Code:

Exempt Code:

Short Narrative: Spare Components

Narrative: Spare Components

TIP Program Years (\$000)							
Fund	2019	2020	2021	2022			
LOC	\$ 25	\$ 25	\$ 25	\$ 25			
	\$ 25	\$ 25	\$ 25	\$ 25			
	Total FY	2019-2022 Cost \$	100				

Rpt# TIP232 Current Date: 3/29/18

Exempt Code:

Endless Mountains Transportation Authority

MPMS #:95530 County:Bradford A/Q Status:Non-

Applicable

Title:Towanda Transit Center

Short Narrative: Townada Transit Center

Narrative: Townada Transit Center

TIP Program Years (\$000)						
Fund	2019	2020	2021	2022		
LOC	\$ 0	\$ 0	\$ 0	\$ 50		
	\$ 0	\$ 0	\$ 0	\$ 50		
	Total FY	2019-2022 Cost \$ 5	50			

MPMS #:106425 County:Bradford A/Q Status:

Title:Buses 27 Passengers Exempt Code:

Short Narrative:Purchase Buses for 27 Passengers.

Narrative: Purchase Buses for 27 Passengers.

Fund	2019	(P Program Years (\$000) 2020	2021	2022
LOC	\$ 710	\$ 0	\$ 0	\$
	\$ 710	\$ 0	\$ 0	\$
	Total FY	2019-2022 Cost \$ 3	710	

MPMS #:106426 County:Bradford A/Q Status:

Impvt

Short Narrative: Garage & Office Fac Impvts Athens and Mansfield

Narrative: Garage & Office Fac Impvts Athens and Mansfield

TIP Program Years (\$000)							
Fund	2019	2020	2021	2022			
LOC	\$ 2,000	\$ 500	\$ 0	\$ 500			
	\$ 2,000	\$ 500	\$ 0	\$ 500			
	Total FY	2019-2022 Cost \$ 3	3,000				

sit Draft

Rpt# TIP232 Current Date: 3/29/18

Exempt Code:

Endless Mountains Transportation Authority

MPMS #:106428 County:Tioga

A/Q Status:

Title:CNG Fuel Station Tioga

Short Narrative: CNG Fuel Station Tioga County

Narrative: CNG Fuel Station Tioga County

	7	TIP Program Years (\$000)		
Fund	2019	2020	2021	2022
LOC	\$ 0	\$ 0	\$ 0	\$ 500
	\$ 0	\$ 0	\$ 0	\$ 500
	Total F	Y 2019-2022 Cost \$ 5	500	

Endless Mountains Transportation Authority FY 2017 – FY 2022 Financial Plan

Fixed Route Operation (including ADA Services)

A principal challenge facing Endless Mountains Transportation Authority (dba BeST Transit) over the next several years will be to maintain the financial capacity required to fund the continued provision of quality transit service to the local communities of Bradford, Tioga, and Sullivan Counties. Developing a plan to assure this financial viability over the next few years is further challenged by substantial uncertainties concerning both the expense side and especially the revenue side of the financial equation. This financial plan, then, will attempt to identify realistic and prudent assumptions regarding such uncertainties and then develop revenue and expense projections, determine likely deficit financial requirements, and develop a financial management strategy for BeST Transit through Fiscal 2022.

Revenue and Expense Projections

BeST Transit's operating expense depends primarily on the number of vehicle hours and miles operated in addition to the cost of maintaining fixed assets, the administrative support cost of managing the system, and the cost of running a shared-ride system. Vehicle miles operated on BeST Transit's fixed route operating system has been quite stable over the past several years, with minor revisions along the way involving both service cuts and expansions compensating for each other out over the long run. Thus, although BeST Transit plans to conduct a comprehensive service plan update next year, this plan assumes continuation of current service levels over the next three years, with some modest expansion in service.

Figure 1 shows actual audited revenues and expenses for Fiscal 2016 and 2017, budget estimates for Fiscal 2018, and projections for Fiscal 2019 through 2022. The expense projections are based on the following assumptions:

- Modest increase in service levels
- RVT's continues to manage BeST Transit
- 2.5% annual increase in wages
- 4% annual increase in benefits
- 3% annual increase in material & supplies/tires & tubes
- 3% annual increase in purchased services (including ADA)
- 3% increase in annual insurance costs
- 4% increase in fuel costs, if not able to bring fueling in-house
- 5% increase in utility costs
- 3% annual increase in other/miscellaneous costs.

Figure 1

Fixed Route (includes ADA) Revenue and Expense Projections (000's)

	Fiscal <u>Year</u>	Total Expense		Total evenue	Net <u>Cost</u>	% Cost Recovery
Actual:	2016 2017	\$1,409 \$1,479	\$ \$	146 148	\$1,263 \$1,331	10.4% 10.0%
Estimated:	2018	\$1,722	\$	152	\$1,570	8.8%
Projected:	2019 2020 2021 2022	\$1,776 \$1,826 \$1,876 \$1,929	\$ \$ \$	156 161 166 171	\$1,620 \$1,665 \$1,710 \$1,758	8.8% 8.8% 8.8% 8.9%

In Fiscal 2018, total fixed route operating expense is budgeted to be \$1,722,000. Thus, BeST Transit's operating expense is projected to increase less than 3% over the next four fiscal years due to combination of a modest increase in service levels and cost increases in essential expense items. Also, BeST Transit is pursuing land to be able begin fueling on-site which is estimated to save approximately \$50,000 per year in fuel savings alone. BeST Transit will try to continue to convert from diesel fuel to compressed natural gas (CNG) which will result in lower fuel cost in the future years when vehicles are available.

Total revenue is projected to increase at a less moderate rate, due to stable ridership and a planned fare increase in FY 2019. BeST Transit's stated revenue is estimated to be \$152,000 in Fiscal 2018. Revenue is projected to increase by more than 3% over the next four years. BeST Transit will also begin to implement a policy of incremental increases in selective fare categories as needed to achieve these revenue targets.

The net effect of these expense and revenue estimates will generate a net percent cost recovery of 8.8% in Fiscal 2018. BeST Transit's projections for Fiscal 2019 through Fiscal 2022 would be a continuation of this net operating cost percentage, so BeST Transit's cost recovery ratio is actually projected to remain quite stable over the next few years.

Deficit Financing

The implications of these revenue and expense projections in terms of BeST Transit's overall financial viability are shown in Figure 2. Local operating funds from the three participating counties (Bradford, Tioga, and Sullivan) were \$66,064 in Fiscal 2018. As per a mandate enacted in Act 44 of 2007, local transit agencies in Pennsylvania are

required to increase their local contributions to fund operating deficits by 5% per year until their local shares reach 15% of state funding. The local share requirement is projected to remain at 5% per year for the remaining fiscal years.

Operating funds from the Commonwealth (including federal funds pass through PennDOT) for BeST Transit amounted to more than \$1,270,000 in Fiscal 2017 and is budgeted to be over \$1,500,000 in Fiscal 2018. BeST Transit is projecting \$1.55M beginning in Fiscal 2019 and then projecting a 2.65% increase for the next three fiscal years. Because the projections discussed above assume slight service levels along with level ridership over the next four years, BeST Transit will be striving to exceed the newly established performance targets.

BeST Transit has had a very aggressive capital program focused on our fleet replacement program for both the fixed route and shared ride systems. Substantial funding has been secured for these projects, but additional capital is still needed to upgrade both of our facilities located at Sayre and Mansfield, as well as, the addition of fueling at the Sayre facility.

Financial Management Strategy

Given limited resources and the likelihood of continued cost increases, BeST Transit will require a sound financial strategy based on clear priorities and an understanding of the desired relationships among various system parameters including service levels, expense, ridership, fares, revenue, external funding, and local subsidies. Clearly, the top priority is to preserve the ability to provide quality fixed route public transportation service to the endless mountains area in Bradford, Tioga, and Sullivan Counties while keeping the costs to local governments in the area at reasonable levels. Therefore, BeST Transit's overall strategy for maintaining financial viability in the face of growing operating deficits consists of the following principles:

- Holding the line on costs wherever possible, including bring fueling in-house and trying to increase the use of compressed natural gas (CNG), if possible, to reduce the cost of fuel,
- Seeking ways to attract additional ridership and enhance earned revenue,
- Leveraging state and federal funds to the greatest extent,
- Raising fares incrementally so as to minimize ridership disruption, and
- Increasing the local commitment to preserve high quality public transportation in BeST Transit's service area.

The first line of defense, holding costs down to the lowest reasonable levels, means first of all the continued strict managerial control BeST Transit's management team has exerted effectively over the past several years so as to hold real cost increases down to

essential elements dictated by service requirements or reasonable "cost of living" adjustments in wages and benefits and unavoidable price increases for utilities, materials and supplies, insurance, and contract services. Moreover, current operations must continue to be scrutinized on a regular basis to identify potential cost savings through selective service trimming where ridership is weak.

BeST Transit must also continue to search for opportunities to enhance ridership and revenue through route realignments or other changes in the service plan, as discussed in the Strategic Plan. Aggressive marketing tailored to the needs of specific market segments such as students, senior citizens, or the "transit dependent" population coming into the service area – through service adjustments as well as advertising and promotional campaigns – will continue to promote ridership retention and growth. Thus, one of the key objectives in BeST Transit's Strategic Plan is to develop a comprehensive marketing program. In part, this will entail keeping an eye out for possible entrepreneurial opportunities for expanding service and ridership base through cooperative arrangements with other organizations or governmental units. BeST Transit began to coordination transportation services with River Valley Transit as part of PennDOT regionalization efforts throughout the Commonwealth.

BeST Transit has not increased the fixed route fare since 2005, so a fare increase will be necessary in order to keep pace with increasing operating costs. The goal is to raise fares when needed with only minimal disruption of ridership, and thus BeST Transit has adopted a strategy of more frequent, incremental fare increases in selected categories rather than more dramatic across-the-board fare hikes which have tended to drive more patrons away from the system.

Regarding the last line of defense, it is clear from the analysis presented above that financial support on the part of the local governments will have to continue along with the opportunity to pursue private sector "partners" to support BeST Transit in the future.

BeST Transit's Five Year Revenue & Expense Projects Fixed Route Only (including ADA) FY 2017 - FY 2022

	Audited FY 2017	Estimated FY 2018	Projected FY 2019	Projected FY 2020	Projected FY 2021	Projected FY 2022
Fare Revenues	_					
Directly Operated Services	77,042	76,200	78,486	80,841	83,266	85,764
Purchased Services	67,800	62,800	64,684	66,625	68,623	70,682
Sub-Total Fare Revenues	144,842	139,000	143,170	147,466	151,889	156,446
Other Operating Revenues	1,525	1,500	1,545	1,591	1,639	1,688
Other Non-Operating Revenue	1,404	11,150	11,485	11,829	12,184	12,549
Sub-Total Non-Operating Revenue	2,929	12,650	13,030	13,420	13,823	14,238
Total Revenues	147,771	151,650	156,200	160,886	165,712	170,683
Salaries and Wages	703,730	770,000	789,250	808,981	829,206	849,936
Employee Benefits	345,298	415,000	431,600	444,548	457,884	471,621
Materials & Supplies, Tire & Tubes	81,103	93,500	96,305	99,194	102,170	105,235
Purchased Services (including ADA)	121,349	180,000	185,400	190,962	196,691	202,592
Injuries, Damages and Insurance	68,892	78,000	80,340	82,750	85,233	87,790
Propulsion Power and Fuels	118,243	140,000	145,600	149,968	154,467	159,101
Utilities	22,121	23,500	24,675	25,415	26,178	26,963
Debt Service	0	0	0	0	0	0
Other	19,201	22,500	23,175	23,870	24,586	25,324
Total Expenses	1,479,937	1,722,500	1,776,345	1,825,688	1,876,415	1,928,562
Surplus (Deficit)	(1,332,166)	(1,570,850)	(1,620,145)	(1,664,802)	(1,710,703)	(1,757,879)
Government Subsidies Used for Operations		,		,	,	
Operating Funds from Local Governments	62,918	66,064	69,367	72,836	76,477	80,301
Operating Funds from State Government	676,315	1,054,786	1,087,279	1,114,563	1,142,499	1,171,098
Operating Funds from Federal Government	592,933	450,000	463,499	477,403	491,727	506,480
Sub-Total Government Subsidies for Operations	1,332,166	1,570,850	1,620,145	1,664,802	1,710,703	1,757,879
Net Surplus (Deficit)	0	0	0	0	0	0

PUBLIC PARTICIPATION PLAN



Adopted 12-16-16

Table of Contents

INTRODUCTION	3
STATE AND FEDERAL REGULATIONS AND REQUIREMENTS	3
A. COMMONWEALTH OF PENNSYLVANIA, THE SUNSHINE LAW. B. PUBLIC LAWS. C. ENVIRONMENTAL JUSTICE. D. TITLE VI. E. SECTION 504 OF THE REHABILITATION ACT OF 1973. F. AMERICANS WITH DISABILITIES ACT. G. DISADVANTAGED BUSINESS ENTERPRISE PROGRAM (DBE). H. LIMITED ENGLISH PROFICIENCY. PUBLIC PARTICIPATION PRINCIPLES. A. PROMOTE RESPECT.	34
B. PROVIDE OPPORTUNITIES FOR INVOLVEMENT. C. BE RESPONSIVE TO PARTICIPANTS. D. OFFER SUBSTANTIVE WORK. E. PROVIDE A PREDICTABLE TRANSPORTATION PLANNING PROCESS. F. OUTREACH AND COMMUNICATION.	6 6 7
COMMUNITY/REGION PROFILE	
MAJOR NTRPDC ACTIVITIES AND PUBLIC PARTICIPATION	
A. NORTHERN TIER LONG RANGE PLAN (LRTP). B. TRANSPORTATION IMPROVEMENT PLAN (TIP). C. PUBLIC PARTICIPATION PLAN. D. MUNICIPAL OUTREACH ACTIVITY. E. SPECIAL STUDIES: SCOPING, TECHNICAL ASSISTANCE, CORRIDOR STUDIES.	13 13 14
OUTREACH TECHNIQUES	14
PUBLIC MEETINGS AND PRIVACY POLICY	16
A. PUBLIC MEETINGS. B. PRIVACY POLICY.	
EVALUATION PROCEDURES FOR PUBLIC PARTICIPATION	17
HOW TO GET INVOLVED	18
APPENDIX	19
A. Northern Tier Demographic Profile. B. Bradford County Demographic Profile. C. Sullivan County Demographic Profile. D. Susquehanna County Demographic Profile.	20 21 22
E. TIOGA COUNTY DEMOGRAPHIC PROFILE. F. WYOMING COUNTY DEMOGRAPHIC PROFILE.	

PUBLIC PARTICIPATION PLAN

Northern Tier Regional Planning and Development Commission (NTRPDC)

INTRODUCTION

Northern Tier Regional Planning and Development Commission has developed this Public Participation Plan to outline the Public Outreach Process which is used in its regional planning efforts. This process is an essential tool in the planning process which helps identify key stakeholders, who in turn provide invaluable input to help develop current and future policies and programs. This plan was developed using policies and procedures from Federal, State and Local Government practices.

1. State and Federal Regulations and Requirements

A. Commonwealth of Pennsylvania, the Sunshine Law

Act 84 of 1986 as amended June 15, 1993, February 26, 1996, and October 15, 1998 is an act requiring public agencies to hold certain meetings and hearings open to the public; and providing penalties. This act shall be known and may be cited as the Sunshine Law.

The General Assembly of Pennsylvania finds that secrecy in public affairs undermines the faith of the public in government. Highlights of the Sunshine Law are:

- Official action and deliberation by a quorum of the members of and agency shall take place at a meeting open to the public.
- Written minutes shall be kept of all open meetings of agencies.
- Public notice is not required in the case of an emergency meeting or a conference.
- The board or council has the option to accept all public comment at the beginning of the meeting.
- A person attending a meeting of an agency shall have the right to use recording devices to record all the proceedings.

B. Public Laws

Public involvement in the transportation planning and programming process has been a priority for federal, state and local officials since the passage of the Intermodal Surface Transportation Efficiency Act (ISTEA) in 1991 its successors, the Transportation Efficiency Act for the 21st Century (TEA-21), Safe, Accountable, Flexible, Efficient Transportation Equity Act: A Legacy for Users (SAFETEA-LU), and the present Moving Ahead for Progress in the 21st Century Act (MAP-21). Therefore the Northern Tier Regional Planning and Development Commission (NTRPDC) Public Involvement & Environmental Justice policies must reflect the mandates of ISTEA, TEA-21, SAFETEA

LU and MAP-21. This Public Participation Plan will take into account any future changes in transportation legislation.

C. Environmental Justice

Public involvement must also take into consideration of the following:

- The Presidential Executive Order 12898
- Department of Transportation Order 5610.2(a)
- FHWA Order 6640.23A

The Environmental Protection Agency defines Environmental Justice as the "fair treatment of people of all races, cultures and income with respect to development, implementation and enforcement of environmental laws, regulations, programs and policies." Fair treatment means that no racial, ethnic or socioeconomic group should bear a disproportionate share of the negative environmental consequences resulting from the operation of industrial, municipal and commercial enterprises and from the execution of federal, state, local, and tribal programs and policies.

Environmental justice at FHWA means identifying and addressing disproportionately high and adverse environmental or human health effects of the agency's programs, policies, and activities on minority populations and low-income populations to achieve a more equitable distribution of benefits and burdens from the agency's activities.

D. Title VI

"No person in the United States shall, on the ground of race, color, or national origin, be excluded from participation in, be denied the benefits of, or be subjected to discrimination under any program or activity receiving Federal financial assistance."

Title VI of the Civil Rights Act of 1964 is the Federal law that protects individuals from discrimination on the basis of their race, color, or national origin in programs that receive federal financial assistance.

There are many forms of illegal discrimination based on race, color, or national origin that can limit the opportunity of minorities to gain equal access to services and programs. Among other things, in operating a federally assisted program, a recipient cannot, on the basis of race, color, or national origin, either directly or through contractual means:

- Deny program services, aids, or benefits;
- Provide a different service, aid, or benefit, or provide them in a manner different than they are provided to others; or

• Segregate or separately treat individuals in any matter related to the receipt of any services, aid, or benefit.

E. Section 504 of the Rehabilitation Act of 1973

Section 504 of the Rehabilitation Act of 1973 provides that no otherwise qualified individual with a disability in the United States shall, solely by reason of her or his disability, be excluded from the participation in, be denied the benefits of, or be subjected to discrimination under any program or activity receiving Federal financial assistance or under any program or activity conducted by any Executive agency or by the United States Postal Service. The American with Disabilities Act of 1990 is a broader civil rights statute that prohibits discrimination against people with disabilities in all areas of public life.

F. Americans with Disabilities Act

The Americans with Disabilities Act of 1990 (ADA) requires involving the community, particularly those with disabilities, in the development and improvement of public services and capital facilities. Meetings and hearings must be held in ADA-compliant buildings. Special accommodations must be made to assist those with disabilities to participate in meetings, planning and programming activities.

G. Disadvantaged Business Enterprise Program (DBE)

The Disadvantaged Business Enterprise Program (DBE) is a legislatively mandated USDOT program that applies to Federal-aid highway dollars expended on federally-assisted contracts issued by USDOT recipients such as State Transportation Agencies and other governmental entities. The U.S. Congress established the DBE program in 1982 to:

Ensure nondiscrimination in the award and administration of DOT-assisted contracts; (DBE Program);

Help remove barriers to the participation of DBEs in DOT-assisted contracts; and Assist the development of firms that can compete successfully in the marketplace outside of the DBE program (DBE Supportive Services).

Firms or teams of firms contracting with Northern Tier Regional Planning and Development Commission must make a good faith effort to achieve the DBE goal in accordance with 49 CFR Part 26, Section 26.53. Northern Tier Regional Planning and Development Commission recognizes DBE certifications by the Pennsylvania Unified Certification Program (www.paucp.com).

Limited English Proficiency (LEP)

"Limited English Proficient" or "LEP" persons are those individuals who do not speak English as their primary language, and who also have a limited ability to read, speak, write or understand English. The key commonality among LEP persons is their inability to communicate effectively in the English language, regardless of their native tongue. People who are multi-lingual, those that speak one or more languages *in addition to being proficient in English*, are not considered to be Limited English Proficient. (See Table VI.)

2. Public Participation Principles

Public Participation is a dynamic activity that requires commitment at all levels of the agency. This public participation plan was compiled using suggestions and guidelines from PennDOT's Every Voice Counts publication. This document can be found here: ftp://ftp.dot.state.pa.us/public/pubsforms/Publications/PUB%20737.pdf

A. Promote Respect

• All citizens and the views they promote are respected by the NTRPDC.

B. Provide Opportunities for Involvement

- Avenues for involvement will be open, meaningful and organized to allow people to participate comfortably. Needs for accessibility, scheduling, location, information, material format and language will be addressed.
- Meetings will be structured to allow informed, constructive exchange.
- The direction and effectiveness of the public involvement effort will be constantly reviewed to ensure active public participation.

C. Be Responsive to Participants

- NTRPDC meetings and events will facilitate discussion that corresponds to participants' level of interest and available time.
- The NTRPDC will fully consider the results of all public involvement activities during decision making and document public responses.

D. Offer Substantive Work

• Public processes will provide participants purposeful involvement, allowing useful feedback and guidance. Effective public participation is a

- two-way street public input must come from informed opinions and ideas.
- A clearly defined purpose and set of objectives are needed for initiating a public dialogue on transportation plans, programs and projects.
- Participants will be encouraged to grapple with the many competing transportation interests, issues and needs in the region.

E. Provide a Predictable Transportation Planning Process

 The transportation planning process will be understandable and known well in advance, in order to make the process coherent and comprehensible.

F. Outreach & Communication

- Effective outreach strategies must be tailored to fit the identified audience and the issue at hand. Notification procedures must effectively target the identified audience.
- Outreach and education will be continuous and repetitive in order to increase public knowledge and involvement.
- Efforts to reach new constituencies will include outreach to low-income, senior, youth, minority, refugee and accessibility-issued communities.
 These efforts must be tailored to ensure meaningful participation of these constituents.
- The NTRPDC will be mindful of the evolution of communications tools and continue to evaluate new tools to expand outreach methods along with gathering input from all stakeholders.
- Informational materials will be clear, concise and address participants' questions.

3. Community/Region Profile

Data from the 1980, 1990, 2000 and 2010 Censuses shows an increase in population by a little more than +1% from 174,550(1980) to 176,653(1990) to 181,008(2000) to 182,791(2010) people. Keep in mind these numbers may not reflect transient populations associated with the Marcellus Shale exploration occurring within the region. Of this population, 97% are white persons, 0.6% are African Americans, and 1.2% are persons of Hispanic or Latino origin. Additionally, the combined total of American Indian, Alaska Native, Asian, Native Hawaiian and other Pacific Islander residents is approximately

0.6% of the region's population. Persons age 65 years and older make up 17.9% of the region's population. The following Tables I. through V. portray this data. Poverty status can be found on Table III.

Within the region the older resident population of 60 years and above has increased while the younger resident population, 0-59 years, has decreased. These population trends may indicate that the population is aging as a whole and/or people of the younger generation

consid	ered.									
			Pop	ulation: Norther	n Tier Region by C	ounty				
County	1980		1990	2000	2005 Est.		2010	Change		
Bradford	62,919		60,967	62,761	62,544	62	2,622	0.1%		
Sullivan	6,349		6,104	6,556	6,369		6,428	0.9%		
Susquehanna	37,876		40,380	42,238	41,700	4:	3,356	4.0%		
Tioga	40,973		41,126	41,373	41,888	4	1,981	0.2%		
Wyoming	26,433		28,076	28,080	28,230	2	3,276	0.2%		
TOTAL	174,550		176,653	181,008	180,731	18:	2,663	1.1%		
Source: Ameri	can Fact Find	der, Burea	au of the Censu	ıs 2010						
				Ta	ble II.					
				Population: By	Age and Sex 2010					
	Population by Sex					Population by Age	Group			
Bradford	Male:	30,828			0-4	5-19	20-59		60-64	65+
DIAUIUIU	Female:	31,794			6.00%	19.00%	50.50%		6.70%	17.70
Sullivan	Male: Female:	3,307 3,121			4.00%	15.40%	48.10%		8.40%	24.10
	i ciliale.	0,121			4.0070	13.40/0	70.1070		0.4070	24.10
Susquehanna	Male:	21,795								
	Female:	21,561			5.00%	18.60%	51.00%		7.20%	18.10
Tioga	Male	20,573								
	Female	21,408			5.30%	19.20%	51.10%		6.60%	18.00
Wyoming	Male:	14,134								
	Female:	14,142			5.40%	19.10%	52.50%		6.90%	16.10

8

		Table III.					
Population: Social and Economic Factors Median Income and Poverty							
	Wedian	ilcome and Pover	Ly				
		Population					
		рашин					
	Total Persons	Total Non-Family	Total Families				
Pennsylvania	12,702,379	1,757,597	3,261,307				
Bradford	62,622	8,018	17,303				
Sullivan	6,428	1,031	1,746				
Susquehanna	43,356	5,666	12,132				
Tioga	41,981	5,451	11,276				
Wyoming	28,276	3,576	7,661				
		Incomo					
		Income					
	Non Family	Fam ily	Household				
Pennsylvania	\$29,221	\$65,980	\$52,267				
Bradford	\$23,662	\$54,618	\$44,650				
Sullivan	\$21,758	\$50,679	\$38,981				
Susquehanna	\$26,529	\$55,794	\$46,815				
Tioga	\$21,829	\$51,374	\$42,607				
Wyoming	\$26,078	\$58,108	\$48,626				
_	Poleur Berreit I e						
	Below Poverty Leve	1					
	Individual	Families					
Pennsylvania	13.1%	9.1%					
Bradford	14.1%	9.9%					
	40.00/	6.2%					
Sullivan	13.9%						
	12.2%	8.9%					
Sullivan		8.9%					

^{*}The poverty threshold for individuals in 2010 is \$11,137. Households below poverty threshold in 2010 is \$14,676.

^{*}Nonfamily indicates a householder living alone or not with relatives.

				Table V					
			Popi	ulation: B	v Race				
P	opulation	1	White	Afr	ican Amer	ican	Latino E	thnicity	Othe
1.	202270		94.00/		10.00/		<i>E</i> -	70/	1.6%
12	2,102,318		01.970		10.6%		5.1	76	1.076
	62,622		97.5%		0.5%		1.1	۱%	0.9%
	6,428		95.9%		2.6%		1.4	1%	0.1%
	43,356		98.0%		0.4%		1.3	3%	0.3%
-	41,981		97.3%		0.8%		1.0)%	0.9%
	28.276		97.4%		0.7%		1.5	5%	0.4%
			0,0					,,,	0.170
									_
partment o	of Commerc	ce, Bure	eau of Cens	sus, 2010 (Census of P	opulatio	n and Housi	ng	
partment o	of Commerc	ce, Bure		Table VI.		opulatio	n and Housi	ng	
partment o	of Commerc	ce, Bure		Sus, 2010 (Table VI.		opulatio	n and Housi	ng	
partment c	of Commerc	ce, Bure		Table VI.		opulatio	n and Housi	ng	
			Limi	Table VI.	oficiency	opulatio		ng	
Dartment of Bradford		ce, Bure	Limi	Table VI.		opulatio	n and Housi	ng	
			Limi	Table VI.	oficiency	opulatio		ng	
			Limi	Table VI.	oficiency	opulatio		ng	
Bradford		Sullivan	Lim i	Table VI.	Tioga	opulatio	Wyoming	ng	
Bradford 58,910 57,029		Sullivan 6,177 6,008	Lim i	Table VI. ted English Pro Jehanna J.037	Tioga 39,839 38,965	opulatio	Wyoming 26,740 25,951	ng	
Bradford 58,910		Sullivan	Lim i	Table VI. ted English Pro	Tioga 39,839	opulatio	Wyoming 26,740	ng	
Bradford 58,910 57,029		Sullivan 6,177 6,008	Lim i Susqi	Table VI. ted English Pro Jehanna J.037	Tioga 39,839 38,965	opulatio	Wyoming 26,740 25,951	ng	
58,910 57,029 716 301		6,177 6,008 103	Limil Susqi	Table VI. ted English Pro uehanna 1,037 0,082 81	39,839 38,965 347	opulatio	26,740 25,951 309	ng	
58,910 57,029 716		6,177 6,008	Limil Susqi	Table VI. ted English Pro Jehanna J.037	7 ioga 39,839 38,965 347 80 393	opulatio	26,740 25,951 309 79	ng	
58,910 57,029 716 301		6,177 6,008 103	Susqi 41	Table VI. ted English Pro uehanna 1,037 0,082 81	39,839 38,965 347	opulatio	26,740 25,951 309	ng	
58,910 57,029 716 301		6,177 6,008 103 84	Limil Susqi	Table VI. ted English Pro uehanna 1,037 0,082 81	7 ioga 39,839 38,965 347 80 393	opulatio	26,740 25,951 309 79	ng	
58,910 57,029 716 301 951 342		6,177 6,008 103 84 44 20	Lim I	Table VI. ted English Pro Jehanna J.,037 J.,0382 J.,0382 J.,0383 J.,0384 J.,0384 J.,0384 J.,03853 J.,0384 J.,03853 39,839 38,965 347 80 393	opulatio	Wyoming 26,740 25,951 309 79 371 52	ng		
58,910 57,029 716 301 951		6,177 6,008 103 84 44	Lim I	Table VI. ted English Pro uehanna 1,037 0,082 81 469	39,839 38,965 347 80 393	opulatio	Wyoming 26,740 25,951 309 79 371 52	ng	
58,910 57,029 716 301 951 342		6,177 6,008 103 84 44 20	Lim I	Table VI. ted English Pro Jehanna J.,037 J.,0382 J.,0382 J.,0383 J.,0384 J.,0384 J.,0384 J.,03853 J.,0384 J.,03853 39,839 38,965 347 80 393	opulatio	Wyoming 26,740 25,951 309 79 371 52	ng		
58,910 57,029 716 301 951 342 154		6,177 6,008 103 84 44 20	Lim I	Table VI. ted English Production	39,839 38,965 347 80 393 44	opulatio	Wyoming 26,740 25,951 309 79 371 52 102 58	ng	
		62,622 6,428 43,356	Population 12,702,379 62,622 6,428 43,356 41,981 28,276	Population White 12,702,379 81.9% 62,622 97.5% 6,428 95.9% 43,356 98.0% 41,981 97.3%	Population White Afr 12,702,379 81.9% 62,622 97.5% 6,428 95.9% 43,356 98.0% 41,981 97.3%	Population White African Amer 12,702,379 81.9% 10.8% 62,622 97.5% 0.5% 6,428 95.9% 2.6% 43,356 98.0% 0.4% 41,981 97.3% 0.8%	Black or African American	Black or Hispa	Black or

Additional information about each county can be found in the attached **County Profile Pages.** (Appendices A-F)

The overwhelmingly predominant language spoken in the region is English as indicated over the last four censuses. NTRPDC will undertake an analysis of the region to determine whether other languages are spoken in sporadic locations throughout the region. This study will be completed if and when future census data suggests it will be necessary. Upon completion of this analysis the PPP will be amended accordingly to reflect the outcome and needs generated.

4. Major NTRPDC Activities and Public Participation

A. Northern Tier Long Range Transportation Plan (LRTP)

Northern 1	Tier Long Range Transportation Plan (LRTP)
Participation Element	Vehicle
Document Availability	Via website (Executive Summary), mail, County Planning
	Commission Offices, NTRPDC Offices
Comment Opportunities	All public comments received during the comment period will be
	considered including letters, emails, phone calls, etc.
Public Meeting	One meeting prior to recommending adoption by the NTRPO
	RTAC to the NTRPDC Executive Committee. Meeting minutes
	will document public comments/input and consideration of these
	comments/input will be reflected in the follow up documentation
V 1	or through changes to the LRTP.
Initial Notice Period/Type	Thirty (30) calendar days prior to the Public Comment period
	ending, published in The Daily Review, The Wellsboro Gazette,
	The Sullivan Review, The Susquehanna County Independent, The
	New Age Examiner. Any other opportunities to publicize in
	known gathering places or events along with short articles in
Public Meeting Notice	township newsletters and NTRPDC's quarterly newsletter. Ten (10) calendar days prior to meeting and following the Public
Period / Type	Comment Period, published in The Daily Review, The Wellsboro
renou/Type	Gazette, The Sullivan Review, The Susquehanna County
	Independent, The New Age Examiner. Any other opportunities to
	publicize in known gathering places or events along with short
	articles in township newsletters and NTRPDC's quarterly
	newsletter.
Amendment Notice	Thirty (30) calendar days prior to the Public Comment period
Period/Type	ending, published in The Daily Review, The Wellsboro Gazette,
Torrow Typo	The Sullivan Review, The Susquehanna County Independent, The
	New Age Examiner
Evaluation Technique	Number of participants at meetings, number of comments
1	received, counts on website.

B. Transportation Improvement Program (TIP)

Transportation Improvement Program (TIP)
--

Participation Element	Vehicle
Document Availability	Forty (40) Public Libraries throughout the region, Mansfield
	University Library, Regional Legislators Offices, County
	Commissioners Offices, PENNDOT District 3.0 & District 4.0
	Offices, NTRPDC Offices
Comment Opportunities	All public comments received during the comment period will be
	considered including letters, emails, phone calls, etc.
Public Meeting	One meeting prior to recommending adoption by the NTRPO
	RTAC to the NTRPDC Executive Committee. Meeting minutes
	will document public comments/input and consideration of these
	comments/input will be reflected in the follow up documentation
	or through changes to the LRTP.
Initial Notice Period/Type	Thirty (30) calendar days prior to the Public Comment period
	ending, published in The Daily Review, The Wellsboro Gazette,
	The Sullivan Review, The Susquehanna County Independent, The
	New Age Examiner. Any other opportunities to publicize in
	known gathering places or events along with short articles in
	township newsletters and NTRPDC's quarterly newsletter.
Public Meeting Notice	Ten (10) calendar days prior to meeting and following the Public
Period / Type	Comment Period, published in The Daily Review, The Wellsboro
	Gazette, The Sullivan Review, The Susquehanna County
	Independent, The New Age Examiner. Any other opportunities to
	publicize in known gathering places or events along with short
	articles in township newsletters and NTRPDC's quarterly
	newsletter.
Amendment Notice	Depending on the project type and cost of amendment, different
Period/Type	processes are required. See policy adopted July 2006.
Evaluation Technique	Number of participants at meetings, number of comments
	received, counts on website.

C. Public Participation Plan

	Public Participation
Participation Element	Vehicle
Document Availability	Via website, mail, NTRPDC Offices, county offices
Comment Opportunity	Minimum public comment period of 45 calendar days for initial
	adoption of draft public participation plan. All public comments
	received during the comment period will be considered including
	letters, emails, phone calls, etc.
Public Meeting	One at initial adoption. Meeting minutes will document public
	comments/input and consideration of these comments/input will
	be reflected in the follow up documentation or through changes to
	the LRTP.
Initial Notice Period/Type	Minimum public comment period of 45 calendar days. Any other
	opportunities to publicize in known gathering places or events
	along with short articles in township newsletters and NTRPDC's
	quarterly newsletter.
Amendment Notice	Minimum public comment period of 45 calendar days
Period/Type	

Evaluation Technique	Number of participants at meetings, number of comments
	received

D. Municipal Outreach Activity

The NTRPDC facilitates two public/private partnership driven Equipment Shows for municipal officials and their employees. These shows have been in existence for over 15 years each. Each show has annually attracted over 350 attendees from numerous counties within the NTRPO region and from surrounding counties.

E. Special Studies: Scoping, Technical Assistance, Corridor Studies

These studies and plans are specialized and require individualized public involvement strategies. NTRPDC relies on PENNDOT to develop and implement public involvement strategies for projects. NTRPDC through consultant selection and the Request for Proposal process and document stresses public involvement "early and often" in every special planning program and project. The NTRPDC will continue to make this an integral part of the RFP and contract development process.

5. Outreach Techniques

Current Outreach Techniques

Technique	Description	Promotion	Evaluation
Website	Provides limited	Long Range	Number of hits and
	general information	Transportation Plan	downloads
	about NTRPO	Executive Summary	
Legal Notices	Classified	Public Meetings	Attendance at public
	advertisements in the		meetings
	Daily Review,		
	Sullivan Review,		
	Susquehanna County		
	Independent,		
	Wellsboro Gazette,		
	New Age Examiner		
Public Meetings	To solicit public	Final Comment	Participation at the
	comments on final		public meetings
	products/projects and		
	plan amendments		

Although these efforts have been some what successful, there is a feeling that more could be done to increase public participation. The following suggestions are offered:

- Form a Public Participation Committee to oversee, recommend and suggest methods to improve public participation.
- Issues have to be important to people's lives, "What's in it for me?" People are busy and need to understand the benefits of their participation.
- People may think that their input won't make a difference; the NTRPDC has to show otherwise.
- How does the NTRPDC directly impact citizens?
- Planning feels nebulous.
- People have to be involved and complete tasks to maintain interest.

Along with these thoughts, the following suggestions are put forth by the NTRPO to enhance the NTRPDC public participation efforts:

Technique	Description	Promotion	Evaluation
Information Center	Central repository for	Provides a central	Visits, calls, emails.
located at the	documents,	place to find NTRPO	
NTRPDC Offices and	publications and other	information	
on the Website.	information for public		
	inspection.		
Website	Create a NTRPO	Provide timely	Number of hits,
	specific section on the	information relevant	requests and
	NTRPDC Website.	to the region. LRP,	downloads
		TIP, Public Input via	
		survey, etc.	
Informational	General Topics for	TIP Process, LRP,	Number of brochures
Brochures	informational	The planning and	distributed and
	purposes	programming process,	requested.
		project selection, etc.	

The NTRPDC has been much less successful in engaging minority and low-income communities. To improve our efforts in the environmental justice arena, we identify the following strategy to engage minority and low-income communities in transportation decision making:

- Work with the Public Participation Committee to target "Avenues of Outreach." Example: Working with the regional housing authorities to hold meetings and events at their facilities.
- The public input process should be tailored to use adaptive or innovative approaches that overcome linguistic, institutional, cultural, economic, historical or other potential barriers to effective participation in the decision making process.

- Developing a database of contact information of underserved populations by identifying community leaders in these underserved populations and add them to the mailing list and regional email list.
- Work with community groups, if present within the region, to publicize events and activities.

6. Public Meetings & Privacy Policy

A. Public Meetings

In order to maximize participation, public involvement meetings should be held at a variety of times and at a variety of venues. For topic or geographically specific meetings, meetings should be held at locations convenient to the group targeted for involvement.

The NTRPDC encourages municipalities and state agencies to coordinate their outreach plans, when possible, with the NTRPDC workshops and meetings to consolidate public involvement activities.

For monthly RTAC meetings, members and alternates are sent meeting notification, agendas, and appropriate documents at least one week prior to the actual meeting date, except in the case of special meetings. RTAC agendas and meeting minutes are mailed to all county commissioners, legislators and others as requested. Information should be available ahead of the meeting and should include: agendas, meeting background information, previous meeting minutes, public notices, public comment period information and a contact person.

The Americans with Disabilities Act of 1990 (ADA) requires involving the community, particularly those with disabilities, in the development and improvement of public services and capital facilities. Meetings and hearings must be held in ADA compliant buildings. Special accommodations must be made to assist those with disabilities to participate in meetings, planning and programming activities:

- Where possible, meetings will be held in places that are convenient to alternate transportation modes.
- Special assistance, if required, will be made available, upon request at least ten (10) calendar days prior to the event. All public meeting notices and advertisements shall state the following, "If you require special assistance to attend or participate in this meeting or need additional information please contact the NTRPDC Representative noted below ten days prior to the meeting event so that the special assistance can be accommodated."

- NTRPDC will include language in its public notices and advertisements relating to nondiscrimination and avenues of redress if an individual feels they have been discriminated against. All public meeting notices and advertisements shall state the following, "Under Title VI of the Civil Rights Act of 1964. If you feel you have been denied participation in, or denied benefits of, or been subject to discrimination, in regard to this project development or otherwise discriminated against because of race, ethnic or socioeconomic status. You may contact Kim D. Barnes, Deputy Director, NTRPDC."
- Identify alternative meeting sites, such as churches, schools and senior centers to reach traditionally underserved populations.

B. Privacy Policy

With the launch of the newly updated NTRPDC website, a privacy policy should be developed to protect any information gathered by website cookies or downloads.

In terms of public meetings, all public sign-in sheets must print the following disclaimer: "If personal information is requested and volunteered by the user, state law and federal Privacy Act of 1974 may protect it. However, this information is a public record once you provide it, and may be subject to public inspection and copying if not protected by federal or state law."

7. Evaluation Procedures for Public Participation

NTRPDC will evaluate the procedures for public involvement constantly. In order for meaningful and inclusive involvement, constant evaluation through a "after action review" is necessary. After action reviews (AAR) allow constant evaluation and constant revaluation of public participation principles and outreach attempts. These AAR findings will be incorporated into subsequent involvement events and if significant used as amendments and updates to the PIP.

NTRPDC will update the PPP on a five (5) years cycle concurrent with the Transportation Improvement Program (TIP) update cycle.

How to Get Involved

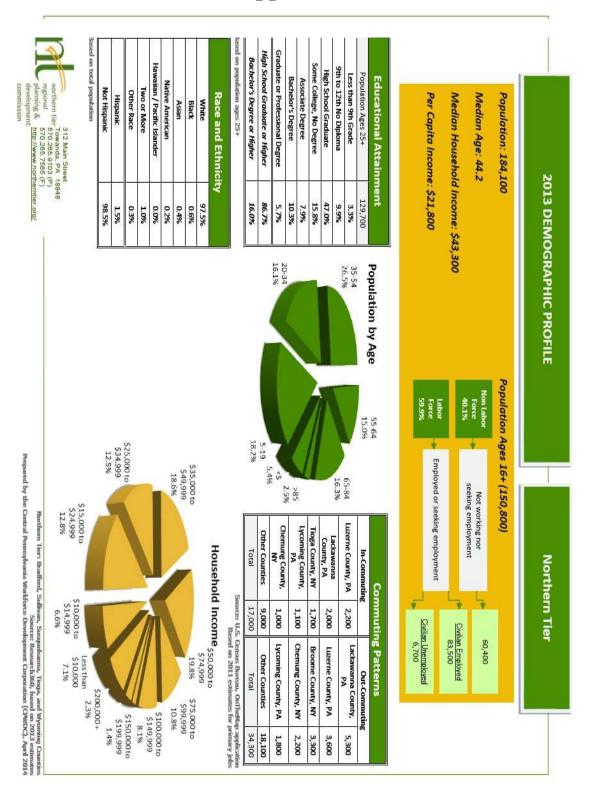
Want to get involved in the NTRPDC's activities? We periodically arrange public forums, public meetings and special presentations to select groups and interested civic groups. We maintain a mailing list and are contemplating development of a newsletter. Our meetings are notified via the Daily Review (Bradford County), Sullivan Review (Sullivan County), New Age Examiner (Wyoming County), Susquehanna Independent (Susquehanna County), Wellsboro Gazette (Tioga County).

The RTAC currently meets the second Monday of the month at 10 am, at the NTRPDC Offices (312 Main Street, Towanda, PA). We recommend confirming all meetings with the NTRPDC staff or via the website (www.northerntier.org). All meetings are open to the public and a public comment period is available at all meetings.

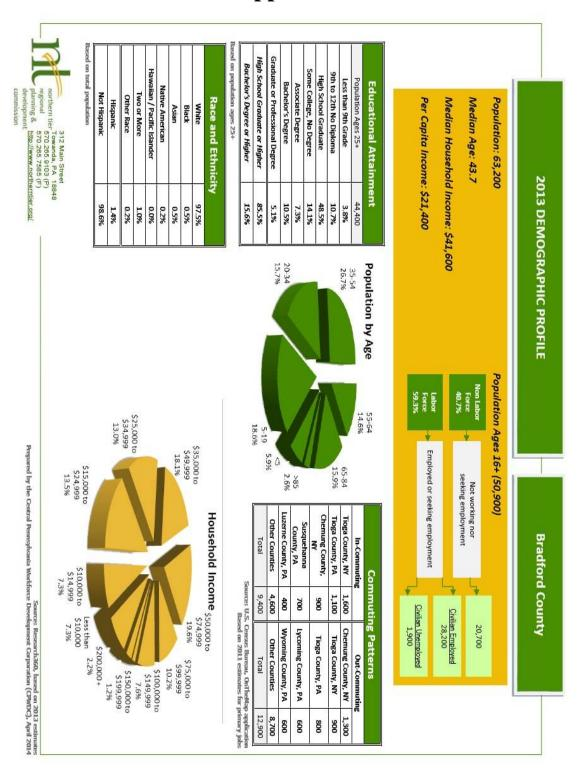
Northern Tier Regional Planning and Development Commission 312 Main Street, Towanda, PA 18848 570.265.9103 (phone) 570.265.7585 (fax) 888.868.8800 (toll free phone) www.northerntier.org info@northerntier.org

Our offices are handicapped accessible. This document, as well as others by our agency, can be made available in alternative media formats for people with disabilities.

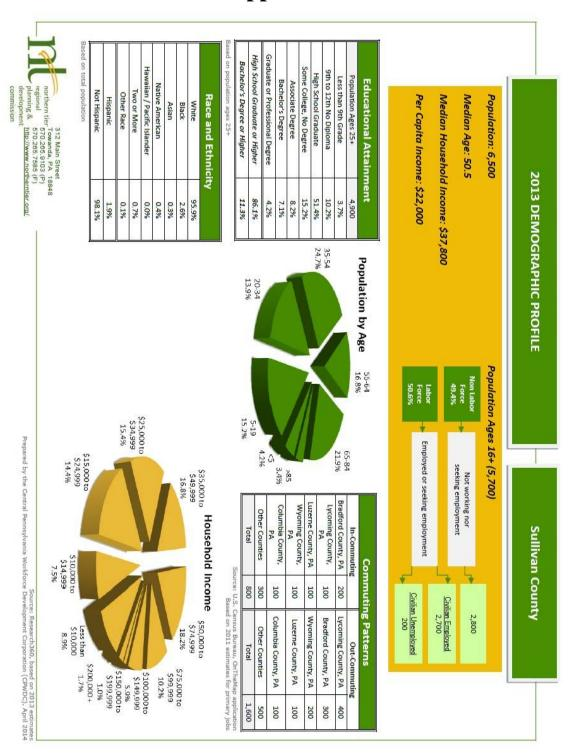
Appendix A



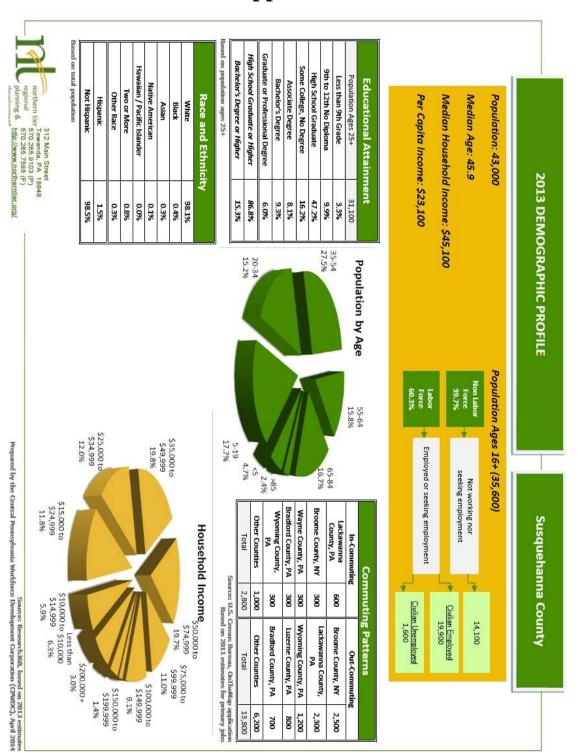
Appendix B



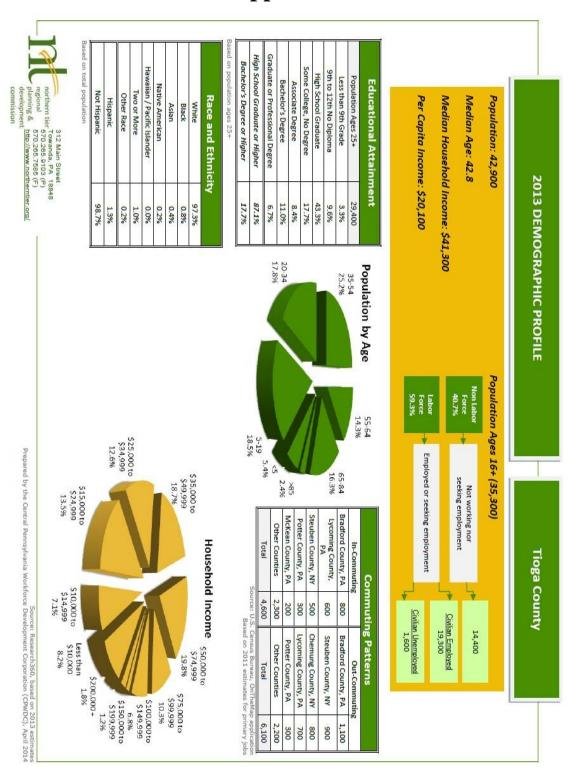
Appendix C



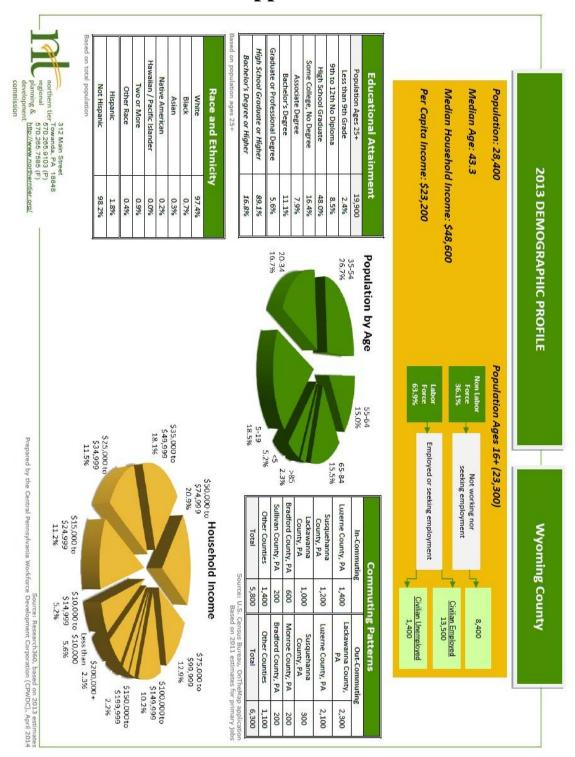
Appendix D



Appendix E



Appendix F



2019-2022 Transportation Improvement Program (TIP) Project Selection Process

Northern Tier Regional Planning and Development Commission (NTRPDC)

The federal Fixing America's Surface Transportation (FAST) Act legislation and the federal *Statewide and Metropolitan Transportation Planning Final Rule* (Title 23 U.S.C. Section 34 and Title 49 U.S.C. Section 1607) require that local and state officials work cooperatively to maintain a continuous and comprehensive long-range transportation planning program in all urbanized areas with a population of over 50,000 persons in the United States. This Federal mandate is carried out by a formal group called a "Metropolitan Planning Organization (MPO)." The FAST Act also recognizes the designation of Regional Transportation Planning Organizations (RTPOs) to carry out these processes outside of urbanized areas. The FAST Act and the federal rule specify the primary roles and responsibilities of MPOs and RTPOs. The NTRPDC is responsible for fulfilling these federal requirements in the established RTPO area.

Every two years, Pennsylvania's MPO and RTPO Planning Partners, including the NTRPDC, work in partnership with PennDOT, local transit providers and area local officials to identify priority transportation needs and develop a new Transportation Improvement Program (TIP) to address these needs over the next four year period.

The TIP details the planned expenditure of federal funds and state capital funds for specific programs and projects, within specified limits of fiscal constraint. In order to be included on the TIP, programs and projects must be included on the Planning Partner's adopted Long Range Transportation Plan (LRTP) or addressed through reserve line items included on the LRTP. The TIP years are based on the federal fiscal year, which extends from October 1 to September 30.

The list of projects on the TIP coincides with the First Four Year segment of the Commonwealth of Pennsylvania's Twelve Year Program (TYP), which is developed by PennDOT and adopted by the State Transportation Commission (STC) every two years, at the same time as the TIP.

In addition to the FAST Act, the Clean Air Act Amendments (CAAA) of 1990 specifies planning activities for areas exhibiting air quality that is not in attainment with acceptable standards. Prior to 2004, air quality in all counties within the NTRPDC area were in attainment with the standards in the CAAA, and there were no special planning activities or processes required of the partner. Air quality standards that became effective in June 2004 designated Tioga and Wyoming Counties as non-attainment areas for ozone. However, subsequent air quality measurements enabled both counties to be redesignated as attainment "maintenance" areas.

In 2013, legal proceedings at the federal level resulted in a change of standards, and both Tioga and Wyoming Counties were determined to be "attainment" areas. Thus, special planning activities and air quality conformity analysis are no longer required as part of preparation of the LRTP and TIP. The last air quality conformity analysis was completed in 2012 for the previous 2013-2016 TIP.

The NTRPDC works to educate the general public on transportation programs and encourages interested citizens to participate in the STC public involvement process. The public is notified of the opportunity to provide input via the STC Twelve Year Program update outreach processes, and the Planning Partners review public feedback compiled by the STC. Partners also regularly solicit public input on transportation priorities through public meetings, press releases, surveys, etc. Additionally, NTRPDC also coordinates the Regional Transportation Advisory Committee (RTAC), which is made up of members appointed by its partner counties.

The RTAC is a vital tool for gathering input from local stakeholders to help establish regional goals and priorities throughout the planning process.

During the update cycle meetings are held with PennDOT staff to review candidate lists of projects for possible inclusion in the TIP, considering previous public involvement and undertaking a consistency check with LRTPs and with local/county priorities. The project priorities and essential project information are compiled in the Draft TIP documentation made available to the public as part of a 30-day public comment period before adoption by the NTRPDC – RTAC and Executive Committees.

Projects in the TIP address a variety of transportation modes, including improvements to roadways, bridges, transit, bicycle and pedestrian facilities, rail freight facilities and airports. In recent years, system maintenance has required a growing share of the Commonwealth of Pennsylvania's limited resources. Consequently, the TIP places high priority on projects that rehabilitate, reconstruct, and renew the existing and aging transportation infrastructure. Fiscal constraints also mean that very few new projects are typically added to the TIP during each update.

The projects selected for inclusion on the 2019-2022 TIP, which were not carryovers from the previous TIP, are consistent with PennDOTs new "Transportation Investment Plan." The purpose of the Transportation Investment Plan is to make ongoing assessments and to reevaluate the data associated with the transportation decision-making process by ensuring that each dollar invested is being directed in a fashion that meets a "strategic direction" and that enhances the overall "performance" of the Commonwealth's transportation system. The Investment Plan focuses on the following four priority areas:

- Bridges on the National Highway System (NHS)
- Roadway conditions on the NHS
- Bridges on the remainder of the roadway system
- Roadway conditions on the remainder of the system

In addition, projects are also programmed from the following sources:

- Project priorities and line items specified in the most recent update of the NTRPDC LRTP (2015) which focuses on Transportation Infrastructure Improvements as well as projects that support Community and Economic Development. These Projects are broken down into four reserve line items identified within the plan.
 - Safety Study Implementation line item
 - o Local Road line item
 - Local Bridge line item
 - Towanda/Wysox Congestion Relief Projects line item
- Recommendations from the region's adopted Coordinated Public Transit Human Services Transportation Plans
- Priorities of key project sponsors such as PennDOT Engineering District staff, local fixed route and shared ride transit providers
- Project priorities committed to as part of the Decade of Investment (DOI) list generated during consideration of Pennsylvania transportation legislation known as Act 89
- Safety needs identified through statewide Intersection Safety Implementation and Roadway Departure Implementation Plans as well as the NTRPDC Safety Corridor Analysis (2012)
- Local Bridge Projects prioritized by the process set forward in the most recent LRTP update

NTRPDC makes a concerted effort to select the suite of projects that would provide the greatest possible improvement in asset conditions and improve the overall "performance" of the system.

NTRPDC's TIP may include funds for several projects that received funding from programs allocated on a statewide basis, including the following:

- Transportation Alternatives Program
- Appalachian Regional Commission Local Access Road Program
- Automated Red Light Enforcement and Green Light–Go Programs
- Multimodal Transportation Fund
- Congested Corridor Improvement Program
- Rapid Bridge Replacement Program (P3)
- Highway-Rail Grade Crossing Safety Program (RRX)
- Highway Safety Improvement Program (HSIP) Statewide Set-aside

As new projects are successful in obtaining funding through these programs, NTRPDC will consider adding the projects to the approved TIP.

Public Transportation Projects

The TIP includes public transportation projects and line items being carried forward from the previous 2017-2020 TIP. The transit projects reflect the priorities established by:

- 1. The project prioritization process for the LRTP
- 2. The recommendations in each Planning Partner's adopted Coordinated Public Transit Human Services Transportation Plan
- 3. The priorities expressed by fixed route and shared ride transit providers



312 Main Street, Towanda, PA 18848 Phone: (888) 868-8800 Fax: (570) 265-7585 https://www.northerntier.org

2019-2022 Northern Tier

Transportation Improvement Program (TIP)

Environmental Justice – Benefits and Burdens Analysis

Overview of Environmental Justice or EJ:

Public participation must take into consideration the Presidential Executive Order 12898, Environmental Justice. Executive Order 12898 states:

Each Federal agency shall make achieving environmental justice part of its mission by identifying and addressing, as appropriate, disproportionately high and adverse human health or environmental effects of its programs, policies, and activities on minority populations and low-income populations. Each Federal agency, whenever practicable and appropriate, shall collect, maintain, and analyze information assessing and comparing environmental and human health risks borne by populations identified by race, national origin, or income. To the extent practical and appropriate, Federal agencies shall use this information to determine whether their programs, policies, and activities have disproportionately high and adverse human health or environmental effects on minority populations and low-income populations.

The Federal Highway Administration articulates three fundamental Environmental Justice principles:

- To avoid, minimize, or mitigate disproportionately high and adverse human health and environmental effects, including social and economic effects, on minority populations and lowincome populations.
- To ensure the full and fair participation by all potentially affected communities in the transportation decision-making process.
- To prevent the denial of, reduction in, or significant delay in the receipt of benefits by minority and low-income populations.

Therefore, all recipients of Federal aid are required to certify, and the USDOT must ensure, nondiscrimination under Title VI of the Civil Rights Act of 1964. For the purposes of long-range transportation planning, Metropolitan Planning Organizations (MPOs) and the Regional Transportation Planning Organizations (RTPOs) must address EJ in the process of developing and advancing transportation programs and projects. Of central importance to the continued implementation of EJ principles within DOT is its 1997 internal EJ Order, which establishes procedures and guidance for the Department and its Offices of Administration (OAs) to implement Executive Order 12898. The DOT Order is intended to ensure a consistent approach toward achieving EJ within the Department and to guarantee that all DOT components fully consider and incorporate, as appropriate, EJ principles in existing programs, policies, and activities. The Order also reaffirms DOT's commitment to ensuring that

non-discrimination is an integral part of its programs, policies, and activities. Executive Order 12898 and the accompanying Presidential Memorandum underscore the importance of utilizing existing laws-including the National Environmental Policy Act (NEPA) and Title VI- to ensure that all persons live in a safe and healthy environment. Specifically, Title VI prohibits discrimination on the basis of race, color, or national origin in programs or activities receiving Federal financial assistance. Consistent with Title VI and the E.O., the DOT Order emphasizes the importance of ensuring that programs or activities funded by DOT which affect human health or the environment do not discriminate on the basis of race, color, or national origin. The DOT Order also emphasizes that EJ principles apply to planning and programming activities and that requirements, such as NEPA, be administrated so as to identify the risk of disproportionately high and adverse effects early in the development of the program, policy, or activity so that positive corrective action can be taken. The DOT Order also provides for data collection and research, as needed, to provide information to comply with Executive Order 12898.

To ensure that the Northern Tier RPO meets the principles laid out by the Federal Highway Administration, US census tract data is gathered and an Environmental Justice mapping analysis is completed utilizing Geographic Information Systems (GIS) in order to determine where minority and low-income populations may exist. Projects are then overlaid onto this map and project specific analysis is completed to determine the "benefits and burdens" on how transportation investments are affecting the region's minority and low-income populations.

Environmental Justice Populations of Concern

Definitions of Traditionally underserved populations are as follows:

- Minority: Persons considered to be minorities are identified by the Census as people of African,
 Hispanic, Asian, American Indian, or Alaskan Native origin. Executive Order 12898, the DOT and
 FHWA Orders on Environmental Justice consider minority persons and persons belonging to any
 of the following groups:
 - o Black A person having origins in any of the black racial groups of Africa.
 - Hispanic A person of Mexican, Puerto Rican, Cuban, Central or South American, or other Spanish culture or origin, regardless of race.
 - Asian A person having origins in the Far East, Southeast Asia, or the Indian subcontinent.
 - American Indian and Native Alaskan Native- A person having origins in North America and who maintains cultural identification through tribal affiliation or community recognition.
- <u>Low Income</u>: A person whose household income is at or below the U.S. Department of Health and Human Services poverty guidelines.
- Elderly: Any person over the age of 65.
- <u>People with Disabilities:</u> Under the Americans with Disabilities Act of 1990, a qualified individual with a disability is a person that 1) has a physical or mental impairment that substantially limits one or more major life activities; 2) has a record of such an impairment; or 3) is regarded as having such an impairment.

• <u>Limited English Proficiency:</u> people who do not speak English as their primary language and have a limited ability to read, speak, write or understand English may be considered limited English proficient.

Public Participation

The Northern Tier Regional Planning and Development Commission and the Rural Transportation Advisory Committee have distributed copies of the Draft FFY 2019 – 2022 Transportation Improvement Program (TIP) for public review and comment. The document will be available for 30 days at the following locations or by calling (570) 265-1540.

- Bradford County Commissioners Office
- Sullivan County Commissioners Office
- Susquehanna County Commissioners Office
- Tioga County Commissioners Office
- Wyoming County Commissioners Office
- All Libraries within Bradford County
- All Libraries within Sullivan County
- All Libraries with Susquehanna County
- All Libraries with Tioga County
- All Libraries within Wyoming County
- Representative Boback Office
- Representative Fritz Office
- Representative Pickett Office
- Representative of District 68
- State Senator Baker Office
- State Senator Scarnati Office
- State Senator Yaw Office
- Northern Tier RPO Office
- www.northerntier.org

A public meeting will be held to receive comments on May 22, 2018 from 10 a.m. till 12 p.m. at the Northern Tier RPO Office building, Towanda, PA. If you require special assistance to attend or participate in this meeting or need additional information please contact Brian Baker at (570) 265-1540 ten days prior to the meeting event so that the special assistance can be accommodated. Written comments and questions may be addressed to NTRPDC c/o Brian Baker, 312 Main Street, Towanda, PA 18848. All comments must be received no later than COB, May 30, 2018.

The Rural Transportation Advisory Committee will officially approve the TIP at a public meeting on Monday August 13, 2018.

Notices were also mailed to Native American Tribes and Nations whose ancestors had at one time lived in Bradford, Sullivan, Susquehanna, Tioga, and Wyoming Counties.

Identifying Environmental Justice Areas

Methodology:

The method used to identify and locate Environmental Justice (EJ) communities with the Northern Tier RPO region consisted of identifying census block groups where minority and low-income populations exceeded the respective regional thresholds. Data was gathered regionally at the Census block group level for Minority and Low income individuals and then the total number of persons in each of the groups is divided by the region's total population. This provides the regional average for each of the EJ communities. Any census block group that meets or exceeds the regional average, or threshold, is considered to be an EJ sensitive area. All data is from the Census Bureau's American Community Survey 2010 census data. Census data was mapped using ArcGIS software and then the FFY 2019-2022 Transportation Improvement Program (TIP) projects were overlaid to get a better picture of potential Benefits and Burdens throughout the region.

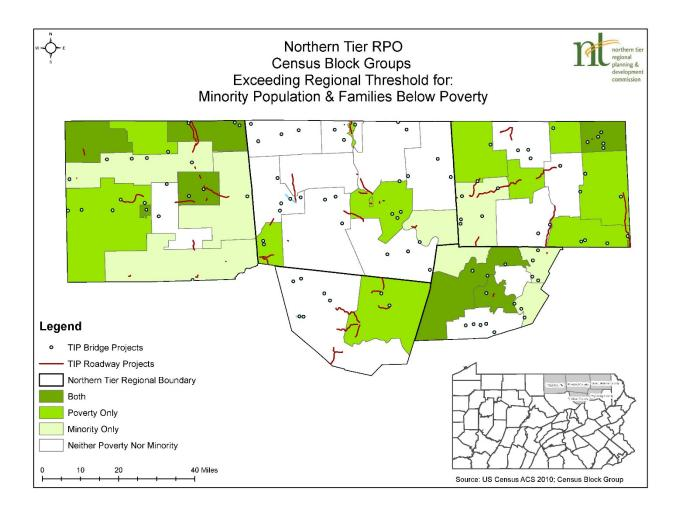
Defining Target Environmental Justice Population "Thresholds":

Averages of regional totals for various target populations were calculated as shown below. Northern Tier concluded that using the thresholds whereby areas that fall above or below the average for the service area provides insight to both PennDOT and the RPO for areas of consideration when analyzing the Benefits and Burdens to the transportation system. Census block groups with minority populations and populations with family poverty levels greater than the regional average were considered:

- **EJ Block Group**: a census block group with a population that has either:
 - A higher percentage of families below poverty than the regional average of
 4.8% per census block group.
 - A higher percentage of minority residents than the regional average of 2.5% per census block group.
- Non-EJ Block Group: a census block group with a population that has both:
 - The same or lower percentage of families below poverty than the regional average of 4.8% per census block group.
 - The same or lower percentage of minority residents than the regional average of 2.5% per census block group.

The maps and analysis depict block groups that have a higher number of minority individuals and a higher number of households in poverty than the "regional threshold". These regional thresholds were determined by taking an average for each category per block group in the region.

- Low Income Regional Average: (8,750 persons/182,663 population) = 4.8%
- Minority Regional Average: (4,576 persons/182,663 population) = 2.5%



Within the Northern Tier RPO, the Benefits and Burdens analysis is being done to ensure that the transportation investment is being equally distributed across the region within EJ areas and non-EJ areas. The large majority of the 2019-2022 Northern Tier TIP projects are Bridge replacements and rehabilitations along with some highway resurfacing projects. These projects will not require significant right-of-way acquisitions, require the displacement of people, or cause excessive burdens for communities.

Table 1.0 shows that investments are evenly distributed across both EJ areas and non-EJ areas. Within the 5 county region the land area of EJ and Non-EJ areas are about equal, except for Bradford County where there are few EJ areas. Northern Tier will continue to meet the goals of the Environmental Justice process throughout the Transportation Improvement Program.

Table 1.0: Transportation Investment by Category by Proximity to Minority and Poverty Populations meeting or exceeding the Regional Threshold within the Northern Tier RPO Region (FY 2019-2022)

Population Area Category							
Program Category	Minority Population Exceeding Regional Threshold	Families Below Poverty Exceeding Regional Threshold	Both Minority & Families Below Poverty Exceedng Regional Threshold	Neither Minority Nor Families Below Poverty Exceeding Threshold	Northern Tier RPO Region Total		
Bridge	\$17,837,020	\$20,971,156	\$14,401,300	\$38,202,500	\$91,411,976		
Highway	\$17,967,500	\$75,568,750	\$45,555,080	\$13,911,000	\$153,002,330		
Safety	\$750,000	\$8,050,000	\$2,000,000	\$8,735,000	\$19,535,000		
Rail Grade Crossing	\$0	\$242,914	\$0	\$0	\$242,914		
Transportation Enhancement	\$630,000	\$190,195	\$0	\$0	\$820,195		
Total Projects	\$37,184,520	\$105,023,015	\$61,956,380	\$60,848,500	\$265,012,415		

Pennsylvania's Statewide Procedures for 2019-2022 Statewide Transportation Improvement Program and Transportation Improvement Program Revisions

Purpose

This Memorandum of Understanding (MOU) between the Pennsylvania Department of Transportation (PennDOT), Federal Highway Administration (FHWA), and Federal Transit Administration (FTA) establishes procedures to be used in the Northern Tier Regional Planning and Development Commission, (NTRPDCRPO) for processing revisions to the 2019-2022 Statewide Transportation Improvement Program (STIP). The STIP is the aggregation of the Metropolitan Planning Organization (MPO) and Rural Planning Organization (RPO) Transportation Improvement Programs (TIPs), including the Interstate Management (IM) Program and other statewide managed programs (Statewide Programs).

What is a Statewide Transportation Improvement Program (STIP) and a Transportation Improvement Program (TIP)?

The STIP is the official transportation improvement program document mandated by federal statute (23 CFR § 450.218) and recognized by FHWA and FTA. The STJP includes a list of projects lo be implemented over a four-year period as well as all supporting documentation by federal statute. The STIP includes regional TIPs developed by the (NTRPDCPO) and Statewide Programs developed by Penn DOT. Statewide Programs are coordinated initiatives, projects or funds that are managed by Penn DOT's Central Office on a statewide basis. Examples of Statewide Programs include but are not limited to the Secretary of Transportation's SPIKE, the Rapid Bridge Replacement (RBR) Project developed via a Public Private Partnership (P3), Highway Safety Improvement Program (HSIP) set-a-side, Highway-R ail Grade Crossing Safety (RRX), Surface Transpoltation Block Grant Program set-a-side (TAP) funds, Green-Light-Go (GLG), Automated Red Light Enforcement (ARLE), Multi-modal (MTF), Recreation al (Rec) Trails projects. The Interstate Management Program will remain its own individual program and includes prioritized statewide interstate projects. The Commonwealth's Twelve Year Program (TYP), required by state law, includes the STIP/TIPs in first four-year period.

How and When is a STIP/TIP Developed?

For more information on the development of the STI P/TI P, see *Pennsylvania's 2019 Transportation Program General and Procedural Guidance* dated July 31, 2017 (attached).

STIP/TIP Administration

FHWA and FTA will only authorize projects and approve grants for projects that are program med in the current approved STIP. If a Planning Partner, transit agency, or Penn DOT wishes to proceed with a federally funded project not program med on the STIP/TIP, a revision must be made.

The federal statewide and metropolitan planning regulations contained in 23 CFR § 450 govern the provisions for revisions of the STIP and individual MPO TIPs. The intent of this federal regulation is to acknowledge the relative significance, importance, and/or complexity of individual programming actions. If necessary, 23 CFR § 450.328 permits the use of alternative procedures by the cooperating parties to effectively manage actions encountered during a given TIP cycle. Cooperating parties include PennDOT, MPOs, RPOs, FHWA, FTA, and transit agencies. Any alternative procedures must be agreed upon, and documented in the TIP.

STIP/TIP revisions must be consistent with PennDOT's Transportation Investment Plan priorities, Pennsylvania's Long Range Transportation Plan (LRTP), and the Planning Partner's LRTP. In addition, STIP/TIP revisions must support Pennsylvania's Transportation Performance Measures and Targets as well as the PennDOT's Connects policy. Pennsylvania's Transportation Investment Plan is Penn DOT's ongoing assessments, target settings, and re-evaluations of data associated with the STIP/TIP investment decisions, ensuring that each dollar invested is being directed to meet strategic decisions, and that enhances the overall performance of the Commonwealth's transportation system. The Investment Plan establishes regional targets which were set with a continued focus on maintaining assets with the following priorities: Bridges on the National Highway System (NHS), Roadway conditions on the NHS, Bridges on the balance of the system, and Roadway conditions on the balance of the system.

STIP/TIP revisions must correspond to the adopted provisions of the Planning Partner's Public Participation Plans (PPP). A PPP is a documented broad-based public involvement process that describes how the Planning Partner will involve and engage the public in the transportation planning process to ensure that comments, concerns, or issues of the public and interested parties are identified and addressed in the development of transportation plans and programs. A reasonable opportunity for public review and comment shall be provided for significant revisions to the STIP/TIP.

If a revision adds a project, deletes a project, or impacts the schedule or scope of work of an air quality significant project in a nonattainment or maintenance area, a new air quality conformity determination will be required if deemed appropriate by the PennDOT Air Quality interagency Consultation Group (ICG). If a new conformity determination is deemed necessary, an amendment to the region's LRTP shall also be developed and approved by the MPO/RPO. The modified conformity determination would then be based on the amended LRTP conformity analysis and public involvement procedures consistent with the region's PPP shall be required.

A LRTP lapse occurs when a Planning Partner has not updated their LRTP in accordance with the cycles defined in the federal planning regulations [23 CFR § 450.324 (c)). If a Planning Partner's LRTP lapses because the LRTP has not been updated in accordance with the planning cycle defined in the federal planning regulations, then the provisions of this MOU will not be utilized for that Planning Partner. During a LRTP lapse, all STIP/TIP revisions within that MPO/RPO, where the LRTP lapse occurred, will be treated as an amendment and require federal approval. There will be no administrative modifications for that MPO/RPO until that Planning Partner's LRTP is in compliance with the federal planning regulation.

If a STIP/TIP revision occurs based on FHWA August Redistribution that adds, advances, or adjusts federal funding for a project, Planning Partners will be notified of the Administrative Modification by PennDOT.

Pennsylvania STIP/TIP Revisions

In accordance with the federal transportation planning regulations [23 CFR § 450], revisions to the STIP/TIP will be handled as an *Amendment* or an *Administrative Modification* based on agreed upon procedures detailed below.

An *Amendment* is a revision that adds a new project, deletes an existing project, or involves a major change to an existing project included in a STIP/TIP that:

- Affects air quality conformity regardless of the cost of the project or the funding source;
- Adds a new project, deletes a project that utilizes federal funds, or federalizes a project that previously was 100% state and/or locally funded. A new project is a project that is not programmed in the current STIP/TIP, and does not have previous obligations from a prior STIP/TIP. Federally-funded Statewide Program projects are excluded from this provision;

- Adds a new phase(s) to an existing project, deletes a project phase(s), increases or decreases a
 project phase(s) that utilizes federal funds where the revision exceeds the following
 thresholds:
 - o \$2 million for NTRPDCRPO. Any changes above this threshold would constitute an Amendment by the NTRPDCRPO procedures.
- Involves a change in the scope of work to a project(s) that would.
 - o Result in an air quality conformity reevaluation
 - o Result in a revised total project estimate that exceeds the thresholds established between PennDOT and the NTRPDCRPO (not to exceed any federally-funded threshold contained in this MOU)
 - O Results in a change in the scope of work on any federally-funded project that is significant enough to essentially constitute a new project
- During a Planning Partner LRTP lapse, all STIP/TIP revisions within that planning region
 will be treated as amendments and the below administrative modifications will not be utilized (or
 be in effect).

Approval by the MPO/RPO is required for *Amendments*. The NTRPDCRPO must then request Penn DOT Central Office approval using the e-STIP process. A Fiscal Constraint Chart (FCC) must be provided that depicts the transfer of funds from one source to another, demonstrating fiscal constraint. The FCC summarizes the before, requested adjustments, after changes, and detailed comments explaining the reason for the adjustment(s), and provides any PMC materials that may have been prepared, along with an updated TIP. Penn DOT's Central Office will review, approve, and forward to the appropriate federal agency for review and approval, with a courtesy copy to the other federal agency. An eSTIP submission shall include:

- Fiscal Constraint Chart with remarks
- Pdf copy of the TIP
- Supporting materials to explain the reasoning, cause, and/or justification for the amendment revision, as needed, such as PMC items.

The initial submission and approval process of the federally-funded Statewide Program or increases/decreases exceeding the thresholds above will be considered an amendment (subsequent placement of these individual projects or line items on respective planning partner TIPs will be considered an administrative modification). In the case of Statewide Programs, including the IM Program and other federally-funded statewide programs, approval by Penn DOT's Program Management Committee (PMC) and FHWA is required.

An Administrative Modification is a minor revision to a STIP/TIP that:

- Shifts federally-funded projects, a federally-funded project phase(s), or federal funds to existing federally-funded projects or a federally-funded project phase(s) in the approved STIP/TIP and must maintain year-to-year STIP/TIP fiscal constraint requirements;
- Adds a project from a funding initiative or line item that utilizes 100 percent state or non-federal funding; or regional TIP placement of the federally-funded Statewide Program;
- Adds a project for emergency repairs to roadways or bridges, except those involving substantial. functional, location, or capacity changes;
- Draws down or returns funding from an existing STIP/TIP reserve line item and does not exceed the threshold established in the MOU between Penn DOT and the NTRPDCRPO. A reserve line

- item holds funds that are not dedicated to a specific project(s) and may be used to cover cost increases or add an additional project phase(s) to an existing project;
- Adds federal or state capital funds from low-bid savings, de-obligations, release of
 encumbrances, or savings on programmed phases to another programmed project phase or line
 item but does not exceed the above thresholds.

Administrative Modifications do not affect air quality conformity nor involve a significant change in the scope of work to a project(s) that would trigger an air quality conformity re-evaluation; does not add a new federally-funded project or delete a federally-funded project; does not exceed the threshold established in the MOU between PennDOT and the NTRPDCRPO, or the threshold established by this MOU (as detailed in the Amendment Section); and does not result in a change in scope, on any federally-funded project that is significant enough to essentially constitute a new project. A change in scope is a substantial alteration to the original intent or function of a program med project.

Administrative Modifications do not require federal approval. PennDOT and the NTRPDCRPO will work cooperatively to address and respond to any FHWA and/or FTA comment(s). FHWA and FTA reserve the right to question any administrative action that is not consistent with federal regulations or with this MOU where federal funds are being utilized.

All revisions, amendments, and administrative modifications shall be identified, numbered, and grouped as one action on a FCC demonstrating both project and program fiscal constraint. The identified grouping of projects (the entire revision action) will require review and/or approval by the Cooperating Parties. In the case that a project phase is pushed out of the TIP period, the Planning Partner will demonstrate, through an FCC, fiscal balance of the subject project phase on the second period of the respective Planning Partner's LRTP.

Transit Statewide Managed Funds

Projects funded by FTA programs and delivered via Governor's apportionment are selected by Penn DOT pursuant to the Pennsylvania State Management Plan approved by the FTA. These projects should be programmed within the TIP of the urbanized area where the project is located.

Fiscal Constraint

Demonstration that STIP/TIP fiscal constraint is maintained takes place through a FCC. Real time versions of the STIP/TIP are available to FHWA and FTA through PennDOT's Multimodal Project Management System (MPMS).

All revisions must maintain year-to-year fiscal constraint (23 CFR § 450.326 (g), U) & (k)] for each of the four years of the STIP/TIP. All revisions shall account for year of expenditure, and maintain the estimated total cost of the project or project phase within the time-period [i.e., fiscal year(s)] contemplated for completion of the project, which may extend beyond the four years of the STIP/TIP. The arbitrary reduction of the overall cost of a project, or project phase(s), shall not be utilized for the advancement of another project.

STIP/TIP Financial Reporting

At the end of each quarter, PennDOT will provide NTRPDCRPO with a STIP/TIP Financial report of actual federal obligations and state encumbrances for highway/bridge and transit programs in their region. At the end of the federal fiscal year (FFY), the Penn DOT Progress Report can be used by the Planning Partners as the basis for compiling information to meet the federal annual listing of obligated project requirement (23 CFR § 450.334]. The STIP/TIP Financial Report provided to FHWA and FTA will also include the FHWA Planning Performance Measure—"percent of STIP/TIP projects advanced per year" on a Statewide and NTRPDCRPO basis. A summary report detailing this information will be provided no later than 30 days after the end of a FFY.

STIP/TIP Transportation Performance Management

In accordance with 23 CFR § 450.326 (c), PennDOT and Planning Partner will ensure STIP/TIP revisions promote progress toward achievement of performance targets.

MPO/RPO TIP Revision Procedures

As each Planning Partner's TIP is adopted, their respective MOU between Penn DOT and the NTRPDCRPO will be included with the TIP documentation. The MOU will clarify how the NTRPDCRPO will address all TIP revisions. In all cases, individual Planning Partner revision procedures will be developed under the guidance umbrella of this document. If a Planning Partner elects to set more stringent procedures, then FH WA and FTA will adhere to those more restrictive procedures.

This document will serve as the basis for PennDOT when addressing federally-funded Statewide Program TIP revisions.

This Memorandum of Understanding will begin October 1, 2018, and remain in effect until September 30, 2020, unless revised or terminated. Furthermore, it is agreed that this MOU will be reaffirmed every two years.

We, the undersigned hereby agree to the above procedures and principles.

Development Commission

Maison Man	2-23-18
Mr. Moises Marreró Acting Division Administrator Federal Highway Administrator	Date
Ms. Terry Garcia-Crews Regional Administrator Federal Transit Administration	2-72-18 Date
Mr. James D. Ritzman, P.E. Deputy Secretary for Planning Pennsylvania Department of Transportation	2/27/18 Date
Mr. Kevin D. Abrams, Executive Director Northern Tier Regional Planning and	4/20/19 Date